# Town of Kennebunkport

### **Annual Report 2016**



July 4, 2015, Goose Rocks Beach Parade

#### TOWN OF KENNEBUNKPORT, MAINE GENERAL INFORMATION

"Located sixteen miles east-southeast of Alfred, twenty-five miles from Portland. Formerly known as Arundel. Visited during the summer as early as 1602 by fishermen. First permanent settlement made by Richard Vines in 1629. Brought under the control of Massachusetts and incorporated in 1653. Placed under the jurisdiction of Saco for a short time in 1688. Re-incorporated under the name of Arundel in 1717. Name changed February 19, 1821."

1983-1984 Maine Register

Town Area Roads 2010 Federal Census	18.6 square miles 52 miles 3,474
2016 School Population as of October 1, 2016	369
High School students	114
Middle School students	92
Consolidated School students	150
Kennebunk Elementary School students	6
Sea Road students	6
Mildred L. Day students	1

2015 Tax Year Town Valuation (Fiscal Year 2	2016)	\$1,893,882,970.00
2015 Tax Year Tax Commitment (Fiscal Year	2016)	\$14,582,898.00
2016 Fiscal Year Tax Rate		\$7.70 per \$1,000 Valuation
School	54.95%	_
	<b>E</b> 0.40/	

School	54.95%
County	7.64%
Town	37.41%

2016 Tax Year Town Valuation (Fiscal Year 2017)	\$1,912,262,450
2016 Tax Year Tax Commitment (Fiscal Year 2017)	\$15,833,533
2017 Fiscal Year Tax Rate	\$8.28 per \$1,000 Valuation
School 57.17%	
County 7.35%	

35.48%

Town

Front cover photograph "July 4, 2015, Goose Rocks Beach Parade" by Steve Painter.

## **ANNUAL REPORT**

of the

### **TOWN OF**

## Kennebunkport

## For 2016



The Town with Three Names

CAPE PORPUS	1614-1719
ARUNDEL	1719-1821
KENNEBUNKPORT	1821-

THE 363RD ANNIVERSARY OF ITS EXISTENCE AS A CORPORATE BODY UNDER LEGISLATIVE CONTROL

### TABLE OF CONTENTS

General Information	Inside Front Cover
Dedication	iv

#### **Financial Information**

Town Warrant	1
Revenues	39
Budget Introduction	40
Operating Budget Analysis	
Capital Budget Analysis	
Auditor Report	51

#### ANNUAL REPORTS:

#### **Elected Officials**

Board of Selectmen Chair Stuart E. Barwise	. 72
State Senator Susan Deschambault	. 74
State Representative H. Stedman Seavey	. 75
United States Senator Susan M. Collins	. 76
United States Senator Angus S. King, Jr	. 77
United States Representative Chellie Pingree	. 79
Governor Paul R. LePage	. 80

### **Town Departments**

Town Manager	81
Assessing	
Code Enforcement	
Emergency Management Agency	
Fire Department	
Harbormaster, Cape Porpoise Pier	
Harbormaster, Kennebunk River	
Parks and Recreation	102
Planning and Development	
Police	
Public Health and Nursing Services	106
General Assistance	
Public Works	111
Registrar of Voters	
Town Clerk	
Recorded Deaths	
Wastewater	118

#### TABLE OF CONTENTS

#### **Boards/Committees**

Beach Advisory Committee	119
Budget Board	122
Cemetery Committee	122
Conservation Commission	124
Government Wharf Committee	126
Growth Planning Committee	127
Kennebunk River Committee	
Lighting Committee	131
Parsons Way Committee	132
Planning Board	133
Sewer Advisory Committee	
Shade Tree Committee	134
Shellfish Conservation Committee	136
Zoning Board of Appeals	136

#### **Other Organizations**

Arundel Cemetery	
K.K. & W. Water District	
Kennebunkport Conservation Trust	
Kennebunkport Emergency Medical Services, Inc	
Library–Cape Porpoise Community Library	
Library–Louis T. Graves Memorial Library	
Scholarships Available	151
Superintendent of Schools	
Tax Lists	

#### **Trash and Recycling Information**

187
188
188
189
190

#### **Town-General Information**

Town Officers	
Town Online Services	
Town Facebook URL and Holidays Observed	
Town Hours and Meetings Schedule	
Town Telephone Directories, Mailing Address	Back Cover

#### TOWN REPORT DEDICATION

#### In Appreciation of

Kenneth Nathaniel "Sonny" Hutchins



Kennebunkport native Kenneth Nathaniel "Sonny" Hutchins, is a remarkable, giving man who has made many contributions to the community. He is the longest serving member of the Kennebunkport Fire Department joining in October 1946, and the last to have fought the fire of 1947. He was also chief of the Wildwood Fire Company for 16 years, where you can still find him helping with the fundraising and collecting money for bean suppers. Between the 1960s to the 1990s, he worked as a ballot clerk and served on the Budget Board and Police Commission. He is also a Shriner and member of the Arundel Masonic Lodge #76.

Sonny has lived in Kennebunkport his entire life except for a stint in the Army from 1951-1953. In fact, he lives in the same house that he spent his childhood; went to grammar school when it was at the School Days Apartments; and graduated from Kennebunkport High School. He has three sons and one daughter, and numerous grandchildren.

Sonny followed in his father's footsteps working in the lobster retail business. When he was discharged from the Army, he purchased Port Lobster in March 1953. And, after 63 years, he sold his business but is still a familiar face, as he continues to work there driving trucks and doing deliveries. He knows the business inside out, and Port Lobster would be lost without him.

The photo above accurately depicts Sonny's pleasant and good-natured demeanor with his ready smile. His friends describe him as a positive and modest man with never a bad word to say about anyone, and who is always willing to lend a helping hand. He sets the bar for community service and is one of the many people who helps make Kennebunkport such a special place to live.

#### **TOWN OF KENNEBUNKPORT**

#### TOWN WARRANT ANNUAL TOWN MEETING June 13 and 17, 2017

State of Maine

County of York, SS

To: Tracey O'Roak, Constable of the Town of Kennebunkport, in the County of York, State of Maine.

#### **GREETINGS**:

You are hereby required in the name of the State of Maine to notify and warn the voters of the Town of Kennebunkport in said County of the Town Meeting described in this warrant.

To the voters of Kennebunkport: You are hereby notified that the Annual Town Meeting of this municipality will be held at the Village Fire Station, 32 North Street in said Town on Tuesday, the Thirteenth (13<sup>th</sup>) day of June A.D. 2017, at 8:00 o'clock in the forenoon for the purpose of acting on Articles numbered one (1) and one a (1a) as set out below. The polls for voting on Articles 1 and 1a shall be opened immediately after the election of the Moderator at 8:00 a.m. on June 13, 2017, and shall close at 8:00 p.m. While the polls are open, the Registrar of Voters will hold office hours to accept the registration of any person eligible to vote, to accept new enrollments, and to make any necessary corrections or changes to any names or addresses on the voting list. The continuation of said meeting will be held in the auditorium of the Consolidated School building in said Town on Saturday, the seventeenth (17<sup>th</sup>) day of June A.D. 2017, at 9:00 o'clock in the forenoon for the purpose of acting on Articles numbered 2 through 44 as set out below.

**ARTICLE 1**. To choose a Moderator to preside at said meeting.

**ARTICLE 1a**. To elect under the provisions of Title 30-A, M.R.S.A. Section 2528, the following Town Officers: one Selectmen, Assessors, and Overseers of the Poor, for a term of three years and one Director of R.S.U. #21, for a term of three years and to vote on the following referendum Questions 1 through 3:

#### QUESTION 1 AMENDMENT TO THE SHELLFISH CONSERVATION ORDINANCE

Shall an ordinance entitled "June, 2017 Amendment to the Shellfish Conservation Ordinance" be enacted?

#### KENNEBUNKPORT SHELLFISH CONSERVATION ORDINANCE

- 1. **Authority**: This Ordinance is enacted in accordance with 12 M.R.S.A. §6671.
- 2. **Purpose**: To establish a shellfish conservation program for the Town of Kennebunkport that will insure the protection and optimum utilization of shellfish resources within its limits. These goals will be achieved by means that may include:
  - a. Licensing
  - b. Limiting the number of shellfish harvesters
  - c. Restricting the time and area where digging is permitted
  - d. Limiting the minimum size of clams taken
  - e. Limiting the amount of clams taken daily by a harvester
- 3. **Shellfish Conservation Committee**: The Shellfish Conservation Program for the Town of Kennebunkport will be administered by the Shellfish Conservation Committee consisting of a minimum of five (5) members and a maximum of seven (7) members, including the Shellfish Warden who may be a non-resident, to be appointed by the Selectmen of the Town of Kennebunkport for terms of three (3) years. No more than three (3) members shall possess current commercial shellfish licenses. The Shellfish Conservation Warden may not posses a Commercial Shellfish License.

The Committee's responsibilities include:

- a. Establishing annually in conjunction with the Department of Marine Resources the number of shellfish digging licenses to be issued.
- b. Surveying each clam-producing area at least once each threeyears to establish size distribution and density, and annually estimating the status of the Town's shellfish conservation.
- c. Submitting to the Board of Selectmen proposals for the expenditures of funds for the purpose of shellfish conservation.

- d. Keeping this Ordinance under review and making recommendations for its amendments.
- e. Securing and maintaining records of shellfish harvest from the Town's managed shellfish areas and closed areas that are conditionally opened by the Department of Marine Resources.
- f. Recommending conservation closures and openings to the Board of Selectmen in conjunction with the Area Biologists of the Department of Marine Resources.
- g. Submitting an annual report to the municipality and the Department of Marine Resources covering the above topics and all other committee activities.
- h. Recommending daily harvest limits to the Board of Selectmen.

#### 4. **Definitions**

- a. <u>Resident</u>: The term "resident" refers to a person who has been domiciled in this municipality for at least three months next prior to the time his claim of such residence is made.
- b. <u>Nonresident</u>: The term "nonresident" means anyone not qualified as a resident under this Ordinance.
- c. <u>Shellfish, Clams and Intertidal Shellfish Resources</u>: When used in the context of this Ordinance, the words "shellfish," clams," and "intertidal shellfish resources" mean soft shell clams (Mya arenaria).
- d. <u>Municipality</u>: Refers to the Town of Kennebunkport, Maine.
- e. <u>Shellfish Conservation Warden:</u> When used in the context of this Ordinance, the words "Shellfish Warden" and "Clam Warden" mean Shellfish Conservation Warden.
- 5. **Licensing**: Municipal Shellfish Digging License is required. It is unlawful for any person to dig or take shellfish from the shores and flats of this municipality without having a current license issued by this municipality as provided by this Ordinance.
  - a. <u>Designation, Scope and Qualifications</u>:
    - i. <u>Resident Recreational Shellfish License</u>: The license is available to residents and real estate taxpayers of this municipality and entitles the holder to dig and take no

more than one peck of shellfish in any one day for the use of himself and his family.

- ii. <u>Nonresident Recreational Shellfish License</u>: The license is available to any person not a resident of this municipality and entitles the holder to dig and take not more than one peck of shellfish in any one day for the use of himself and his family.
- iii. <u>Resident Commercial Shellfish License</u>: The license is available to residents of this municipality and entitles the holder to dig and take no more than the amount of shellfish as recommended by the Shellfish Conservation Committee and approved by the Board of Selectmen in any one day, unassisted only. Commercial license holders must keep a daily log of clams harvested. This license shall be revoked if the license holder ceases to reside in the municipality.
- iv. <u>Non-resident Commercial Shellfish License</u>: The license is available to nonresidents of this municipality and entitles the holder to dig and take no more than the amount of shellfish as recommended by the Shellfish Conservation Committee and approved by the Board of Selectmen in any one day, unassisted only. Commercial license holders must keep a daily log of clams harvested.
- v. <u>Daily Recreational Shellfish License</u>: The license is available to residents and non-residents of this municipality and entitles the holder to dig and take no more than one peck of shellfish in any one day for the use of himself and his family. The license is good only for the date stated on the license.
- vi. <u>License must be signed</u>: The licensee must sign the license to make it valid.
- b. <u>Application Procedure</u>: Any person may apply to the Town Clerk for the licenses required by this Ordinance on forms provided by the municipality.
  - i. <u>Contents of Application</u>: The application must be in the form of an affidavit and must contain the applicant's name, current address, birth date, height, weight, signature and whatever information the municipality may require.

- ii. <u>Misrepresentation</u>: Any person who gives false information on a license application will cause said license to become invalid and void.
- c <u>Fees</u>: The fees for the licenses shall be set by the Municipal Officers upon the approval of the Commissioner of the Department of Marine Resources and must accompany in full the application for the respective license. The Town Clerk shall pay all fees received to the Town Treasurer. Fees received for shellfish licensing shall be used by the Town for shellfish management, conservation and enforcement.
  - d. <u>Limitation of Diggers</u>: Clam resources vary in density and size distribution from year to year and over the limited soft clamproducing area of the Town. It is essential that the Town carefully husband its shellfish resources. Following the annual review of the Town's clam resources, its size distribution, abundance, and the Warden's reports, as required by Section 3, the Shellfish Conservation Committee in consultation with the D.M.R. Area Biologist will determine whether limiting commercial or recreational shellfish licenses is an appropriate shellfish management option for the following year.
    - i. Prior to January 1, the Committee shall report its findings and document recommendations for the allocation of commercial and recreational licenses to be made available for the following license-year to the Commissioner of Marine Resources for concurrence.
    - ii. After receiving approval of proposed license allocations from the Commissioner of Marine Resources and prior to January 1, the Shellfish Conservation Committee shall notify the Town Clerk in writing of the number and allocation of shellfish licenses to be issued.
    - iii. Notice of the number of licenses to be issued and the procedure for application shall be published in a trade or industry publication, or in a newspaper or combination of newspapers with general circulation that the Municipal Officers consider effective in reaching persons affected, not less than ten (10) days prior to the period of issuance. This information shall also be posted in the municipal offices until the period concludes.
    - iv. The Town Clerk shall issue licenses to residents and nonresidents as allocated (paragraph 5.D.1) from January 1 and until March 31 after which license shall be

issued without regard to residency on a first come, first served basis or by lottery.

- e. <u>License Expiration Date</u>: Each license issued under authority of this Ordinance expires at midnight on the December 31st next following date of issuance. Each daily license issued under the authority of this Ordinance shall be valid only for the date stated on the license.
- f. <u>Reciprocal Harvesting Privileges</u>: Licenses from any other municipality cooperating with this municipality on a joint shellfish management program may harvest shellfish according to the terms of this license.
- g. <u>License Fee Waiver</u>: Recreational shellfish license fees will be waived for residents 65 years or older and 12 years or younger.
- h. A shellfish license is not available to anyone whose municipal or state shellfish license is under suspension or who has been convicted of violating Maine marine statutes or state wildlife statutes within a prior 24-month period or who has a valid commercial license in another Maine municipality.
  - i. <u>Suspension/Revocation</u>: A shellfish license issued under this Ordinance is subject to suspension as follows:
- i. In cases where a court enforcement proceeding is brought under this Ordinance or State law:
  - a. in the case of a first court judgment finding any violation, an automatic suspension of 60 days;
  - b. in the case of a second court judgment finding any violation against the same licensee, an automatic revocation of the existing license, and the person found in violation is prohibited from re-applying for a license under this Ordinance for one year.
- ii. In cases where the Shellfish Warden believes that a licensee has violated this Ordinance, he may give notice to the licensee of such belief. If, after providing the licensee with an opportunity to rebut any evidence he has, the Clam Warden concludes that a violation has occurred, he may issue a notice of suspension not to exceed 30 days.
  - a. A licensee who has received a notice of suspension may appeal to the Board of Selectmen by filing a written request with the Town Clerk within seven (7) days of the

day the Clam Warden's decision is rendered. Upon filing the request, the suspension is stayed pending the Board's decision.

- b. The Board of Selectmen shall hear the appeal as soon as practicable and shall provide the appellant with at least 7 days written notice of hearing. It shall hear all the evidence and decide whether to uphold or reverse the decision of the Clam Warden. The rules of evidence do not apply.
- 6. **Conservation Credits**: A licensed commercial shellfish harvester must obtain a total of ten (10) conservation credit points between January 1 and December 31 in order to remain eligible to obtain a license for the next licensing period.

Documented certification in any of the following activities results in granting of conversation credit as specified:

Participation in any one (1) of the following activities shall deem a harvester eligible to receive five conservation credit points per activity:

- a. Participation in a Kennebunkport Shellfish Conservation Committee sponsored shellfish re-seeding project.
- b. Participation in a Kennebunkport Shellfish Conservation Committee sponsored shellfish survey.

If the Kennebunkport Shellfish Conservation Committee does not sponsor both activity 6(a) and 6(b) above during a single calendar year then participation in the single activity sponsored shall be valued at ten (10) conservation credit points.

All records and conservation credit logs will be maintained by the shellfish warden and will be held in the shellfish warden's office.

Determination of conservation credit completion - By the first business day of January the shellfish warden shall compile documented conservation time of each individual harvester and forward a list of those harvesters determined to have satisfied the conservation credit requirement to the Town Clerk.

Harvesters included on the list submitted by the shellfish warden shall be eligible for a commercial license for the upcoming license year if a notice of intent has been filed by the deadline. Harvesters will be notified of their status in terms of conservation credit completeness by the shellfish warden by December 1 for credits earned. A final status will be mailed by December 10.

Approved absence from conservation credit requirement - Harvesters who have not completed a full ten (10) points of conservation credit in a given license year are only eligible for a license if their absence from participation in conservation credit activities is approved by the shellfish warden or marine resource committee.

Approved absences may include an extended and documented illness, or an extended illness of an immediate family member that is under the immediate care of the harvester.

Requests for a determination of approved absence must be made in writing to the shellfish warden and must be submitted no later than December 15. The request shall include evidence to support an approval of absence determination.

If the absence is approved, the harvester will be required to make up the remaining conservation credit points during the next license year.

If the absence is not approved, the harvester will not be eligible to obtain a license.

<u>Appeal procedure</u> - A harvester may appeal any determination of eligibility made by the shellfish warden. Request for appeals must be made in writing to the Shellfish Conservation Committee by December 31. Appeals will be decided by the Shellfish Conservation Committee during its January meeting. Decisions shall be provided to the town clerk in writing no later than five (5) days after the meeting.

7. **Opening and Closing of Flats:** The Municipal Officers, upon the approval of the Commissioner of Marine Resources, may open and close areas for shellfish harvest. Upon recommendations of the Shellfish Conservation Committee and concurrence of the Department of Marine Resources Area Biologist that the status of shellfish resource and other factors bearing on sound management indicate that an area should be opened or closed, the Municipal Officers may call a public hearing, and shall send a copy of the notice to the Department of Marine Resources. The decision of the Municipal Officers made after the hearing shall be based on findings of fact.

It shall be unlawful for any person to harvest, take or possess shellfish from any areas closed by the Town of Kennebunkport in accordance with DMR Regulation, Chapter 7. Harvesting shellfish in a closed area

is a violation of this municipality's ordinance and is punishable under MSRA Title 12 §6671.

Boundaries of conservation closures are explicitly defined in the conservation closure application submitted by the Town of Kennebunkport to DMR and are part of the resulting permit issued by DMR. These permits are posted at the town office and online: http://www.maine.gov/dmr/shellfish-sanitionmanagement/programs/municipal/ordinances/towninfo.html.

- 8. <u>Minimum Legal Size of Soft Shell Clams</u>: It is unlawful for any person to possess soft shell clams within the Town of Kennebunkport, County of York, that are less than two (2) inches in the longest diameter except as provided by Subsection B of this section.
  - a. <u>Definitions</u>:
    - i. <u>Lot</u>: The word "lot" as used in this Ordinance means the total number of soft shell clams in any bulk pile. Where soft shell clams are in a box, barrel, or other container, the contents of each box, barrel, or other container constitutes a separate lot.
    - ii. <u>Possess</u>: For the Purpose of this section, "possess" means dig, take, harvest, transport, or hold soft shell clam shellstock.
  - b. <u>Tolerance</u>: Any person may possess soft shell clams that are less than two (2) inches if they comprise less than 10% of any lot.

#### 9. Other Limitations:

- a. The placement of clams harvested under this section in a closed container is prohibited.
- b. The harvesting of clams is permitted only during daylight hours which shall be defined as between one hour prior to sunrise and one hour past sunset.
- 10. **Penalty:** A person who violates this Ordinance shall be punished as provided by 12 M.R.S.A. §6671 (10).
- 11. **Effective Date:** This Ordinance, which has been approved by the Commissioner of Marine Resources, shall become effective after its adoption by the municipality provided a certified copy of the Ordinance is filed with the Commissioner within twenty (20) days of its adoption.

- 12. **Period of Ordinance:** This Ordinance shall remain in effect until repealed by the Municipality or rescinded by the Commissioner of the Department of Marine Resources.
- 13. **Separability:** If any section, subsection, sentence or part of this Ordinance is for any reason held to be invalid or unconstitutional, such decisions shall not affect the validity of the remaining portions of this Ordinance.
- 14. **Repeal:** Any ordinance regulating the harvesting or conservation of shellfish in the Town and any provisions of any other Town ordinance that is inconsistent with this Ordinance is hereby repealed.

[Note of explanation: This amendment will remove the requirement that the Shellfish Warden be a resident of Kennebunkport as well as add more restrictive language regarding harvesting shellfish in a closed area.]

#### QUESTION 2 AMENDMENT TO THE ADMINISTRATIVE CODE

Shall an ordinance entitled "June, 2017 Amendment to the Kennebunkport Administrative Code" be enacted? (A true copy of which is on file in the Town Clerk's Office and is incorporated by reference.)

[Note of explanation: This amendment will remove the requirement that the Chairman of the Shellfish Conservation Committee serving as Shellfish Warden be a resident of Kennebunkport]

#### QUESTION 3 ENACTMENT OF A KEY LOCKBOX ORDINANCE

Shall an ordinance entitled "Key Lockbox Ordinance" be enacted?

#### TOWN OF KENNEBUNKPORT KEY LOCK BOX ORDINANCE

#### SECTION 1: TITLE.

This Ordinance shall be known as the Town of Kennebunkport Key Lock Box Ordinance (the "Ordinance").

#### **SECTION 2: AUTHORITY.**

This Ordinance is enacted in accordance with 30-A M.R.S.A 3001 *et. seq.*, as may be amended.

#### **SECTION 3: PURPOSE.**

The Town of Kennebunkport determines that the health, safety and welfare of residents and property owners of the Town are promoted by a requirement that certain properties shall have a key lock box installed on the exterior of the structure(s) or at the gated entrance to aid the Kennebunkport Fire Department (KPFD) and Kennebunkport Emergency Medical Services (KEMS) with gaining access to or within a structure when responding to calls for emergency service, and to aid access into or within a building that is secured or is unduly difficult to gain entry to due to being either unoccupied or the occupants being unable to respond.

#### **SECTION 4: DEFINITIONS.**

<u>Fire Chief</u>: the person duly appointed as the Fire Chief of the Town of Kennebunkport.

<u>Structure(s)</u>: a habitable space with floor to ceiling height of over 7'-0".

<u>Key Lock Box</u>: a secured box or vault of a size and style approved by the Fire Chief or his/her designee, which contains key(s) for the exclusive use of the KPFD and KEMS to access the property and premises in an emergency.

#### SECTION 5: INSTALLATION REQUIRED.

<u>New Structures</u>: The following structures built after October 1, 2017 shall be equipped with a key lock box at or near the main entrance or such other location as required by the Fire Chief or his/her designee:

- Commercial and industrial structure; and
- All structures, including residential structures, protected by an automatic fire alarm system or automatic suppression system; and
- All properties having a security gate at the vehicular entrance to the property.

<u>Existing Structures</u>: Additions or renovations greater than \$20,000 to any structure that has an automatic fire alarm system or an automatic suppression system existing as of October 1, 2017, shall be equipped with a key lock box at or near the main entrance or such other location as required by the Fire Chief or his/her designee.

#### SECTION 6: GENERAL REQUIREMENTS.

- A. The approved manufacturer of the lock box system used in the Town of Kennebunkport shall be by the Knox Company of Phoenix, AZ. Brand name "Knox Box".
- B. The Fire Chief or his/her designee shall approve the location and style of the key lock box at the time the building permit is issued. All properties subject to this Ordinance shall have the key lock box installed and operational prior to the issuance of an occupancy permit. Or soon as the property is monitored by a 3<sup>rd</sup> party company.
- C. The number of keys in the lock box cannot exceed the maximum number recommended by the Knox Company. Each key shall be labeled.
- D. All properties with an electronic security gate shall have the lock box installed outside of the gate with the gate access code and required keys inside.
- E. The Fire Chief or his/her designee shall approve any changes in the lock box installation.
- F. Purchase, installation and maintenance of any required lock box is the sole responsibility of the property owner and/or occupant.

#### SECTION 7: MAINTENANCE.

The owner or operator of the property shall immediately notify the Fire Chief or his/her designee when any locks are added, changed or rekeyed. Additional labeled keys, access cards or access codes shall be added to the lock box immediately, if old keys, access cards or access codes are no longer effective.

#### SECTION 8: VIOLATIONS.

Any entity violating any of the provisions of this Ordinance or failing or neglecting or refusing to obey any order or notice of the Fire Chief or his/her designee issues hereunder shall be subject to a penalty as provided herein.

#### SECTION 9: CIVIL PENATIES.

Any person who is found to be in violation of any provision of this Ordinance shall be subject to a civil penalty of not less than five hundred dollars (\$500.00) and not more than two thousand five hundred dollars (\$2,500.00), or as otherwise provided by 30-A M.R.S.A. §4452, as may be amended from time to time. Each violation of a separate provision of this Ordinance, and each day of violation, shall constitute separate offenses. In addition, if the Town is the prevailing party in an enforcement action, said person shall also be liable for all reasonable expenses incurred by the Town in the enforcement of this Ordinance, including, but not limited to, attorney's fees and costs. All civil penalties shall inure to the benefit of the Town of Kennebunkport.

#### SECTION 10: SEVERABILITY, AMENDMENTS AND ADOPTION.

<u>Severability</u>: The invalidity of any portion of this Ordinance shall not invalidate any other part thereof.

<u>Amendments</u>: This Ordinance may be amended from time to time in accordance with the provisions of 30-A M.R.S.A. §3002, as may be amended.

<u>Adoption</u>: This Ordinance was submitted to the voters of the Town of Kennebunkport and shall be effective upon its adoption by Town Meeting.

[Note of explanation: This ordinance will require that certain properties have a key lock box installed on the exterior of the structure or at the gated entrance to aid the Kennebunkport Fire Department and Kennebunkport Emergency Medical Services with gaining access when responding to call for emergency service.]

**Article 2:** To see if the Town will vote to authorize the Town Treasurer, with the advice and approval of the Municipal Officers on behalf of the Town to sell and dispose of Real Estate acquired by the Town for nonpayment of taxes thereon, and to execute quitclaim deeds on such terms as they deem advisable, and to authorize the Treasurer to discharge unmatured liens on payment of taxes, interest and costs.

#### Selectmen recommend adoption of this article– Voted 4-0.

**Article 3:** To see if the Town will vote to authorize the Town Treasurer, with the advice and approval of the Municipal Officers on behalf of the Town, to waive the foreclosure of any tax lien mortgage by recording a waiver of foreclosure in the York County Registry of Deeds for any real estate title to which they deem not in the best financial interest of the Town to hold, said authorization to waive not to prevent the Town Treasurer, with the advice and approval of the Municipal Officers, from later foreclosing on said tax lien pursuant to law, as they deem advisable.

#### Selectmen recommend adoption of this article- Voted 4-0.

**Article 4:** To see if the Town will vote to make all real and personal property taxes due and payable upon presentment of bills and to charge seven percent (7.00%) per annum on the first half if unpaid after September 11, 2017 (or 45 days after the date of commitment if commitment is after July 28, 2017) and on the second half if unpaid after March 12, 2018.

#### Selectmen recommend adoption of this article- Voted 4-0.

**Article 5:** To see if the Town will vote to set the interest rate to be paid by the town on abated taxes at five percent (5.00%) for the fiscal year 2018.

#### Selectmen recommend adoption of this article- Voted 4-0.

**Article 6:** To see if the Town will vote to authorize the Selectmen to accept easement deeds on behalf of the Town granting the Town the right to plant and maintain certain trees on private property located within the Town.

#### Selectmen recommend adoption of this article– Voted 4-0.

**Article 7:** To see if the Town will vote to authorize Binnacle Hill Development, LLC to open the road on New Biddeford Road to install a sewer line to connect to the Town's sewer system and to accept the proposed unconditional gift of the sewer extension providing that the developer complies with all the requirements of the Sewer Use Ordinance.

A condition of acceptance is the requirement that the applicant furnish the Town with an irrevocable letter of credit or cash or cash equivalent in a form acceptable to the Board of Selectmen to ensure proper completion of the project. The guarantee shall be in an amount equal to one hundred twenty-five percent (125%) of the estimated cost of the project and shall remain in effect until after the contractor's warranty period has expired or until any adjustments are made by the Sewer Superintendent.

#### Selectmen recommend adoption of this article– Voted 4-0.

**Article 8:** To see if the Town will vote to authorize the Tax Collector or Treasurer to accept prepayments of taxes not yet committed pursuant to 36 M.R.S.A. § 506.

#### Selectmen recommend adoption of this article- Voted 4-0.

**Article 9:** To see if the Town will vote to authorize the Selectmen to accept unconditional and conditional gifts of money or property on behalf of the Town, other than gifts of sewer extensions, subject to ratification by the Town at an annual or special town meeting held within one year of the Selectmen's acceptance, except that such ratification shall not be required for a donation of money to the Town to supplement a specific appropriation already made, to reduce the tax assessment, or to reduce the permanent debt.

#### Selectmen recommend adoption of this article- Voted 4-0.

**Article 10:** To see what sum the Town will vote to raise and appropriate for the Administration and Community Development account. *Amount requested: \$961,512* 

				2018	
	2016	2017	Budget	Board of	Increase
	Actual	Budget	Committee	Selectmen	(Decrease)
Administration					
Salaries & wages	442,218.45	453,307.00	466,523.00	466,523.00	13,216.00
Selectmen	13,119.06	13,513.00	13,918.00	13,918.00	405.00
Town meeting	2,523.50	3,862.00	3,466.00	3,466.00	(396.00)
Overtime	3,710.91	3,000.00	3,000.00	3,000.00	0.00
FICA	35,634.65	39,992.00	41,941.00	41,941.00	1,949.00
MSRS	39,237.48	43,045.00	44,758.00	44,758.00	1,713.00
ICMA	15,634.88	17,325.00	18,080.00	18,080.00	755.00
RHSP	4,368.23	3,884.00	4,511.00	4,511.00	627.00
Health	107,507.47	136,816.00	156,204.00	156,204.00	19,388.00
Dues & Fees	8,821.80	7,500.00	7,500.00	7,500.00	0.00
Travel & Meetings	7,490.69	7,500.00	7,500.00	7,500.00	0.00
Training & Ed	1,897.02	3,000.00	2,500.00	2,500.00	(500.00)
Contingency	5,272.33	3,500.00	4,000.00	4,000.00	500.00
Electricity	3,449.99	4,000.00	4,000.00	4,000.00	0.00
Telephone	4,537.95	4,560.00	4,560.00	4,560.00	0.00
Heating Fuel	3,813.28	4,226.00	5,600.00	5,600.00	1,374.00
Water	247.67	260.00	260.00	260.00	0.00
Internet	1,899.88	2,040.00	2,040.00	2,040.00	0.00
Printing	6,198.00	8,000.00	8,000.00	8,000.00	0.00
Advertising	1,477.32	2,500.00	2,000.00	2,000.00	(500.00)
Expert/professional	25,185.05	42,152.00	43,752.00	43,752.00	1,600.00
Audit	13,435.00	14,000.00	14,500.00	14,500.00	500.00
Data processing	14,356.13	13,500.00	14,600.00	14,600.00	1,100.00
Office supplies	9,775.11	11,000.00	11,000.00	11,000.00	0.00
Operating supplies	467.77	2,000.00	1,000.00	1,000.00	(1,000.00)
Postage	14,692.11	15,000.00	15,000.00	15,000.00	0.00
Photocopier	5,506.99	6,000.00	6,000.00	6,000.00	0.00
Town Clerk	5,150.76	4,950.00	5,000.00	5,000.00	50.00
Ballot machine	3,398.73	7,000.00	4,500.00	4,500.00	(2,500.00)
Buildings	15,560.10	18,050.00	18,000.00	18,000.00	(50.00)
Town meeting exp	831.51	5,000.00	2,000.00	2,000.00	(3,000.00)
Total Admin	817,419.82	900,482.00	935,713.00	935,713.00	35,231.00
<b>Community Develo</b>					
Salaries & wages	4,910.68	6,000.00	6,000.00	6,000.00	0.00
FICA	375.76	459.00	459.00	459.00	0.00
Travel & Meetings	49.00	100.00	100.00	100.00	0.00
Internet	4,039.76	7,740.00	7,740.00	7,740.00	0.00
Newsletter	3,102.04	3,500.00	3,500.00	3,500.00	0.00
Website	5,195.00	6,000.00	6,000.00	6,000.00	0.00
Operating supplies	505.92	2,000.00	2,000.00	2,000.00	0.00
Total Com Develop	18,178.16	25,799.00	25,799.00	25,799.00	0.00
Total Article #10	835,597.98	926,281.00	961,512.00	961,512.00	35,231.00

**Article 11:** To see what sum the Town will vote to raise and appropriate for the Administration and Planning capital expense and reserve account. *Amount requested: \$58,000* 

#### Selectmen recommend the amount requested - Voted 4-0. Budget Board recommends the amount requested - Voted 10-0.

			2018			
	2016	2017	Budget	Board of	Increase	
	Actual	Budget	Committee	Selectmen	(Decrease)	
Capital Outlay / Ad	ministration					
Equipment	9,727.10	0.00	0.00	0.00	0.00	
Historical Preservat	0.00	5,000.00	5,000.00	5,000.00	0.00	
Building Improve	39,858.68	0.00	12,000.00	12,000.00	12,000.00	
Special Projects	0.00	0.00	41,000.00	41,000.00	41,000.00	
Total Article #11	49,585.78	5,000.00	58,000.00	58,000.00	53,000.00	

**Article 12:** To see what sum the Town will vote to raise and appropriate for the Administrative Boards account.

#### Amount requested: \$6,850

				2018	
	2016	2017	Budget	Board of	Increase
	Actual	Budget	Committee	Selectmen	(Decrease)
Zoning Board of Ap	peals				
Training & Ed	0.00	0.00	200.00	200.00	200.00
Advertising	0.00	300.00	300.00	300.00	0.00
Total Zoning Board	0.00	300.00	500.00	500.00	200.00
Conservation Com	nission				
Office supplies	1,091.70	1,350.00	1,350.00	1,350.00	0.00
Miscellaneous	0.00	0.00	3,000.00	3,000.00	3,000.00
Total Conservation	1,091.70	1,350.00	4,350.00	4,350.00	3,000.00
Growth Planning Co	ommittee				
Expert/professional	1,000.00	3,000.00	2,000.00	2,000.00	(1,000.00)
Total Growth Plan	1,000.00	3,000.00	2,000.00	2,000.00	(1,000.00)
Total Article #12	2,091.70	4,650.00	6,850.00	6,850.00	2,200.00

**Article 13:** To see what sum the Town will vote to raise and appropriate for the Administrative Professional Services account.

#### Amount requested: \$327,600

			2018			
	2016	2017	Budget	Board of	Increase	
	Actual	Budget	Committee	Selectmen	(Decrease)	
Legal fees						
Ordinance Develop	0.00	10,000.00	10,000.00	10,000.00	0.00	
Ordinance Compl	10,399.41	10,000.00	10,000.00	10,000.00	0.00	
Enforce & Appeals	19,810.85	30,000.00	30,000.00	30,000.00	0.00	
Admin & General	13,882.54	8,000.00	8,000.00	8,000.00	0.00	
Personnel & Union	6,657.75	4,000.00	6,000.00	6,000.00	2,000.00	
Special Projects	1,416.41	5,000.00	3,000.00	3,000.00	(2,000.00)	
Goose Rocks Beach	30,832.81	0.00	100,000.00	100,000.00	100,000.00	
Total Legal	<i>82,999.77</i>	67,000.00	167,000.00	167,000.00	100,000.00	
Insurance						
Workers Comp	55,779.18	62,000.00	82,000.00	82,000.00	20,000.00	
Unemployment	5,693.90	7,000.00	7,000.00	7,000.00	0.00	
Bond	1,640.00	1,600.00	1,600.00	1,600.00	0.00	
Liability	39,988.50	40,000.00	42,000.00	42,000.00	2,000.00	
Fleet	20,150.95	22,000.00	23,000.00	23,000.00	1,000.00	
Public Officials	4,776.74	5,000.00	5,000.00	5,000.00	0.00	
Total Insurance	128,029.27	137,600.00	160,600.00	160,600.00	23,000.00	
Total Article #13	211,029.04	204,600.00	327,600.00	327,600.00	123,000.00	

**Article 14:** To see what sum the Town will vote to raise and appropriate for the Planning and Development account.

#### Amount requested: \$396,655

				2018	
	2016	2017	Budget	Board of	Increase
	Actual	Budget	Committee	Selectmen	(Decrease)
Planning & Develop	oment				
Salaries & wages	189,666.26	234,767.00	242,602.00	242,602.00	7,835.00
Overtime	2,696.64	2,500.00	2,500.00	2,500.00	0.00
FICA	15,481.62	20,456.00	21,274.00	21,274.00	818.00
MSRS	12,643.46	13,686.00	14,400.00	14,400.00	714.00
ICMA	3,909.39	7,334.00	7,568.00	7,568.00	234.00
RHSP	1,146.59	1,426.00	2,245.00	2,245.00	819.00
Health	34,693.69	42,178.00	45,085.00	45,085.00	2,907.00
Dues & Fees	4,042.00	4,222.00	4,386.00	4,386.00	164.00
Travel & Meetings	1,103.98	1,200.00	1,500.00	1,500.00	300.00
Training & Ed	1,231.00	2,000.00	2,300.00	2,300.00	300.00
Telephone	1,661.42	1,900.00	1,900.00	1,900.00	0.00
Advertising	1,879.36	1,200.00	1,200.00	1,200.00	0.00
Expert/professional	17,973.77	21,296.00	19,250.00	19,250.00	(2,046.00)
Data processing	7,600.00	10,760.00	10,760.00	10,760.00	0.00
GIS/Maps	9,690.00	12,600.00	13,400.00	13,400.00	800.00
Abstracts	913.50	1,000.00	1,000.00	1,000.00	0.00
Office supplies	1,774.34	2,000.00	2,000.00	2,000.00	0.00
Postage	700.00	700.00	700.00	700.00	0.00
Computers	0.00	1,500.00	1,200.00	1,200.00	(300.00)
Gas	500.97	715.00	585.00	585.00	(130.00)
Vehicles & Equip	435.43	800.00	800.00	800.00	0.00
Total Article #14	309,743.42	384,240.00	396,655.00	396,655.00	12,415.00

**Article 15:** To see what sum the Town will vote to raise and appropriate for the Police and Communications Department account.

#### Amount requested: \$2,019,231

				2018	
	2016	2017	Budget	Board of	Increase
	Actual	Budget	Committee	Selectmen	(Decrease)
Police dept					
Salaries & wages	793,826.93	824,613.00	852,314.00	852,314.00	27,701.00
Summer Salaries	24,482.51	32,320.00	27,320.00	27,320.00	(5,000.00)
Overtime	71,295.01	75,650.00	77,922.00	77,922.00	2,272.00
FICA	68,825.86	72,561.00	74,949.00	74,949.00	2,388.00
MSRS	106,980.35	115,875.00	132,047.00	132,047.00	16,172.00
ICMA	16,659.94	22,020.00	22,761.00	22,761.00	741.00
RHSP	2,850.07	4,033.00	5,223.00	5,223.00	1,190.00
Health	166,919.28	194,671.00	222,128.00	222,128.00	27,457.00
Dues & Fees	2,270.00	2,300.00	2,500.00	2,500.00	200.00
Travel & Meetings	830.56	1,300.00	1,300.00	1,300.00	0.00
Training & Ed	10,435.86	9,500.00	9,500.00	9,500.00	0.00
Vaccine	0.00	500.00	500.00	500.00	0.00
Uniforms	12,693.98	12,850.00	12,850.00	12,850.00	0.00
Physicals	76.00	200.00	200.00	200.00	0.00
Telephone	5,750.90	8,150.00	8,150.00	8,150.00	0.00
Printing	787.18	1,000.00	1,000.00	1,000.00	0.00
Advertising	250.00	300.00	300.00	300.00	0.00
Expert/professional	0.00	1,950.00	7,950.00	7,950.00	6,000.00
Office supplies	1,221.42	3,000.00	3,000.00	3,000.00	0.00
Operating supplies	3,336.14	5,450.00	5,450.00	5,450.00	0.00
Equipment	22,818.10	6,000.00	6,000.00	6,000.00	0.00
Postage	1,323.96	1,500.00	1,700.00	1,700.00	200.00
Photocopier	1,507.60	1,450.00	1,450.00	1,450.00	0.00
Ammunition targets	4,808.00	4,800.00	4,800.00	4,800.00	0.00
Computers	8,922.86	2,300.00	2,300.00	2,300.00	0.00
Gas	13,898.69	23,375.00	18,000.00	18,000.00	(5,375.00)
Vehicles & Equip	5,785.94	6,000.00	6,500.00	6,500.00	500.00
Total Police	1,348,557.14	1,433,668.00	1,508,114.00	1,508,114.00	74,446.00
Communications					
Salaries & wages	220,924.32	222,353.00	229,267.00	229,267.00	6,914.00
Overtime	37,466.27	35,640.00	36,710.00	36,710.00	1,070.00
FICA	19,073.15	20,920.00	21,636.00	21,636.00	716.00
MSRS	15,659.64	19,988.00	20,827.00	20,827.00	839.00
ICMA	3,624.46	7,063.00	7,281.00	7,281.00	218.00
RHSP	1,140.02	1,174.00	1,210.00	1,210.00	36.00
Health	44,960.96	55,191.00	61,851.00	61,851.00	6,660.00
Training & Ed	1,200.00	1,000.00	1,000.00	1,000.00	0.00
Uniforms	585.00	800.00	800.00	800.00	0.00
Electricity	6,267.31	8,500.00	8,500.00	8,500.00	0.00
Telephone	6,660.41	6,000.00	6,000.00	6,000.00	0.00
Heating Fuel	2,768.15	3,000.00	2,557.00	2,557.00	(443.00)
Water	346.35	500.00	500.00	500.00	0.00

Total Article #15	1,771,078.17	1,879,325.00	2,019,231.00	2,019,231.00	139,906.00
Total Com	422,521.03	445,657.00	511,117.00	511,117.00	65,460.00
Radio replacement	950.00	1,500.00	1,500.00	1,500.00	0.00
Radio Maintenance	1,619.00	2,500.00	2,500.00	2,500.00	0.00
Buildings	18,654.16	9,500.00	9,500.00	9,500.00	0.00
Computers	1,242.47	2,000.00	2,000.00	2,000.00	0.00
Operating supplies	1,455.26	1,500.00	1,750.00	1,750.00	250.00
Office supplies	925.82	1,000.00	1,000.00	1,000.00	0.00
Maint Contracts	34,555.90	40,228.00	88,328.00	88,328.00	48,100.00
Data processing	1,200.00	1,100.00	1,200.00	1,200.00	100.00
Expert/professional	0.00	2,600.00	2,600.00	2,600.00	0.00
Printing	42.50	100.00	100.00	100.00	0.00
Internet	1,199.88	1,500.00	2,500.00	2,500.00	1,000.00

**Article 16:** To see what sum the Town will vote to raise and appropriate for the Police and Communications Department capital expense account. *Amount requested: \$29,500* 

Selectmen recommend the amount requested - Voted 4-0. Budget Board recommends the amount requested - Voted 10-0.

			2018			
	2016	2017	Budget	Board of	Increase	
	Actual	Budget	Committee	Selectmen	(Decrease)	
Capital Outlay / Po	lice					
Vehicles/Reserve	29,250.59	54,500.00	29,500.00	29,500.00	(25,000.00)	
Total CO-Police	29,250.59	54,500.00	29,500.00	29,500.00	(25,000.00)	
Capital Outlay / Co	mmunications					
Building Improve	267,035.55	50,000.00	0.00	0.00	(50,000.00)	
Total CO-Com	267,035.55	50,000.00	0.00	0.00	(50,000.00)	
Total Article #16	296,286.14	104,500.00	29,500.00	29,500.00	(75,000.00)	

**Article 17:** To see what sum the Town will vote to raise and appropriate for the Fire Services account.

#### Amount requested: \$385,211

				2018	
	2016	2017	Budget	Board of	Increase
	Actual	Budget	Committee	Selectmen	(Decrease)
Fire dept					
Salaries & wages	68,128.71	80,644.00	81,000.00	81,000.00	356.00
Fire Warden	685.13	695.00	716.00	716.00	21.00
Call Firefighters	89,811.48	105,903.00	100,000.00	100,000.00	(5,903.00)
FICA	11,804.28	14,356.00	13,901.00	13,901.00	(455.00)
ICMA	6.17	0.00	2,965.00	2,965.00	2,965.00
RHSP	0.00	1,338.00	1,378.00	1,378.00	40.00
Health	19,087.11	21,847.00	24,513.00	24,513.00	2,666.00
Dues & Fees	498.00	1,165.00	1,165.00	1,165.00	0.00
Travel & Meetings	606.67	1,000.00	1,000.00	1,000.00	0.00
Training & Ed	3,900.81	8,000.00	8,000.00	8,000.00	0.00
Vaccine	0.00	500.00	500.00	500.00	0.00
Uniforms	144.00	750.00	750.00	750.00	0.00
Physicals	645.00	3,000.00	3,000.00	3,000.00	0.00
Recognition	4,040.70	4,500.00	4,500.00	4,500.00	0.00
Electricity	5,358.69	6,000.00	6,000.00	6,000.00	0.00
Telephone	2,215.57	2,500.00	2,500.00	2,500.00	0.00
Heating Fuel	16,075.80	15,100.00	18,879.00	18,879.00	3,779.00
Water	391.01	420.00	420.00	420.00	0.00
Internet	2,099.53	840.00	2,100.00	2,100.00	1,260.00
Advertising	0.00	50.00	50.00	50.00	0.00
Expert/professional	655.91	1,500.00	2,018.00	2,018.00	518.00
Supplemental ins	6,520.00	6,520.00	6,590.00	6,590.00	70.00
Office supplies	1,125.63	1,750.00	1,750.00	1,750.00	0.00
Equipment	4,597.11	5,000.00	5,000.00	5,000.00	0.00
Postage	195.92	250.00	250.00	250.00	0.00
Photocopier	345.22	500.00	500.00	500.00	0.00
Computers	1,697.69	2,500.00	2,500.00	2,500.00	0.00
Hose Replacement	4,055.00	4,200.00	4,200.00	4,200.00	0.00
Dry hydrants	1,828.36	2,500.00	2,500.00	2,500.00	0.00
Gas	1,310.04	2,475.00	1,800.00	1,800.00	(675.00)
Diesel	1,611.84	3,900.00	2,750.00	2,750.00	(1,150.00)
PPE	6,855.97	7,500.00	7,500.00	7,500.00	0.00
Buildings	5,562.21	8,870.00	8,870.00	8,870.00	0.00
Vehicles & Equip	21,587.88	21,728.00	22,900.00	22,900.00	1,172.00
Goose Rocks Fire	22,430.00	22,901.00	23,405.00	23,405.00	504.00
Cape Porpoise Fire	18,535.00	18,924.00	19,341.00	19,341.00	417.00
Total Article #17	324,412.44	379,626.00	385,211.00	385,211.00	5,585.00

**Article 18:** To see what sum the Town will vote to raise and appropriate for the Fire Services capital expense and reserve account. *Amount requested: \$209,500* 

#### Selectmen recommend the amount requested - Voted 4-0. Budget Board recommends the amount requested - Voted 10-0.

			2018		
	2016	2017	Budget	Board of	Increase
	Actual	Budget	Committee	Selectmen	(Decrease)
Capital Outlay / Fire	e Reserve				
Equipment	22,694.84	23,000.00	22,000.00	22,000.00	(1,000.00)
Vehicles/Reserve	0.00	30,000.00	30,000.00	30,000.00	0.00
Building	13,680.50	0.00	0.00	0.00	0.00
Improvements					
Radio Reserve	0.00	10,500.00	10,500.00	10,500.00	0.00
Apparatus Reserve	0.00	130,000.00	130,000.00	130,000.00	0.00
Firefighter PPE	16,779.53	17,000.00	17,000.00	17,000.00	0.00
Total Article #18	53,154.87	210,500.00	209,500.00	209,500.00	(1,000.00)

**Article 19:** To see what sum the Town will vote to raise and appropriate for the Kennebunkport Emergency Medical Services account. *Amount requested: \$125,000* 

			2018		
	2016	2017	Budget Board of Incre		
	Actual	Budget	Committee	Selectmen	(Decrease)
KEMS					
50-28 KEMS	108,000.00	125,000.00	125,000.00	125,000.00	0.00
Total Article #19	108,000.00	125,000.00	125,000.00	125,000.00	0.00

**Article 20:** To see what sum the Town will vote to raise and appropriate for the Public Safety Services account.

#### Amount requested: \$37,101

#### Selectmen recommend the amount requested - Voted 4-0. Budget Board recommends the amount requested - Voted 10-0.

				2018	
	2016	2017	Budget	Board of	Increase
	Actual	Budget	Committee	Selectmen	(Decrease)
<b>Emergency Manage</b>	ment				
Operating supplies	750.00	750.00	1,500.00	1,500.00	750.00
Total EMA	750.00	750.00	1,500.00	1,500.00	750.00
Animal Control Offic	cer				
Salaries & wages	7,126.40	7,284.00	7,503.00	7,503.00	219.00
FICA	544.96	557.00	574.00	574.00	17.00
Travel & Meetings	846.37	750.00	850.00	850.00	100.00
Operating supplies	124.96	1,300.00	1,300.00	1,300.00	0.00
AWS	4,853.16	4,760.00	4,760.00	4,760.00	0.00
Total ACO	<i>13,495.85</i>	14,651.00	14,987.00	14,987.00	336.00
Harbormaster					
Cape Harbormaster	2,793.97	2,856.00	2,942.00	2,942.00	86.00
FICA	211.34	232.00	239.00	239.00	7.00
ICMA	2.56	171.00	176.00	176.00	5.00
River Harbormaster	16,200.00	16,524.00	17,257.00	17,257.00	733.00
Total Harbormaster	19,207.87	<i>19,783.00</i>	20,614.00	20,614.00	831.00
Total Article #20	33,453.72	35,184.00	37,101.00	37,101.00	1,917.00

**Article 21:** To see what sum the Town will vote to raise and appropriate for the Piers, Rivers and Harbors reserve account.

#### Amount requested: \$150,000

				2018	
	2016	2017	Budget	Board of	Increase
	Actual	Budget	Committee	Selectmen	(Decrease)
Capital Outlay / Pie	ers				
Reserve	0.00	100,000.00	150,000.00	150,000.00	50,000.00
Total Article #21	0.00	100,000.00	150,000.00	150,000.00	50,000.00

**Article 22:** To see what sum the Town will vote to raise and appropriate for the Solid Waste account.

#### Amount requested: \$469,797

				2018	
	2016	2017	Budget	Board of	Increase
	Actual	Budget	Committee	Selectmen	(Decrease)
Solid Waste					
Salaries & wages	0.00	0.00	200.00	200.00	200.00
FICA	0.00	0.00	15.00	15.00	15.00
Electricity	245.30	225.00	250.00	250.00	25.00
Tipping fees	167,052.38	193,000.00	197,053.00	197,053.00	4,053.00
Tri Town recycling	4,000.00	4,000.00	0.00	0.00	(4,000.00)
Curbside collections	209,867.49	195,944.00	204,750.00	204,750.00	8,806.00
Operating supplies	0.00	600.00	0.00	0.00	(600.00)
Recycling program	57,386.86	55,266.00	58,029.00	58,029.00	2,763.00
Recycling container	1,643.40	1,650.00	650.00	650.00	(1,000.00)
Unacceptable waste	823.56	6,000.00	4,000.00	4,000.00	(2,000.00)
Monitoring	3,343.63	4,850.00	4,850.00	4,850.00	0.00
Total Article #22	444,362.62	461,535.00	469,797.00	469,797.00	8,262.00

# **Article 23:** To see what sum the Town will vote to raise and appropriate for the Health and Welfare Department account. *Amount requested: \$162,680*

#### 2018 2016 2017 Budget Board of Increase Actual Budget Committee Selectmen (Decrease) **Public Health** 125,022.43 133,629.00 113,568.00 113,568.00 (20,061.00)Salaries & wages Overtime 270.00 500.00 515.00 515.00 15.00 9,634.41 (1,548.00)FICA 10,444.00 8,896.00 8,896.00 11,047.73 (1,773.00)MSRS 12,725.00 10,952.00 10,952.00 ICMA 3,143.99 3,481.00 3,015.00 3,015.00 (466.00)Health 10,052.86 9,759.00 5,574.00 5,574.00 (4, 185.00)Travel & Meetings 4,621.00 6,800.00 6,000.00 6,000.00 (800.00)Training & Ed 219.87 300.00 600.00 600.00 300.00 Wellness 0.00 500.00 300.00 300.00 (200.00)Electricity 750.00 750.00 750.00 750.00 0.00 900.00 100.00 Telephone 785.15 800.00 900.00 Heating Fuel 0.00 1,100.00 1,100.00 1,100.00 0.00 Expert/professional 0.00 775.00 775.00 775.00 0.00 930.88 1,219.00 2,450.00 2,450.00 1,231.00 Office supplies 1,500.00 1,299.42 1,500.00 Operating supplies 1,500.00 0.00 Postage 75.00 75.00 75.00 75.00 0.00 425.00 Photocopier 367.47 425.00 25.00 400.00 Buildings 538.26 2,000.00 800.00 800.00 (1,200.00)Unacceptable waste 230.00 500.00 650.00 650.00 150.00 209.98 750.00 500.00 500.00 (250.00)Water Ouality 169,198.45 188,007.00 159,345.00 159,345.00 (28,662.00) Total Public Health Welfare Training & Ed 110.00 160.00 260.00 260.00 100.00 Office supplies 20.00 75.00 0.00 75.00 75.00 Welfare 19.99 3,000.00 3,000.00 3,000.00 0.00 Total Welfare 149.99 3,335.00 3,235.00 3,335.00 100.00 Total Article #23 169,348.44 191,242.00 162,680.00 162,680.00 (28,562.00)

**Article 24:** To see what sum the Town will vote to raise and appropriate for the Social Service Agency account.

#### Amount requested: \$22,400

			2018			
	2016	2017	Budget	Board of	Increase	
	Actual	Budget	Committee	Selectmen	(Decrease)	
Social Services						
YC Community	4,000.00	4,000.00	4,000.00	4,000.00	0.00	
Day One	750.00	750.00	750.00	750.00	0.00	
Caring Unlimited	1,500.00	1,500.00	1,500.00	1,500.00	0.00	
ME Behavioral	3,000.00	3,500.00	3,500.00	3,500.00	0.00	
Kids Free to Grow	500.00	750.00	750.00	750.00	0.00	
So ME Area	1,800.00	1,900.00	2,000.00	2,000.00	100.00	
Senior CTR Lower	2,000.00	2,500.00	0.00	0.00	(2,500.00)	
American Red Cross	500.00	500.00	500.00	500.00	0.00	
YC Shelters	4,400.00	4,400.00	4,400.00	4,400.00	0.00	
SARS	500.00	500.00	1,000.00	1,000.00	500.00	
Church Community	2,500.00	3,000.00	3,000.00	3,000.00	0.00	
YC Food Rescue	750.00	500.00	0.00	0.00	(500.00)	
MaineHealth Care	1,000.00	1,000.00	1,000.00	1,000.00	0.00	
Total Article #24	23,200.00	24,800.00	22,400.00	22,400.00	(2,400.00)	

#### Selectmen recommend the amount requested - Voted 4-0. Budget Board recommends the amount requested - Voted 10-0.

**Article 25:** To see what sum the Town will vote to raise and appropriate for the Shellfish Conservation account.

#### Amount requested: \$3,945

			2018			
	2016	2017	Budget	Board of	Increase	
	Actual	Budget	Committee	Selectmen	(Decrease)	
Shellfish Conservat	tion					
Salaries & wages	2,102.62	2,205.00	2,271.00	2,271.00	66.00	
FICA	160.85	169.00	174.00	174.00	5.00	
Travel & Meetings	400.00	500.00	500.00	500.00	0.00	
Office supplies	70.43	1,000.00	1,000.00	1,000.00	0.00	
Total Article #25	2,733.90	3,874.00	3,945.00	3,945.00	71.00	

**Article 26:** To see what sum the Town will vote to raise and appropriate for the Public Restrooms account.

#### Amount requested: \$32,500

			2018		
	2016	2017	Budget	Board of	Increase
	Actual	Budget	Committee	Selectmen	(Decrease)
Public Restrooms					
Dock Square	24,670.16	30,000.00	30,000.00	30,000.00	0.00
Public Facility	2,840.00	2,500.00	2,500.00	2,500.00	0.00
Total Article #26	27,510.16	32,500.00	32,500.00	32,500.00	0.00

**Article 27:** To see what sum the Town will vote to raise and appropriate for the Public Works and Mechanic Department account. *Amount requested: \$938,605* 

#### 2018 2017 Increase 2016 Budget Board of Committee (Decrease) Actual Budget Selectmen **Highway dept** 355,004.00 355,004.00 10,842.00 Salaries & wages 328,043.34 344,162.00 19,212.72 30,000.00 30,000.00 30,000.00 Overtime 0.00 Part-time 3,720.00 8,400.00 8,400.00 8,400.00 0.00 1,063.00 FICA 26,303.63 31,519.00 32,582.00 32,582.00 MSRS 23,148.11 28,141.00 28,945.00 28,945.00 804.00 ICMA 7,743.04 10,601.00 11,040.00 11,040.00 439.00 RHSP 0.00 1,468.00 2,464.00 2,464.00 996.00 113,151.61 146,563.00 19,297.00 Health 127,266.00 146,563.00 Uniforms 3,763.78 4,110.00 4,110.00 4,110.00 0.00 Telephone 1,036.41 2,350.00 2,350.00 2,350.00 0.00 Internet 0.00 840.00 840.00 840.00 0.00 Expert/professional 30,380.38 7,725.00 7,725.00 7,725.00 0.00 Rentals 9,317.41 7,600.00 7,600.00 7,600.00 0.00 Street marking 7,004.50 7,500.00 7,500.00 0.00 7,500.00 Office supplies 542.39 400.00 400.00 400.00 0.00 2,700.00 Operating supplies 6,653.22 3,300.00 6,000.00 6,000.00 Equipment 1,215.65 3,000.00 (3,000.00)6,000.00 3,000.00 Photocopier 331.27 325.00 325.00 325.00 0.00 Culverts 1,209.10 4,000.00 4,000.00 4,000.00 0.00 Gravel 4,585.00 4,000.00 4,000.00 4,000.00 0.00 Salt 69,545.92 64,000.00 66,000.00 66,000.00 2,000.00 5,053.80 12,000.00 8,000.00 8,000.00 (4,000.00)Sand Liquid road 18,189.00 17,000.00 15,000.00 15,000.00 (2,000.00)Patch 4,399.68 4,000.00 4,800.00 4,800.00 800.00 Signs 2,544.57 6,000.00 6,000.00 6,000.00 0.00 Gas 6,586.25 7,500.00 7,200.00 7,200.00 (300.00)26,125.00 Diesel 12,961.44 25,000.00 26,125.00 1,125.00 Safety Equipment 233.00 1,000.00 1,000.00 1,000.00 0.00 Parks/Open Space 0.00 5,000.00 5,000.00 5,000.00 0.00 2,821.73 3,500.00 0.00 Buildings 3,500.00 3,500.00 5,000.00 Vehicles & Equip 47,350.99 30,000.00 35,000.00 35,000.00 Total Highway 757,047.94 804,707.00 840,473.00 840,473.00 35,766.00 Mechanic 54,592.80 57,845.00 4,820.00 Salaries & wages 62,665.00 62,665.00 2,000.00 2,000.00 2,000.00 0.00 Overtime 0.00 FICA 4,552.75 4,676.00 5,046.00 5,046.00 370.00 MSRS 4,885.04 5,685.00 6,208.00 523.00 6,208.00 ICMA 1,097.76 1,277.00 1,293.00 1,293.00 16.00 Health 5,122.01 8,075.00 5,975.00 5,975.00 (2,100.00)Uniforms 1,170.87 1,480.00 1,480.00 1,480.00 0.00 Electricity 4,370.27 4,000.00 4,400.00 4,400.00 400.00

Total Article #27	866,374.46	898,295.00	938,605.00	938,605.00	40,310.00
Total Mechanic	109,326.52	93,588.00	98,132.00	98,132.00	4,544.00
Tools	4,753.33	3,000.00	3,000.00	3,000.00	0.00
Equipment	13,989.95	3,100.00	3,100.00	3,100.00	0.00
Expert/professional	12,675.00	150.00	150.00	150.00	0.00
Heating Fuel	2,116.74	2,300.00	2,815.00	2,815.00	515.00

**Article 28:** To see what sum the Town will vote to raise and appropriate for the Public Works Department capital expense and reserve account. *Amount requested: \$140,000* 

#### Selectmen recommend the amount requested - Voted 4-0. Budget Board recommends the amount requested - Voted 10-0.

			2018		
	2016	2017	Budget	Board of	Increase
	Actual	Budget	Committee	Selectmen	(Decrease)
Capital Outlay / High	Capital Outlay / Highway				
Equipment	0.00	9,000.00	140,000.00	140,000.00	131,000.00
Vehicles/Reserve	164,993.81	125,000.00	0.00	0.00	(125,000.00)
Total Article #28	164,993.81	134,000.00	140,000.00	140,000.00	6,000.00

**Article 29:** To see what sum the Town will vote to raise and appropriate for the Road Improvement, Sidewalk and Special Projects capital expense and reserve account. *Amount requested: \$591,350* 

				2018	
	2016	2017	Budget	Board of	Increase
	Actual	Budget	Committee	Selectmen	(Decrease)
Capital Outlay / Ro	ad				
improvement					
Road Improve	521,464.60	557,600.00	505,300.00	505,300.00	(52,300.00)
Total CO - Roads	521,464.60	557,600.00	505,300.00	505,300.00	(52,300.00)
Capital Outlay / Sid	lewalk construct	tion			
Miscellaneous	13,582.72	160,000.00	86,050.00	86,050.00	(73,950.00)
Total CO- Sidewalks	13,582.72	160,000.00	86,050.00	86,050.00	(73,950.00)
Total Article #29	535,047.32	717,600.00	591,350.00	591,350.00	(126,250.00)

**Article 30:** To see what sum the Town will vote to raise and appropriate for the Utilities account.

# Amount requested: \$174,470

## Selectmen recommend the amount requested - Voted 4-0. Budget Board recommends the amount requested - Voted 10-0.

			2018		
	2016	2017	Budget	Board of	Increase
	Actual	Budget	Committee	Selectmen	(Decrease)
Utilities					
Fire hydrants	118,657.46	123,480.00	121,800.00	121,800.00	(1,680.00)
Street lights	52,057.30	52,670.00	52,670.00	52,670.00	0.00
Total Article #30	170,714.76	176,150.00	174,470.00	174,470.00	(1,680.00)

**Article 31:** To see what sum the Town will vote to raise and appropriate for the Public Works Committees account.

#### Amount requested: \$53,025

			2018		
	2016	2017	Budget	Board of	Increase
	Actual	Budget	Committee	Selectmen	(Decrease)
hade Tree					
Shade Tree Warden	1,479.99	515.00	530.00	530.00	15.00
FICA	76.51	39.00	41.00	41.00	2.00
Planting	3,345.00	2,000.00	3,000.00	3,000.00	1,000.00
Tree treatment	13,537.35	15,000.00	17,000.00	17,000.00	2,000.00
Cutting & pruning	11,974.00	10,000.00	12,000.00	12,000.00	2,000.00
Fertilizing	0.00	4,000.00	4,000.00	4,000.00	0.00
Miscellaneous	3,259.55	2,000.00	2,000.00	2,000.00	0.00
Total Shade Tree	33,672.40	33,554.00	38,571.00	38,571.00	5,017.00
Cemetery					
Salaries & wages	2,673.99	4,918.00	5,066.00	5,066.00	148.00
FICA	204.56	376.00	388.00	388.00	12.00
Cutting & pruning	2,500.00	2,500.00	2,500.00	2,500.00	0.00
Miscellaneous	2,400.00	2,400.00	2,400.00	2,400.00	0.00
Arundel Cemetery	4,100.00	4,100.00	4,100.00	4,100.00	0.00
Total Cemetery	11,878.55	14,294.00	14,454.00	14,454.00	160.00
Total Article #31	45,550.95	47,848.00	53,025.00	53,025.00	5,177.00

**Article 32:** To see what sum the Town will vote to raise and appropriate for the Recreation Department account.

# Amount requested: \$375,725

#### Selectmen recommend the amount requested - Voted 4-0. Budget Board recommends the amount requested - Voted 10-0.

				2018	
	2016	2017	Budget	Board of	Increase
	Actual	Budget	Committee	Selectmen	(Decrease)
Recreation					
Salaries & wages	149,811.32	152,904.00	157,491.00	157,491.00	4,587.00
Summer Salaries	38,508.85	37,880.00	40,940.00	40,940.00	3,060.00
After school salaries	5,904.58	8,663.00	9,625.00	9,625.00	962.00
Program Events	3,700.36	3,000.00	4,000.00	4,000.00	1,000.00
FICA	14,406.05	15,774.00	16,518.00	16,518.00	744.00
MSRS	13,333.06	14,526.00	15,119.00	15,119.00	593.00
ICMA	2,943.41	3,749.00	3,862.00	3,862.00	113.00
RHSP	2,936.51	3,024.00	3,115.00	3,115.00	91.00
Health	45,592.11	52,428.00	59,076.00	59,076.00	6,648.00
Dues & Fees	90.00	120.00	100.00	100.00	(20.00)
Travel & Meetings	961.08	750.00	650.00	650.00	(100.00)
Training & Ed	1,085.03	1,000.00	1,000.00	1,000.00	0.00
Uniforms	0.00	100.00	100.00	100.00	0.00
Electricity	1,064.21	1,000.00	1,000.00	1,000.00	0.00
Telephone	747.31	720.00	720.00	720.00	0.00
Heating Fuel	507.66	600.00	716.00	716.00	116.00
Water	0.00	160.00	480.00	480.00	320.00
Expert/professional	0.00	525.00	3,525.00	3,525.00	3,000.00
Office supplies	153.52	500.00	1,350.00	1,350.00	850.00
Operating supplies	3,542.90	5,000.00	2,000.00	2,000.00	(3,000.00)
Postage	0.00	75.00	75.00	75.00	0.00
Gas	942.85	1,400.00	900.00	900.00	(500.00)
Diesel	395.81	600.00	688.00	688.00	88.00
Vehicles & Equip	1,451.15	1,000.00	1,000.00	1,000.00	0.00
Program events	51,794.20	52,085.00	51,675.00	51,675.00	(410.00)
Total Article #33	339,871.97	357,583.00	375,725.00	375,725.00	18,142.00

**Article 33:** To see what sum the Town will vote to raise and appropriate for the Recreation Department capital expense and reserve account. *Amount requested: \$250,000* 

			2018		
	2016	2017	Budget	Board of	Increase
	Actual	Budget	Committee	Selectmen	(Decrease)
Capital Outlay / Recreation					
P & R Improve	1,074.32	30,000.00	250,000.00	250,000.00	220,000.00
Total Article #33	1,074.32	30,000.00	250,000.00	250,000.00	220,000.00

**Article 34:** To see what sum the Town will vote to raise and appropriate for the Louis T. Graves Memorial Public Library and Cape Porpoise Library accounts. *Amount requested: \$138,675* 

#### Selectmen recommend the amount requested - Voted 4-0. Budget Board recommends the amount requested - Voted 10-0.

			2018		
	2016	2017	Budget	Board of	Increase
	Actual	Budget	Committee	Selectmen	(Decrease)
Graves Library					
Library	120,000.00	120,000.00	126,000.00	126,000.00	6,000.00
Total Graves	120,000.00	120,000.00	126,000.00	126,000.00	6,000.00
Cape Porpoise Libra	Cape Porpoise Library				
Library	12,675.00	12,675.00	12,675.00	12,675.00	0.00
Total Cape Porpoise	12,675.00	12,675.00	12,675.00	12,675.00	0.00
Total Article #34	132,675.00	132,675.00	138,675.00	138,675.00	6,000.00

**Article 35:** To see what sum the Town will vote to raise and appropriate for the Parson's Way account.

## Amount requested: \$3,700

#### Selectmen recommend the amount requested - Voted 4-0. Budget Board recommends the amount requested - Voted 10-0.

			2018		
	2016	2017	Budget	Board of	Increase
	Actual	Budget	Committee	Selectmen	(Decrease)
Parsons Way					
Cutting & pruning	2,890.00	3,500.00	3,700.00	3,700.00	200.00
Total Article #35	2,890.00	3,500.00	3,700.00	3,700.00	200.00

**Article 36:** To see what sum the Town will vote to raise and appropriate for the Contingency expense and reserve account for unanticipated expenses of the Town's operation.

#### Amount requested: \$95,000

			2018		
	2016	2017	Budget	Board of	Increase
	Actual	Budget	Committee	Selectmen	(Decrease)
Contingency					
Salaries & wages	0.00	10,000.00	10,000.00	10,000.00	0.00
Accrued liabilities	15,997.42	20,000.00	20,000.00	20,000.00	0.00
Fuel	0.00	5,000.00	5,000.00	5,000.00	0.00
Miscellaneous	22,878.25	30,000.00	60,000.00	60,000.00	30,000.00
Total Article #36	38,875.67	65,000.00	95,000.00	95,000.00	30,000.00

**Article 37:** To see what sum the Town will vote to raise and appropriate for the Miscellaneous Agencies account. *Amount requested: \$7,747* 

#### Selectmen recommend the amount requested - Voted 4-0. Budget Board recommends the amount requested - Voted 10-0.

			2018		
	2016	2017	Budget	Board of	Increase
	Actual	Budget	Committee	Selectmen	(Decrease)
Miscellaneous Agencies					
Memorial Day	1,600.00	1,600.00	0.00	0.00	(1,600.00)
DS monument	1,931.00	2,300.00	1,747.00	1,747.00	(553.00)
4th of July	3,750.00	3,750.00	3,750.00	3,750.00	0.00
Senior Center	0.00	0.00	2,250.00	2,250.00	2,250.00
Total Article #37	7,281.00	7,650.00	7,747.00	7,747.00	97.00

**Article 38:** To see what sum the Town will vote to raise and appropriate for the payment of Bonds, Notes and Interest. *Amount requested: \$253,842* 

				2018	
	2016	2017	Budget	Board of	Increase
	Actual	Budget	Committee	Selectmen	(Decrease)
Debt Service					
Sewer Bond 2003	30,362.08	30,866.00	31,393.00	31,393.00	527.00
Int Sewer Bd 2003	5,463.00	4,933.00	4,394.00	4,394.00	(539.00)
GOB Roads 2009	159,999.96	160,000.00	160,000.00	160,000.00	0.00
Int GOB Rds 2009	17,244.26	10,459.00	3,675.00	3,675.00	(6,784.00)
Police Bldg 2017	0.00	40,000.00	36,067.00	36,067.00	(3,933.00)
P&R Bldg 2018	0.00	0.00	7,500.00	7,500.00	7,500.00
Int PD Bldg 2017	0.00	9,560.00	9,125.00	9,125.00	(435.00)
Int P&R Bldg 2018	0.00	0.00	1,688.00	1,688.00	1,688.00
Total Article #38	213,069.30	255,818.00	253,842.00	253,842.00	(1,976.00)

**Article 39:** To see what sum the Town will vote to raise and appropriate for the Goose Rocks Beach Advisory Reserve account and to authorize the Selectmen to disburse such funds as they deem necessary on behalf of the Town.

# Amount requested: \$40,000

			2018		
	2016	2017	Budget	Board of	Increase
	Actual	Budget	Committee	Selectmen	(Decrease)
GRB Advisory Reser	ve				
Salaries & wages	22,431.29	26,370.00	30,000.00	30,000.00	3,630.00
Overtime	126.00	0.00	0.00	0.00	0.00
FICA	1,795.56	2,017.00	2,295.00	2,295.00	278.00
Protection - police	819.00	0.00	0.00	0.00	0.00
GRB Advisory Exp	14,571.25	1,613.00	7,705.00	7,705.00	6,092.00
Total Article #39	39,743.10	30,000.00	40,000.00	40,000.00	10,000.00

**Article 40:** Do you favor authorizing the Board of Selectmen to issue general obligation bonds or notes in the name of the Town of Kennebunkport in a principal amount not to exceed \$450,000 for a term not to exceed 10 years, which bonds or notes may be made callable, and to use the proceeds of said bonds or notes to pay for costs of constructing and equipping a new Parks and Recreation building?

## TOWN OF KENNEBUNKPORT FINANCIAL STATEMENT

## 1. Total Town Indebtedness

Bonds Outstanding and Unpaid		\$ 944,343.00
Bonds Authorized but Unissued		\$ 2,000,000.00
Bonds to be Issued if this Article is		\$ 450,000.00
Approved		
	Total:	\$ 3,394,343.00

# 2. Estimated Costs of Proposed Bonds

At an estimated interest rate of three percent (3%), for a 10-year term, the estimated costs of this bond issue will be:

Principal	\$450,000.00
Interest	\$ 62,436.60
Total Principal & Interest to be Paid at	\$ 512,436.60
Maturity	

## 3. Validity

The validity of the bonds and of the voters' ratification of the bonds may not be affected by any errors in the above Estimated Costs of Proposed Bonds. If the actual amount of the total debt service for the bond issue varies from the estimate, the ratification by the electors is nevertheless conclusive and the validity of the bond issue is not affected by reason of the variance.

> Jennifer L. Lord, Treasurer Town of Kennebunkport

**Article 41:** To see if the Town will vote to appropriate the sum of \$2,396,728 from estimated non-property tax revenues to reduce the property tax commitment, together with all categories of funds, which may be available from the federal government, and to also use \$250,000 from undesignated fund balance and \$150,000 from the capital reserve fund balance to reduce the property tax commitment.

## Selectmen recommend the amount requested - Voted 4-0. Budget Board recommends the amount requested - Voted 10-0.

**Article 42:** Shall the Town vote to authorize the Selectmen to apply for, accept and expend from the following categories of funds as provided by the State of Maine: Municipal Revenue Sharing, Educational Certification Block Grant, Educational Tax Relief Grant, Public Library State Aid, Urban Rural Road Initiative Program, Civil Emergency Funds, Snowmobile Registration Funds, Tree Growth Reimbursement, General Assistance Reimbursement, Veterans Exemption Reimbursement, Department of Economic & Community Development Grant Program, Maine Emergency Management Agency, Homestead Exemption Reimbursement, and all other state and federal grants and funds including, when necessary, the authority to sign grant contracts, documents or other paperwork?

## Selectmen recommend the amount requested - Voted 4-0. Budget Board recommends the amount requested - Voted 10-0.

**Article 43:** To see if the Town will vote to authorize the Selectmen to carry forward unencumbered surplus fund balances on June 30, 2017, for the purposes originally appropriated and to the extent they deem advisable, such determination to be made at a properly noticed meeting of the Board of Selectmen.

## Selectmen recommend the amount requested - Voted 4-0. Budget Board recommends the amount requested - Voted 10-0.

**Article 44:** To see if the Town will vote to authorize the transfer of a 1991 E-One Federal Pumper Truck, VIN # 46J7BAA80M1003536, commonly known as Kennebunkport Engine #33, from the Town of Kennebunkport Fire Department to the Goose Rocks Fire Company with the condition that if the Goose Rocks Fire Company sells said "Engine 33", all proceeds of the sale will be used toward the purchase of fire apparatus to be owned by the Town.

## Selectmen recommend adoption of this article - Voted 5-0.

**HEREOF FAIL NOT TO MAKE DUE SERVICE** of this Warrant and a return of your doing thereon, at a time and place of said meeting.

**GIVEN UNDER OUR HANDS** this 27<sup>th</sup> day of April, 2017, Kennebunkport, Maine.

Edward W. Hutchins, II

Stuart E. Barwise

Allen A. Daggett

Sheila W. Matthews-Bull

Patrick A. Briggs

A majority of the Selectmen of the Town of Kennebunkport, Maine

A true copy of the warrant attest:

Tracey O'Roak, Town Clerk

		Revenues			
				2018	
	2016	2017	Budget	Board of	Increase
	Actual	Budget	Committee	Selectmen	(Decrease)
Excise taxes	/ letual	Dudget	commetee	Sciectifich	
Auto excise	933,453.46	850,000.00	900,000.00	900,000.00	50,000.00
Boat excise	14,642.50	14,100.00	14,100.00	14,100.00	0.00
Intergovernmental		,	,		
State revenue sharing	63,532.96	52,300.00	55,000.00	55,000.00	2,700.00
Homestead exemption	30,000.00	47,258.00	75,000.00	75,000.00	27,742.00
Local road assistance	42,392.00	41,000.00	42,000.00	42,000.00	1,000.00
Tree growth	6,746.58	6,000.00	5,500.00	5,500.00	(500.00)
Veterans' exemption	2,235.00	2,000.00	2,200.00	2,200.00	200.00
General Assistance	0.00	1,500.00	1,500.00	1,500.00	0.00
BETE reimbursement	635.00	1,052.00	1,052.00	1,052.00	0.00
Rachel Carson Wildlife	3,928.00	3,700.00	3,700.00	3,700.00	0.00
RSU COPS share	57,914.70	57,000.00	59,550.00	59,550.00	2,550.00
MDOT grant	0.00	110,000.00	160,925.00	160,925.00	50,925.00
Charges for Services		,	,		,
Interest on taxes	29,575.37	24,000.00	26,000.00	26,000.00	2,000.00
Town clerk fees	9,898.20	9,600.00	9,700.00	9,700.00	100.00
Dogs	4,311.00	4,600.00	4,400.00	4,400.00	(200.00)
Agent fees	11,323.75	11,000.00	11,000.00	11,000.00	0.00
Building permits	247,643.60	215,231.00	236,755.00	236,755.00	21,524.00
Plumbing permits	20,425.00	22,032.00	24,236.00	24,236.00	2,204.00
Land use penalties	7,918.00	0.00	0.00	0.00	0.00
Land Use Ordinances	50.00	0.00	0.00	0.00	0.00
Board of Appeals	1,160.22	700.00	660.00	660.00	(40.00)
Planning Board	16,050.89	14,300.00	16,500.00	16,500.00	2,200.00
Liquor license	4,025.00	4,200.00	4,200.00	4,200.00	0.00
Victualers licenses	3,050.00	3,200.00	3,200.00	3,200.00	0.00
Parking violations	50,527.76	35,000.00	45,000.00	45,000.00	10,000.00
Police special detail	6,054.71	7,500.00	7,500.00	7,500.00	0.00
Dispatch K Light	5,000.00	5,000.00	5,000.00	5,000.00	0.00
GRB stickers	120,069.00	100,000.00	110,000.00	110,000.00	10,000.00
Nurses fees	4,559.00	2,000.00	2,000.00	2,000.00	0.00
Recreation fees	202,729.42	205,000.00	205,000.00	205,000.00	0.00
Shellfish licenses	1,190.00	1,000.00	1,000.00	1,000.00	0.00
Miscellaneous					
Rec concessions	1,708.88	750.00	750.00	750.00	0.00
Police misc	2,544.76	2,500.00	2,500.00	2,500.00	0.00
Investment income	57,378.24	40,000.00	60,000.00	60,000.00	20,000.00
Misc income	29,644.39	10,000.00	10,000.00	10,000.00	0.00
Use of UFB	0.00	275,000.00	250,000.00	250,000.00	(25,000.00)
Dock Square transfer	200,000.00	200,000.00	200,000.00	200,000.00	0.00
Conservation	10,000.00	10,000.00	10,000.00	10,000.00	0.00
Sewer trans	25,000.00	25,000.00	25,000.00	25,000.00	0.00
Sale of town property	0.00	5,000.00	25,000.00	25,000.00	20,000.00
Macomber transfer	800.00	800.00	800.00	800.00	0.00
TI - Capital Projects	0.00	0.00	150,000.00	150,000.00	150,000.00
DS TI - Restrooms t	30,000.00	30,000.00	30,000.00	30,000.00	0.00
Total Revenues	2,258,117.39	2,449,323.00	2,796,728.00	2,796,728.00	347,405.00

## INTRODUCTION TO THE FISCAL YEAR 2018 BUDGET

The fiscal year 2018 budget proposal meets the goals set by the Board of Selectmen at their annual budget goal session in December. The budget presented for your review supports the quality of life in Kennebunkport, balances the needs of the departments within a responsible fiscal framework, supports the Town's partner agencies, and continues the investment in buildings, roads and infrastructure.

The operating budget of \$7.1 million increased by \$403,145 or 6%. The Capital Outlay budget is up approximately \$1,750 or .12%. Nonproperty tax revenues are experiencing a 11.15% increase or \$273,815. As a result, the municipal portion of the tax rate, after accounting for nonproperty tax revenues, is projected to increase **1.84%**, resulting in a 5-cent increase to the municipal tax rate.

The majority of the increase (92%) in the operational budget is due to the categories outlined below:

Legal fees for Goose Rocks Beach	\$ 100,000
Communication Center contract w/ York PD	\$ 45,000
Salary increases for staff	\$ 58,080
Benefits (i.e. health insurance increase)	\$ 114,067
Insurance increases in Worker's Compensation	\$ 23,070
Contingency funding for FEMA Map appeal	\$ 30,000
Total:	\$ 370,217

The capital project continues to be focused on our 10-year road and sidewalk construction plan. There is also a request for \$250,000 in reserve funds to invest in a new Parks and Recreation building to replace the 30-year-old mobile unit, which has been the Recreation Department home since 2002. The Pier reserve account request is for \$150,000 to complete testing and design for needed repairs at Cape Porpoise Pier. Other items in the capital budget include normal equipment replacement funds and two special projects under administration. The first request is \$18,000 for a codification project, and the second is \$23,000 for a workforce housing study.

The major reasons for the increase in our revenues are due to climbing excise tax revenue (\$50,000), planning permit fee growth of \$23,728, growing fees in Goose Rocks Beach stickers and parking fines, an MDOT grant of \$50,925, homestead exemption increase of \$27,742), additional income from the sale of town property, and a one-time transfer from the Capital Reserve Fund balance of \$150,000 to offset the construction of the new Parks and Recreation building. In fiscal year 2015, the Board of Selectmen adopted a fund balance policy that maintains an unassigned fund balance in the general fund at a minimum of two months of general fund expenditures (or 18%) measured on a GAAP (Generally Accepted Accounting Principles) basis. Any unassigned funds in excess of the 18% target balance will be transferred to capital reserve accounts for projects identified in the Capital Improvement Plan.

amount transferred at the end of fiscal year 2015 was \$686,893. I am recommending a transfer of \$150,000 to offset capital expenditures in fiscal year 2018. This will leave a balance of \$536,893 for future needs.

As in fiscal year 2017, I am recommending a reduction in the use of the undesignated fund balance to offset the tax rate. For several years, the Town has used \$300,000 each year to offset the tax commitment. Under the new policy, the unassigned fund balance is approximately \$2.8 million. A \$300,000 deduction each year represents almost 11%. The Town's budget has become more exact each year as a slow economy reduced revenues and required belt tightening on expenditures. In order to continue to count on a \$300,000 contribution, town staff must start saving \$300,000 on July 1, in order to be able to contribute to the succeeding year budget. A fund balance contribution toward the budget is deemed "normal" in most circumstances; however, I recommend that the Town reduce its reliance on the fund balance to a \$200,000 contribution by \$25,000, bringing us to a \$250,000 transfer.

On the operating side of the budget, there are several noteworthy items:

- The insurance account shows an increase of just over 16.72%. In January of ٠ 2017, the Town experienced a large increase in its worker's compensation modification rate. Although worker's compensation insurance is mostly tied to payroll and the rates for each job classification, the final premium is then multiplied by your modification rate. Last year, the Town had a .81 modification rate. This produced almost a 20% discount in our premiums. In 2017, our modification rate increased to 1.2, or almost a 40% increase from 2016 rates. The modification rate is based upon your last three years of claim experience. Unfortunately, we had some cases that resulted in lost time and Our Safety Committee is working on an accident medical expenses. investigation form for our departments and will be inspecting departments throughout the year. Our goal is to improve this rating over time; however, it will take another two years for some of the loss cases to be removed from our experience calculation.
- The legal budget has an additional \$100,000 request for the defense of the Goose Rocks Beach litigation. The additional funds would be needed to defend the Town in the case of an appeal on the title proceedings and to finish the work of the public prescriptive easement case.
- The Public Health Department will see a decrease in funding as our Director retires in June of 2017. The additional funding requested in fiscal year 2017 for the transition in staff is not needed in fiscal year 2018.
- The Communications budget includes an additional \$45,000 for additional services from York Police Department in the handling of our 911 calls. Currently, York PD is the Public Safety Answering Point (PSAP) for our 911 calls. Our local communications center then dispatches the calls once they are

transferred to us. In calendar year 2017, the State of Maine is implementing new software (from Priority Dispatch) for emergency medical dispatch (EMD), emergency fire dispatch (EFD) and in the near future, emergency police dispatch (EPD). In order to meet all new regulations, the Town would need to purchase the software, equipment, and training. The cost for these upgrades is approximately \$200,000. The other issue is that we only have one dispatcher on duty at a time. The new protocols require the dispatcher to stay on the line with the caller and give resources and support through a set of screen questions and responses. At the same time, the dispatcher needs to be on the radio with responding personnel and departments. Rather than invest in new upgrades as well as the addition of more personnel, we are proposing a contract with York PD. York will provide an enhanced level of service, handling the EMD, EFD, and eventually the EPD protocols. Kennebunkport communications will continue to dispatch to local personnel and coordinate the Police, Fire, Public Works, and KEMS services.

- The Capital Outlay budget has a slight increase in comparison to fiscal year 2017. Approximately 40% of the capital request is planned on road and sidewalk improvements. Other projects include:
  - \$41,000 is budgeted in Administration to complete two special projects.
    - One request is for \$23,000 to undertake a workforce housing study. In 2016 the Town was fortunate to hold a charrette with the Seacoast Workforce Housing Coalition to examine the need for median income housing. The current median home price is about \$500,000. The current income level would allow a family to purchase a \$275,000 home. The trend towards seasonal rentals and residents is impacting the Town's ability to function on a year-round basis, attract a local workforce, and maintain a local school population. A study would gather data on the needs for housing in our community as well as define desired outcomes for future implementation, while maintaining the quality of life and culture of Kennebunkport.
    - The second request of \$18,000 is for the codification of all town ordinances. A legal consultant reviews all ordinances ever adopted by the Town to ensure that we have an accurate representation of local laws on the books. These ordinances are then compared to state and federal law for compliance. Finally, in order to follow and enforce local ordinances, people must be able to efficiently access and reference them. Codification is the way municipalities make it easy for people to find and read the laws they are expected to follow. Codification is the process of organizing and recording all permanent ordinances adopted by the governing body into a code book in which the laws are arranged by subject matter.

- \$150,000 in reserve funds is requested for the Pier account. Currently, Cape Porpoise Pier is in need of repairs to the cribwork which may impact the bait building, deck, and pilings. The funds requested will allow us to undertake testing and design work to plan for the future upgrades in a thoughtful and cost efficient approach.
- Fire will be requesting \$30,000 to \$35,000 over the next two years for the replacement of our 1974 and 1980 brush trucks.
- Recreation's capital reserve account has increased to \$250,000 as well as a bond for \$450,000 in fiscal year 2018 to replace the 30-year-old Parks and Recreation modular unit and the old concession/storage building. The new facility will house a concession stand, public restrooms, substantial storage, recreation department offices, and programming space.
- The Debt Service account is seeing a slight decrease in fiscal year 2018 of \$1,976. This is inclusive of the new Police Department 10-year bond and two payments toward the new Parks and Recreation building bond. The \$2.0 million bond for sewer infrastructure upgrades, which was authorized last year, will likely be split between the general fund and sewer rates, and repayment will begin in fiscal year 2019. As the Town will be retiring the 2009 road bond in 2018, the impact of these new loan payments will still allow for a decrease in our debt service schedule as outlined in our debt service schedule as shown below:

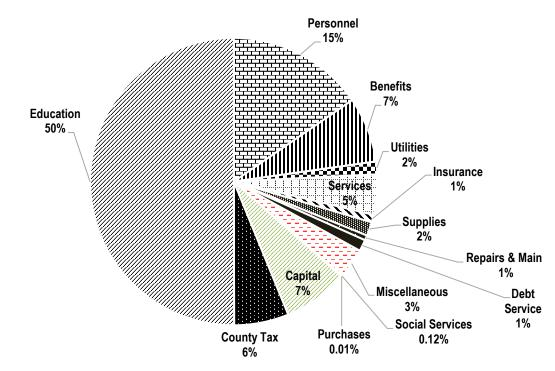
# Debt Service Schedule General Fund

			Total
	Principal	Interest	<b>Debt Service</b>
2017	230,865.68	24,951.36	$255,\!817.04$
2018	$234,\!958.51$	18,880.51	$253,\!839.02$
2019	168,331.09	37,349.69	205,680.79
2020	170,294.38	34,304.66	204,599.04
2021	172,291.02	31,180.80	203,471.83
2022	$174,\!211.07$	28,263.23	202,474.30
2023	175,964.13	25,442.18	201,406.31
2024	177,722.29	22,578.91	200,301.20
2025	145,077.68	18,818.24	163,895.92
2026	146,627.47	$16,\!255.82$	162,883.29
2027	148,196.69	$13,\!673.55$	161,870.24
2028	97,104.00	10,922.37	108,026.37
2029	60,200.40	9,623.23	69,823.63

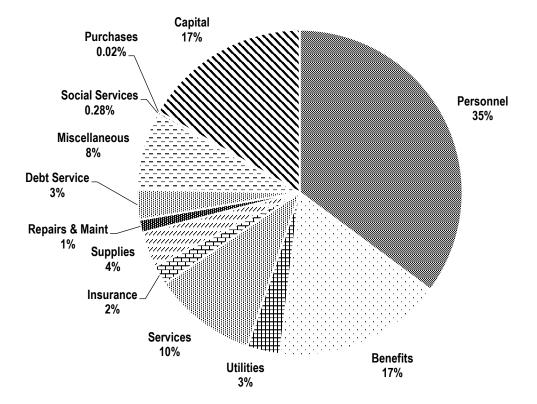
# FISCAL YEAR 2018 BUDGET ANALYSIS OF EXPENDITURES

Cost Category	FY 17 Budget	FY 18 Budget	\$ Incr/(Decr)	% Inc/(Decr)
Personnel	2,947,898	3,005,978	58,080	1.97%
Benefits	1,318,774	1,432,841	114,067	8.65%
Utilities	273,231	279,997	6,766	2.48%
Services	709,855	882,086	172,231	24.26%
Insurance	144,120	167,190	23,070	16.01%
Supplies	317,284	302,823	(14,461)	-4.56%
Repairs & Maint.	103,948	109,370	5,422	5.22%
Debt Service	255,818	253,842	(1,976)	-0.77%
Miscellaneous	617,660	658,506	40,846	6.61%
Social Services	24,800	23,900	(900)	-3.63%
Purchases	1,500	1,500	-	0.00%
Capital	1,426,600	1,428,350	1,750	0.12%
County Tax	1,163,270	1,198,168	34,898	3.00%
Education	9,055,448	9,758,270	702,822	7.76%
Expense Totals:	18,360,206	19,502,821	1,142,615	6.22%

# FISCAL YEAR 2018 BUDGET



#### FISCAL YEAR 2018 MUNICIPAL OPERATIONS



**Personnel**: Salaries include any contractual increases for longevity or cost of living adjustment. Within the personnel contingency line there is an additional \$20,000 budgeted in order to fund the payment of accrued vacation and sick time to employees who retire. This amount is the same funding level as in fiscal years 2017, 2016, and 2015. We are fortunate to have employees with long service records; however, the Town needs to prepare for the costs of accrued time as the workforce gets closer to retirement. Contingency also includes \$10,000 for salary modifications that may be needed throughout the year to account for responsibility and market adjustments.

**Benefits**: The Town instituted substantive changes in its health insurance plan by shifting from a point-of-service plan, to a plan that includes a health reimbursement account and by increasing the employee's share of the premium cost. By establishing this new plan, the Town has been able to greatly reduce the projected increases in benefits by stabilizing these costs. With that said, health insurance costs continue to increase across the nation as insurance companies no longer have a lifetime max or can eliminate candidates because of preexisting conditions. We have traditionally projected a 10% increase, but have projected a 15% increase in January of 2018; however, we hope the increase will be less. Once again, this year, the trustees for the Maine State Retirement System voted to increase the required employee contribution for retirement plans. The employer cost share will increase by .1% for administrative staff and by 1.5% for police officers.

**Utilities:** The slight increase is due to higher electrical costs and projected increases in gas and oil from fiscal year 2017. We currently are not locked into an oil contract and are projecting future gas and diesel prices.

**Services:** This cost center is showing an increase of \$172,231, which constitutes the largest increase in the municipal operations. The largest two increases in services are \$100,000 in Legal and a \$45,000 increase in Communications.

The Legal increase is due to the Goose Rocks Beach litigation. No funds were requested in fiscal year 2017, as the Town was awaiting a court date on the title pleadings. The trial dates on the title took place at the end of November 2016. The requested funds in fiscal year 2018 would prepare the Town for a defense in appeals court and for the public prescriptive easement case if necessary.

The increase in the Communication's maintenance account will allow for an expanded service contract from York Police Department. Currently, York PD is the Public Safety Answering Point (PSAP) for our 911 calls. Our local communications center then dispatches the calls once they are transferred to us. In calendar year 2017, the State of Maine is implementing new software (from Priority Dispatch) for emergency medical dispatch (EMD), emergency fire dispatch (EFD), and in the near future emergency police dispatch (EPD). In order to meet all new regulations, the Town would need to purchase the software, equipment, and training. The cost for these upgrades is approximately \$200,000. The other issue is that we only have one dispatcher on duty at a time. The new protocols require the dispatcher to stay on the line with the caller and give resources and support through a set of screen questions and responses. At the same time, the dispatcher needs to be on the radio with responding personnel and departments. Rather than invest in new upgrades as well as the addition of more personnel, we are proposing a contract with York PD. York will provide an enhanced level of service, handling the EMD, EFD, and eventually the EPD protocols. Kennebunkport communications will continue to dispatch to local personnel and coordinate the Police, Fire, Public Works, and KEMS services.

**Insurance:** These line items are showing an increase of just over 16.01%. In January of 2017, the Town experienced a large increase in its worker's compensation modification rate. Although worker's compensation insurance is mostly tied to payroll and the rates for each job classification, the final premium is then multiplied by your modification rate. Last year, the Town had a .81 modification rate. This produced almost a 20% discount in our premiums. In 2017, our modification rate increased to 1.2, or almost a 40% increase from 2016 rates. The modification rate is based upon your last three years of claim experience. Unfortunately, we had some cases that resulted in lost time and medical expenses. Our Safety Committee is working on an accident investigation form for our departments and will be inspecting departments throughout the year. Our goal is to improve this rating over time; however, it will take another two years for some of the loss cases to be removed from our experience calculation.

**Supplies/Equipment:** The cost center is showing a decrease of 4.5% as we have decreased expenditures across most departments wherever possible to offset some other price increases.

**Repairs and Maintenance:** There is an increase of 5% in this category, as the Public Works department repair line was increased by \$5,000. Our new mechanic has done a tremendous job servicing machinery from all departments. The department has also extended the life of much of its equipment. A decrease in capital expenditures; however, requires an increase in the repair and maintenance line.

**Debt Service:** This line item is showing a slight decrease as interest charges decrease over time. Added to debt service in fiscal year 2018 is the first payments for the recreation building project which will be voted on as part of the budget process.

**Miscellaneous:** The line item shows an increase of slightly over \$40,000 in fiscal year 2018. The largest portion of the increase is a request in contingency for \$30,000 to contract for expert assistance with the new FEMA flood maps. The new flood maps will be released in 2017, and preliminary maps show large impacts to properties along the Kennebunk River and in Goose Rocks Beach. These changes could dramatically increase flood insurance rates for many property owners. Should the Town wish to take the lead in defense of these properties, we have estimated a budget of \$30,000 based upon our historical knowledge.

Other increases in Miscellaneous include a request by the Conservation Commission for \$3,000 in matching grant funds for a tri-town study of the Kennebunk River water quality. We are also seeing an increase in solid waste costs and the Graves Library is requesting a \$6,000 increase in their annual funding.

**Social Services:** These accounts show a slight decrease for the fiscal year 2018 budget.

**Purchases:** These accounts remain flat for the fiscal year 2018 budget.

**Capital Outlay:** There is a very slight increase of .12% budgeted for fiscal year 2018. The capital budget continues the road restoration work from past years and keeps us on track for our 10-year road plan. The other focus in the capital budget is to construct a new Parks and Recreation building replacing the modular unit which has been used for 30 years. The plan includes using \$250,000 in operational reserve funding and bonding \$450,000 to complete the project. The Pier reserve fund has \$150,000 in requested funds to start saving for the needed work at Cape Porpoise Pier in the near future. The Fire Apparatus reserve fund will also be maintained at the \$130,000 level, while we complete the reserve funding to replace the brush trucks. I have also included \$18,000 and \$23,000 for a codification project and workforce housing study respectively. The codification project would review all ordinances ever adopted by the Town and update them to meet current legal codes and rid our local laws of any conflicts. The workforce housing project would enable us to partner with a consultant to gather the data and understanding necessary to create an implementation plan to ensure the continued livability in Kennebunkport by families and future year-round residents.

# CAPITAL COSTS ANALYSIS

The Town Manager's budget submittal includes a multi-year capital improvement program covering from fiscal years 2018 to 2022. The greatest need looking forward is in road improvements, Public Works Department vehicle replacement, Fire Department apparatus replacement, and building improvements across several departments. The Capital account has increased by \$1,750 or .12%.

Below is the analysis of the fiscal year 2018 capital budget requests by department.

## Administration: \$53,000

- <u>Historic Preservation</u>: \$5,000 allocation for ongoing preservation of historical documents at town hall.
- <u>Building Improvements</u>: \$12,000 allocation for window and door replacements at town hall.
- Special Projects: \$41,00 request.
  - \$18,000 is budgeted for the codification project. A legal consultant reviews all ordinances ever adopted by the Town to ensure that we have an accurate representation of local laws on the books. These ordinances are then compared to state and federal law for compliance. Finally, in order to follow and enforce local ordinances, people must be able to efficiently access and reference them. Codification is the way municipalities make it easy for people to find and read the laws they are expected to follow. Codification is the process of organizing and recording all permanent ordinances adopted by the governing body into a code book in which the laws are arranged by subject matter.
  - \$23,000 is budgeted for a workforce housing study. In 2016, the Town was fortunate to hold a charrette with the Seacoast Workforce Housing Coalition to examine the need for median income housing. The current median home price is about \$500,000. The current income level would allow a family to purchase a \$275,000 home. The trend toward seasonal rentals and residents is impacting the Town's ability to function on a year-round basis, attract a local workforce, and maintain a local school population. A study would gather data on the needs for housing in our community as well as define desired outcomes for future implementation, while maintaining the quality of life and culture of Kennebunkport.

## Police: \$29,500

• <u>Vehicles</u> request of \$29,500 to replace the 2011 Ford Crown Victoria with over 150,0000 miles.

## Fire: \$209,500

- Equipment request of \$22,000 to purchase replacement of self-contained breathing apparatus (SCBA) bottles (\$12,000) and continue the final year of funding to rebuild of the Jaws of Life (\$10,000). The Fire Department has over 140 air bottles that must be replaced no later than 15 years from date of purchase. The Department has developed a replacement schedule through 2021 that will allow for a consistent budget allocation. The rebuild of the Jaws of Life will take place over a three-year period.
- <u>Vehicles/Reserve</u> request of \$30,000 over the next year will allow us to replace both brush trucks (1974 and 1980 vintage) with a skid mount tank and pump on a one-ton truck.
- <u>Radio Reserve</u> request of \$10,500 to replace portable radios, spare batteries, and microphones as needed.
- <u>Fire Apparatus Reserve</u> request of \$130,000 to replace Ladder 4 or Engine 33. The Department has completed a long-term replacement schedule for all fire apparatus through 2034. This plan projects the use of funding from the Kittredge and Seavey trust funds as well as town appropriations.
- <u>Firefighter PPE</u> request of \$17,000 to purchase replacement personnel protective equipment on a rotation basis for firefighters. The Department must perform annual testing of 100 personnel who may wear airtight masks in performance of duties. In addition, the Department replaces at least 9 sets of turnout gear as either replacements to existing responders or first sets for new responders. This allocation of \$17,000 allows the Department to acquire the equipment needed to perform this test in house.

## Highway: \$140,000

• <u>Vehicles</u> request of \$140,000 to replace 2009 John Deere backhoe. The current backhoe will be sold and is anticipated to generate \$20,000 in funds to offset this cost. The sale funds are budgeted in the revenue.

**Road and Sidewalk Improvements: \$591,350.** Requested funding is a \$126,250 decrease from fiscal year 2017. The request is offset by \$160,925 in State revenue as the planned projects include state aid roads.

- <u>Road Improvement</u> request of \$505,300 to rehabilitate Josiah Curtis Lane, Mount Kineo Road, New Biddeford Road, Oak Street, West Street, Lock Street, Windemere Drive, Mills Road, Atlantic Avenue, Goose Rocks Road, Ocean Avenue, and Mills Road. See attached detail sheet for more information.
- <u>Sidewalk Improvement</u> request of \$86,050 for the continued sidewalk/pedestrian/bicycle improvements to Main Street, South Main Street, and Mills Road.

## Recreation and Park: \$250,000

• <u>Recreation and Park Improvements</u> reserve fund request of \$250,000 for construction of a Parks and Recreation building that will house a concession stand, public bathrooms, offices, storage, and program space. The entire cost is \$700,000. \$250,000 of it will come from the reserve fund and \$450,000 will come from a bond.

## Piers: \$150,000

• The Pier Reserve fund has \$150,000 in requested funds to start saving for the needed work at Cape Porpoise Pier in the near future.



#### INDEPENDENT AUDITOR'S REPORT ON SUMMARY FINANCIAL STATEMENTS

The accompanying summary financial statements of the Town of Kennebunkport, Maine as of and for the year ended June 30, 2016, as listed in the table of contents, are derived from the audited basic financial statements of the governmental activities, the business-type activities, each major fund, and the aggregate remaining fund information of the Town of Kennebunkport, Maine as of and for the year ended June 30, 2016 and the related notes, which collectively comprise the Town's basic financial statements. We expressed unmodified audit opinions on those audited financial statements in our report dated November 28, 2016.

The summary financial statements do not contain all the disclosures required by accounting principles generally accepted in the United States of America. Reading the summary financial statements, therefore, is not a substitute for reading the audited financial statements of the Town of Kennebunkport, Maine.

#### Management's Responsibility for the Summary Financial Statements

Management is responsible for the preparation of the summary financial statements.

#### Auditor's Responsibility

Our responsibility is to express an opinion about whether the summary financial statements are consistent, in all material respects, with the audited financial statements based on our procedures, which were conducted in accordance with auditing standards generally accepted in the United States of America. The procedures consisted principally of comparing the summary financial statements with the related information in the audited financial statements from which the summary financial statements have been derived.

#### Opinion

In our opinion, the summary financial statements of the Town of Kennebunkport, Maine as of and for the year ended June 30, 2016 referred to above are consistent, in all material respects, with the audited financial statements from which they have been derived.

Rungen Kusten Oullette

November 28, 2016 South Portland, Maine

#### Included herein are:

nents
iento

# <u>Exhibits</u>

General Fund:	
Comparative Balance Sheets	A-1
Statement of Revenues, Expenditures, and Changes in Fund Balance - Budget	
and Actual	A-2
All Other Governmental Funds:	
Combining Balance Sheet	B-1
Combining Statement of Revenues, Expenditures, and Changes in	
Fund Balances	B-2
Nonmajor Special Revenue Funds:	
Combining Balance Sheet	C-1
Combing Statement of Revenues, Expenditures, and Changes in Fund	
Balances	C-2
Nonmajor Capital Projects Funds:	
Combining Balance Sheet	D-1
Combining Statement of Revenues, Expenditures, and Changes in Fund Balances	D-2
Nonmajor Permanent Funds:	
Combining Balance Sheet	E-1
Combining Statement of Revenues, Expenditures, and Changes in Fund Balances	E-2

#### TOWN OF KENNEBUNKPORT, MAINE Balance Sheet Governmental Funds June 30, 2016

	June 30, 20	General	Other Governmental Funds	Total Governmental Funds
		General	Tunus	Tunus
ASSETS				
Cash and cash equivalents	\$	3,857,162	316	3,857,478
Investments		3,189,670	1,089,207	4,278,877
Receivables:				
Accounts, net of allowance of \$25,512		47,972	827	48,799
Due from other governments		12,948	-	12,948
Taxes receivable - current year		180,384	-	180,384
Taxes receivable - prior year		3,764	-	3,764
Tax liens receivable		72,307	-	72,307
Prepaids		979	-	979
Inventory		3,438	-	3,438
Interfund loans receivable		-	2,214,878	2,214,878
Total assets	\$	7,368,624	3,305,228	10,673,852
LIABILITIES				
Accounts payable and payroll withholdings		125,787	6,758	132,545
Accrued wages		63,583	-	63,583
Other liabilities		123,765	_	123,765
Interfund loans payable		2,750,545	2,809	2,753,354
Total liabilities		3,063,680	9,567	3,073,247
DEFERRED INFLOWS OF RESOURCES Unavailable revenues - property taxes		169,166	-	169,166
Total deferred inflows of resources		169,166	-	169,166
FUND BALANCES				
Nonspendable		4,417	1,142,297	1,146,714
Restricted		-,	10,454	10,454
Committed		642,748	1,730,736	2,373,484
		633,099	459,176	
Assigned			,	1,092,275
Unassigned Total fund balances		2,855,514 4,135,778	(47,002) 3,295,661	2,808,512 7,431,439
Total liabilities, deferred inflows of resources,		4,155,778	3,293,001	7,431,435
and fund balances	\$	7,368,624	3,305,228	
Amounts reported for governmental activities in the sta	tement of n	et position are differe	ent because:	
Capital assets used in governmental activities are no	ot financial re	esources		
and, therefore, are not reported in the funds.				12,021,759
Other long-term assets are not available to pay for o	current perio	d expenditures		
and, therefore, are unavailable revenue in the fu	inds.			169,166
Long-term liabilities, including bonds payable, are n		avable		
in the current period and therefore, are not repo				
Bonds payable				(320,000
Capital leases				(18,767
Net pension liability, including related d	eferred inflo	ows and outflows of r	esources	(1,360,530
Accrued interest				(1,500,550
Accrued compensated absences				(236,753

#### TOWN OF KENNEBUNKPORT, MAINE Statement of Revenues, Expenditures, and Changes in Fund Balances Governmental Funds For the year ended June 30, 2016

			Other Governmental	Total Governmental
		General	Funds	Funds
Revenues:				
Taxes	\$	15,537,948	-	15,537,948
Intergovernmental	Ŷ	209,327	-	209,327
Licenses and permits		286,231	-	286,231
Charges for services		430,276	-	430,276
Investment income (loss)		57,378	(36,447)	20,931
Contributions		-	1,311	1,311
Other revenues		110,819	1,360	112,179
Total revenues		16,631,979	(33,776)	16,598,203
Expenditures:				
Current:				
General government		1,397,914	-	1,397,914
Public safety		2,203,815	7,720	2,211,535
Public works		1,062,325	-	1,062,325
Health and welfare		679,241	6,372	685,613
Recreation and culture		524,385	142,805	667,190
Education		8,015,486	-	8,015,486
County tax		1,115,331	-	1,115,331
Debt service		272,586	-	272,586
Capital improvements		1,137,559	27,386	1,164,945
Total expenditures		16,408,642	184,283	16,592,925
Excess (deficiency) of revenues				
over (under) expenditures		223,337	(218,059)	5,278
Other financing sources (uses):				
Transfers from other funds		469,190	878,955	1,348,145
Transfers to other funds		(1,128,172)	(800)	(1,128,972
Total other financing sources (uses)		(658,982)	878,155	219,173
Net change in fund balances		(435,645)	660,096	224,451
Fund balances, beginning of year, as restated		4,571,423	2,635,565	7,206,988
Fund balances, end of year	\$	4,135,778	3,295,661	7,431,439

#### TOWN OF KENNEBUNKPORT, MAINE Statement of Net Position Proprietary Funds June 30, 2016

Business-type Activities - Enterprise Funds					
		Sewer	Dock Square		
		Department	Pier	Parking Lot	Total
ASSETS					
Current assets:					
Cash	\$	36	100	24,800	24,93
Investments		1,330,993	-	-	1,330,99
Accounts receivable, net of allowance of \$2,233		121,439	37,361	2,230	161,03
Sewer liens		14,866	, _	-	14,86
Inventory		-	6,802	-	6,80
Interfund loans receivable		317,957	28,970	191,549	538,47
Total current assets		1,785,291	73,233	218,579	2,077,10
Noncurrent assets:		10 500 440	1 4 4 2 0.05	244 405	20 240 54
Property, plant, and equipment		18,560,446	1,443,885	244,185	20,248,51
Less accumulated depreciation		(10,794,395)	(596,673)	(65,371)	(11,456,43
Total noncurrent assets		7,766,051	847,212	178,814	8,792,07
Total assets		9,551,342	920,445	397,393	10,869,18
DEFERRED OUTFLOWS OF RESOURCES					
Deferred outflows of resources related to pensions		47,056	-	-	47,05
Total deferred outflows of resources		47,056	-	-	47,05
LIABILITIES					
Current liabilities:					
Accounts payable and payroll withholdings		4,581	1,180	1,340	7,10
Accrued wages		8,010	1,213	118	9,34
Other liabilities		4,208	2,500	-	6,70
Accrued interest		2,104	-	-	2,10
Accrued compensated absences		28,262	-	-	28,26
Noncurrent liabilities, current portion		51,443	-	-	51,44
Total current liabilities		98,608	4,893	1,458	104,95
Noncurrent liabilities, long-term portion		586,579	1,144	-	587,72
Total liabilities		685,187	6,037	1,458	692,68
DEFERRED INFLOWS OF RESOURCES		26.040			26.04
Deferred inflows of resources related to pensions		36,848	-	-	36,84
Total deferred inflows of resources		36,848	-	-	36,84
NET POSITION					
Net investment in capital assets		7,330,265	847,212	178,814	8,356,29
Unrestricted		1,546,098	67,196	217,121	1,830,41
Total net position	\$	8,876,363	914,408	395,935	10,186,70
	Ý		mpanying notes		

#### TOWN OF KENNEBUNKPORT, MAINE Statement of Revenues, Expenses and Changes in Net Position Proprietary Funds

For the year ended June 30, 2016

Business-type Activ	Business-type Activities - Enterprise Funds						
	Sewer	Dock Square					
	Department	Pier	Parking Lot	Total			
Operating revenues:							
Lease income \$	_	40,000	_	40,000			
Fuel sales	_	141,167	_	141,167			
Dues	-	41,085	-	41,085			
Fees	1,082,146	8,060	354,795	1,445,001			
Other income	2,535	150	1,150	3,835			
Total operating revenues	1,084,681	230,462	355,945	1,671,088			
·							
Operating expenses:							
Wages and benefits	701,960	75,142	11,478	788,580			
Supplies	84,105	109,727	22,301	216,133			
Repairs and maintenance	17,986	7,443	-	25,429			
Insurance	24,842	3,842	6,497	35,181			
Utilities	101,897	9,384	6,717	117,998			
Contracted services	30,854	4,005	1,000	35 <i>,</i> 859			
Equipment	53,104	18,400	5,433	76,937			
Other operating expenses	614	3,520	-	4,134			
Depreciation	449,389	19,612	10,871	479,872			
Total operating expenses	1,464,751	251,075	64,297	1,780,123			
Operating income (loss)	(380,070)	(20,613)	291,648	(109,035			
Nonoperating revenue (expenses):							
Interest income	11,840	-	-	11,840			
Gain (loss) on disposal of capital assets		-	(12,611)	(12,611			
Interest expense	(8,892)	-	(12)011)	(8,892			
Total nonoperating revenue (expenses)	2,948	-	(12,611)	(9,663			
Net income (loss) before transfers	(377,122)	(20,613)	279,037	(118,698			
Transfers:	10.007		(222.000)	(240.470			
Transfer (to) from other funds	10,827	-	(230,000)	(219,173			
Total transfers	10,827	-	(230,000)	(219,173			
Change in net position	(366,295)	(20,613)	49,037	(337,871			
Total net position, beginning of year	9,242,658	935,021	346,898	10,524,577			
Total net position, end of year \$	8,876,363	914,408	395,935	10,186,706			

#### TOWN OF KENNEBUNKPORT, MAINE General Fund Comparative Balance Sheets June 30, 2016 and 2015

	2016	2015
ASSETS		
Cash and cash equivalents \$	3,857,162	3,255,727
Investments	3,189,670	3,173,133
Receivables:	-,,	-, -,
Accounts, net of allowance of \$25,512	47,972	199,634
Due from other governments	12,948	-
Taxes receivable - current year	180,384	166,220
Taxes receivable - prior year	3,764	3,189
Tax liens receivable	72,307	86,522
Prepaids	979	5,070
Inventory	3,438	5,052
Total assets \$	7,368,624	6,894,547
LIABILITIES		
Accounts payable and payroll withholdings	125,787	128,761
Accrued wages	63,583	83,891
Other liabilities	123,765	57,252
Interfund loans payable	2,750,545	1,821,484
Total liabilities	3,063,680	2,091,388
DEFERRED INFLOWS OF RESOURCES		
Unavailable revenue - property taxes	169,166	138,686
Total deferred inflows of resources	169,166	138,686
FUND BALANCES		
Nonspendable	4,417	10,122
Committed	642,748	1,439,949
Assigned	633,099	368,924
Unassigned	2,855,514	2,845,478
Total fund balances	4,135,778	4,664,473
Total liabilities, deferred inflows of resources, and fund balances \$	7,368,624	6,894,547

#### TOWN OF KENNEBUNKPORT, MAINE General Fund Statement of Revenues, Expenditures, and Changes in Fund Balance - Budget and Actual For the year ended June 30, 2016 (with comparative actual amounts for the year ended June 30, 2015)

		2016		
	Budget	Actual	Variance positive (negative)	2015 Actual
evenues:				
Taxes:				
Property taxes	\$ 14,582,899	14,590,834	7,935	14,296,35
Change in unavailable revenue	-	(30,480)	(30,480)	9,01
Excise taxes	834,100	948,096	113,996	895,50
Interest and costs on taxes	24,000	29,498	5,498	29,72
Total taxes	15,440,999	15,537,948	96,949	15,230,59
Intergovernmental:				
State Revenue Sharing	52,300	63,533	11,233	56,6
Homestead reimbursement	30,000	30,000	-	30,4
State road assistance	41,000	42,392	1,392	41,9
Tree growth	6,000	6,746	746	6,1
Snowmobile reimbursement	-	576	576	3
Veterans reimbursement	2,000	2,235	235	2,2
General assistance	1,000	-	(1,000)	1,34
BETE reimbursement	100	635	535	1
MDOT grants	206,950	-	(206,950)	16,5
Rachel Carson	4,000	3,928	(72)	3,73
RSU COPS share	65,000	57,915	(7,085)	59,33
Miscellaneous	-	1,367	1,367	102,8
Total intergovernmental	408,350	209,327	(199,023)	321,75
Licenses and permits:				
Town clerk fees	9,500	9,898	398	9,0
Plumbing fees	13,000	20,425	7,425	18,2
Building permits	180,000	247,643	67,643	172,52
Liquor license	3,475	4,025	550	4,0
Victualers license	3,300	3,050	(250)	3,2
Shellfish license	645	1,190	545	1,14
Total licenses and permits	209,920	286,231	76,311	208,23

		2016		
	Budget	Actual	Variance positive (negative)	2015 Actual
	Bunger	,,,,,,,,,,,,,,,,,,,,,,,,,,,,,,,,,,,,,,,	(inegative)	/1000401
evenues, continued:				
Charges for services:				
Dogs fees \$	4,150	4,311	161	4,69
Agent fees	11,500	11,324	(176)	11,25
Land use ordinance	-	7,968	7,968	-
Planning board/appeals board	13,500	17,211	3,711	23,40
Parking tickets	30,000	50,528	20,528	44,42
Police other	10,000	11,055	1,055	12,67
Goose Rocks	100,000	120,069	20,069	108,28
Nurses fees	1,000	4,559	3,559	1,24
Parks and recreation revenue	180,000	202,729	22,729	190,09
Miscellaneous	-	522	522	51
Total charges for services	350,150	430,276	80,126	396,58
Interest earned	35,000	57,378	22,378	34,38
Total interest earned	35,000	57,378	22,378	34,38
Other revenue:				
Donations	-	32,532	32,532	49,75
Maine PERS credit	10,000	14,506	4,506	208,78
Recreation	1,000	1,709	709	, 94
Sale of Town assets	5,000	8,000	3,000	-
Conservation	10,000	10,000	-	10,00
Miscellaneous	12,500	44,072	31,572	26,15
Total other revenue	38,500	110,819	72,319	295,63

		2016		
			Variance	
			positive	2015
	Budget	Actual	(negative)	Actual
Expenditures:				
Current:				
General government:				
Administration	\$ 824,366	817,420	6,946	760,111
Planning and development	334,268	309,743	24,525	318,560
Boards and committees	1,730	1,092	638	1,487
Growth planning	3,450	1,223	2,227	2,500
Legal fees	138,000	83,000	55,000	80,033
Insurance	129,908	128,029	1,879	122,612
Contingency	91,585	22,878	68,707	28,270
Overlay/abatements	63,799	21,142	42,657	7,827
Community development	26,671	18,178	8,493	20,326
Total general government	1,613,777	1,402,705	211,072	1,341,726
Public safety:				
Police department	1,400,602	1,373,612	26,990	1,311,707
Communications	425,485	422,621	2,864	392,190
Fire department	379,788	324,431	55,357	342,988
KEMS	108,000	108,000	-	116,500
EMA	, 750	750	-	, 25
Special enforcement	35,130	32,703	2,427	32,738
Total public safety	2,349,755	2,262,117	87,638	2,196,148
Public works:				
Highway department	758,664	757,048	1,616	775,146
Mechanic	109,879	109,326	553	51,311
Utilities	172,150	170,897	1,253	162,611
Shade tree	33,788	33,672	1,255	30,151
Cemetery	14,217	11,879	2,338	12,259
Total public works	1,088,698	1,082,822	5,876	1,031,478

		2016		
-			Variance positive	2015
	Budget	Actual	(negative)	Actual
Expenditures, continued				
Current, continued:				
Health and welfare:				
Solid waste \$	452,169	444,363	7,806	423,750
Health and welfare	174,477	169,198	5,279	160,479
Welfare	3,200	150	3,050	2,949
Social services	25,700	23,200	2,500	26,200
Other services	36,840	30,244	6,596	31,740
General assistance donations	-	6,586	(6,586)	16,342
Total health and welfare	692,386	673,741	18,645	661,460
	,			
Recreation and culture:				
Recreation	339,918	339,872	46	322,245
Graves library	120,000	120,000	-	115,000
Cape Porpoise	12,675	12,675	-	11,175
Parsons Way	3,500	2,890	610	1,780
Miscellaneous agencies	7,281	7,281	-	7,103
Goose Rocks Beach Committee	35,000	39,743	(4,743)	30,896
Total recreation and culture	518,374	522,461	(4,087)	488,199
Education	8,015,486	8,015,486	-	7,837,533
County toy	1 115 221	1 115 221		1 174 614
County tax	1,115,331	1,115,331	-	1,124,614
Debt service:				
Principal	253,611	253,611	-	249,935
Interest	18,975	18,975	-	29,245
Total debt service	272,586	272,586	-	279,180

		2016		
			Variance	
			positive	2015
	Budget	Actual	(negative)	Actual
Expenditures, continued:				
Capital improvements and reserves:				
Capital outlay:				
Administration \$	42,500	54,585	(12,085)	12,993
Police	29,500	29,250	250	39,500
Communications	100,000	267,035	(167,035)	-
Fire	55,000	53,155	1,845	72,179
Road improvement	521,465	521,465	-	367,572
Highway	144,000	164,993	(20,993)	129,003
Sidewalk construction	13,582	13,582	-	12,189
S Brook	-	6,503	(6,503)	-
Recreation	25,000	1,074	23,926	25,000
Committed:				
Downtown projects	172	172	-	-
School Street land	136,633	136,633	-	130,000
Bridges	49,541	49,541	-	-
Fire building	20,000	20,000	-	-
Local Circuit Breaker	2,441	2,441	-	2,493
Employee separation	15,997	15,997	-	-
Heating account	-	-	-	2,256
Pier Road	-	-	-	1,518
Parsons Way Bench	804	804	-	1,491
Salt shed	6,890	6,890	-	2,273
Recreation capital	875	875	-	27,376
Administration	5,573	5,573	-	9,848
Silas Perkins	-	-	-	364
Voting equipment	-	-	-	1,334
Total capital improvements and reserves	1,169,973	1,350,568	(180,595)	837,389
Total expenditures	16,836,366	16,697,817	138,549	15,797,727
Excess (deficiency) of revenues over				
(under) expenditures	(353,447)	(65,838)	287,609	689,470

		2016		
			Variance	<b>86</b> 7 -
	Budget	Actual	positive (negative)	2015 Actual
Other financing sources (uses):				
Transfers from (to) other funds:				
Fire apparatus \$	(115,000)	(115,000)	-	(130,000)
Fire equipment	(10,500)	(10,500)	-	(31,521)
Road improvement	(118,535)	(118,535)	-	(157,278)
Sidewalk	(61,417)	(61,417)	-	(126,011)
Dredge	-	-	-	(200,000)
Piers, rivers & harbors	(100,000)	(100,000)	-	(50,000)
General capital improvements	-	(686,893)	(686,893)	
Sewer debt (principal & interest)	(35,827)	(35,827)	-	(35,835)
Town office building	-	9,858	9,858	(12,007)
Communications building	-	167,035	167,035	(100,000)
Highway vehicle	-	29,994	29,994	(105,138)
S Brook drainage	-	6,503	6,503	-
Dock Square parking lot	200,000	200,000	-	210,000
Dock Square restrooms	30,000	30,000	-	26,000
Sewer	25,000	25,000	-	20,000
Macomber	800	800	-	800
Utilization of unassigned fund balance	300,000	-	(300,000)	-
Utilization of committed fund balance	238,926	-	(238,926)	-
Total other financing sources (uses)	353,447	(658,982)	(1,012,429)	(690,990)
Net change in fund balance - budgetary basis	-	(724,820)	(724,820)	(1,520)
Reconciliation to GAAP basis:				
Change in encumbrance balance		289,175		(10,484)
Net change in fund balance - GAAP basis		(435,645)		(12,004)
Fund balance, beginning of year, as restated		4,571,423		4,676,477
Fund balance, end of year \$		4,135,778		4,664,473

#### TOWN OF KENNEBUNKPORT, MAINE All Other Governmental Funds

**Combining Balance Sheet** 

	June	30, 2016			
		Special	Capital		Total Other
		Revenue	Projects	Permanent	Governmental
		Funds	Funds	Funds	Funds
ASSETS					
Cash and cash equivalents	\$	-	-	316	316
Investments		-	-	1,089,207	1,089,207
Accounts receivable		-	-	827	827
Interfund loans receivable		465,412	1,738,246	11,220	2,214,878
Total assets	\$	465,412	1,738,246	1,101,570	3,305,228
LIABILITIES AND FUND BALANCES					
Liabilities:					
Accounts payable		6,758	-	-	6,758
Interfund loans payable		-	-	2,809	2,809
Total liabilities		6,758	-	2,809	9,567
Fund balances:					
Nonspendable		-	-	1,142,297	1,142,297
Restricted		-	6,988	3,466	10,454
Committed		-	1,730,736	-	1,730,736
Assigned		458,654	522	-	459,176
Unassigned		-	-	(47,002)	(47,002)
Total fund balances		458,654	1,738,246	1,098,761	3,295,661
Total liabilities and fund balances	\$	465,412	1,738,246	1,101,570	3,305,228

#### TOWN OF KENNEBUNKPORT, MAINE All Other Governmental Funds Combining Statement of Revenues, Expenditures and Changes in Fund Balances For the year ended June 30, 2016

	Special Revenue	Capital Projects	Permanent	Total Other Governmenta
	Funds	Funds	Funds	Funds
Revenues:				
Contributions	\$ -	-	1,311	1,311
Other revenues	19	1,341	-	1,360
Investment income (loss)	-	-	(36,447)	(36,447
Total revenues	19	1,341	(35,136)	
Expenditures:				
Current:				
Public safety	-	-	7,720	7,720
Health and welfare	-	-	6,372	6,372
Recreation and culture	142,805	-	-	142,805
Capital improvements	-	27,386	-	27,386
Total expenditures	142,805	27,386	14,092	184,283
Excess (deficiency) of revenues				
over (under) expenditures	(142,786)	(26,045)	(49,228)	(218,059
Other financing sources (uses):				
Transfer from other funds	100,000	778,955	-	878,955
Transfer to other funds	-	-	(800)	(800
Total other financing sources (uses)	100,000	778,955	(800)	878,155
Net change in fund balances	(42,786)	752,910	(50,028)	660,096
Fund balances, beginning of year	501,440	985,336	1,148,789	2,635,565
Fund balances, end of year	\$ 458,654	1,738,246	1,098,761	3,295,661

		TOWN OF KE Nonmajor 5 Combir Ju	TOWN OF KENNEBUNKPORT, MAINE Nonmajor Special Revenue Funds Combining Balance Sheet June 30, 2016	r, MAINE e Funds eet				
		Piers, Rivers & Harbors	350th Anniversary	Revaluation	DEA Drug Forfeiture	Maine Drug Forfeiture	Dredge	Totals
ASSETS Interfund loans receivable	Ŷ	408,521	892	3,041	106	1,010	51,842	465,412
Total assets	Ŷ	408,521	892	3,041	106	1,010	51,842	465,412
LIABILITIES AND FUND BALANCES Liabilities: Accounts payable		6,758						6,758
Total liabilities		6,758		1				6,758
Fund balances: Assigned		401,763	892	3,041	106	1,010	51,842	458,654
Total fund balances		401,763	892	3,041	106	1,010	51,842	458,654
Total liabilities and fund balances	ŝ	408,521	892	3,041	106	1,010	51,842	465,412

Exhibit C-1

Combinin	ıg Stat	TOWN OF KENNEBUNKPORT, MAINE Nonmajor Special Revenue Funds Combining Statement of Revenues, Expenditures and Changes in Fund Balances For the year ended June 30, 2016	TOWN OF KENNEBUNKPORT, MAINE Nonmajor Special Revenue Funds t of Revenues, Expenditures and Char For the year ended June 30, 2016	PORT, MAINE enue Funds ures and Chang ne 30, 2016	ges in Fund Ba	lances		
		Piers, Rivers & Harbors	350th Anniversary	Revaluation	DEA Drug Forfeiture	Maine Drug Forfeiture	Dredge	Totals
Revenues: Other revenues	ŝ	,	19					19
Total revenues		I	19	ı	1		-	19
Expenditures: Current: Recreation and culture		29,767	I	ı	1		133_038	142 805
Total expenditures		9,767	I	1	1	-	133,038	142,805
Excess (deficiency) of revenues over (under) expenditures		(9,767)	19			ı	(133,038)	(142,786)
Other financing sources: Transfer from other funds		100,000	ı	ı	ı	·		100,000
Total other financing sources		100,000	1		I	1	I	100,000
Net change in fund balances		90,233	19	I	ı	ı	(133,038)	(42,786)
Fund balances, beginning of year		311,530	873	3,041	106	1,010	184,880	501,440
Fund balances, end of year	Ş	401,763	892	3,041	106	1,010	51,842	458,654

Exhibit D-1

					0T ~	WN OF KENN Ionmajor Cal Combinin <sub>i</sub> June	TOWN OF KENNEBUNKPORT, MAINE Nonmajor Capital Projects Funds Combining Balance Sheet June 30, 2016	T, MAINE 5 Funds eet						
	Ger Capital	General P Capital Projects F	Port Village Fire Station	Fire Apparatus	Highway Vehicles	Garage Roof	S Brook ( Drainage	S Brook Communications Town Office Drainage Building Building	Town Office Building	Fire Equipment	Sidewalks	Road Improvement	Gen Capital Improvements	Totals
ASSETS Interfund loans receivable		6,988	522	414,046	79,276	13,263	7,142	22,705	2,149	42,021	187,428	275,813	686,893	1,738,246
Total assets	Ş	6,988	522	414,046	79,276	13,263	7,142	22,705	2,149	42,021	187,428	275,813	686,893	1,738,246
LIABILITIES AND FUND BALANCES Liabilities:														
Accounts payable														
Total liabilities									,					.
Fund balances:														
Restricted		6,988												6,988
Committed				414,046	79,276	13,263	7,142	22,705	2,149	42,021	187,428	275,813	686,893	1,730,736
Assigned			522									•		522
Total fund balances		6,988	522	414,046	79,276	13,263	7,142	22,705	2,149	42,021	187,428	275,813	686,893	1,738,246

1,738,246

686,893

275,813

187,428

42,021

2,149

22,705

7,142

13,263

79,276

414,046

522

6,988

Total liabilities and fund balances \$

· ?'
0
<u></u>
<u>.a</u>
Ē
ă

				Combinir	ig Statement	of Revenues, I	Expenditures	Combining Statement of Revenues, Expenditures and Changes in Fund Balances	l Balances					
						For the year	For the year ended June 30, 2016	0, 2016						
	Ğ	General	Port Village	Fire	Highway	Garage	S Brook	Communications	Town Office	Fire		Road	Gen Capital	
	Capita	1 Projects	Capital Projects Fire Station	Apparatus	Vehicle	Roof	Drainage	Building	Building	Equipment	Sidewalks	Improvement	Improvements	Totals
neveriues. Other revenues	Ŷ	1.341												1.341
Total revenues	ŀ	1,341												1,341
Expenditures:														
Capital outlay		27,386											-	27,386
Total expenditures		27,386												27,386
Deficiency of revenues under expenditures		(26,045)												(26,045)
Other financing sources (uses):														
Transfer from (to) other funds				115,000	(29,994)		(6,503)	(167,035)	(9,858)	10,500	61,417	118,535	686,893	778,955
Total other financing sources (uses)	(S			115,000	(29,994)		(6,503)	(167,035)	(9,858)	10,500	61,417	118,535	686,893	778,955
Net change in fund balances		(26,045)	,	115,000	(29,994)		(6,503)	(167,035)	(9,858)	10,500	61,417	118,535	686,893	752,910
Fund balances, beginning of year		33,033	522	299,046	109,270	13,263	13,645	189,740	12,007	31,521	126,011	157,278		985,336
Fund balances, end of year	Ş	6,988	522	414,046	79,276	13,263	7,142	22,705	2,149	42,021	187,428	275,813	686,893	1,738,246

	Lonmaj Combi	Nonmajor Permanent Funds Combining Balance Sheet June 30, 2016	ds t		
	Fir	Kittredge Family Fire Equip. Fund	Macomber Trust	Picavet Trust	Totals
ASSETS					
Cash and cash equivalents	Ŷ	316	I	I	316
Investments		653,298	5,448	430,461	1,089,207
Accounts receivable		I	827	1	827
Interfund loans receivable		4,302	I	6,918	11,220
Total assets	ጭ	657,916	6,275	437,379	1,101,570
LIABILITIES AND FUND BALANCES					
Liabilities:					
Interfund loans payable		I	2,809	I	2,809
Total liabilities		Т	2,809	1	2,809
Fund balances:					
Nonspendable		688,206	I	454.091	1.142.297
Restricted		Ţ	3.466		3 466
Unassigned		(30,290)		(16,712)	(47.002)
Total fund balances		657,916	3,466	437,379	1,098,761
Total liabilities					
and fund balances	Ŷ	657,916	6.275	437.379	1 101 570

Combining Statemen	TOWN O Non ment of Reve	TOWN OF KENNEBUNKPORT, MAINE Nonmajor Permanent Funds t of Revenues, Expenditures and Char For the year ended June 30, 2016	TOWN OF KENNEBUNKPORT, MAINE Nonmajor Permanent Funds It of Revenues, Expenditures and Changes in Fund Balances For the year ended June 30, 2016	id Balances	
	Kittr Fire	Kittredge Family Fire Equip. Fund	Macomber Trust	Picavet Trust	Totals
Revenues:					
Contributions	ሉ	- (71 497)	1,311 (174)	- (14.776)	112/1 (36,447)
		(21,497)	1,137	(14,776)	(35,136)
Expenditures:					062 2
Public safety Health and welfare		///20	- 6.372		6,372
Total expenditures		7,720	6,372		14,092
Excess (deficiency) of revenues over (under) expenditures		(29,217)	(5,235)	(14,776)	(49,228)
Other financing uses: Transfer to other funds		ı	(800)		(800)
Total other financing uses		I	(800)	1	(800)
Net change in fund balances		(29,217)	(6,035)	(14,776)	(50,028)
Fund balances, beginning of year		687,133	9,501	452,155	1,148,789
Fund balances, end of year	Ş	657,916	3,466	437,379	1,098,761

Exhibit E-2

#### BOARD OF SELECTMEN REPORT



L-R: Stuart E. Barwise, Patrick A. Briggs, Sheila Matthews-Bull, Allen A. Daggett, Edward W. Hutchins

Major building programs in our town have been completed that will enhance operations, safety, and support of residents. As part of the RSU-21 building renovation program, the Consolidated School has received significant upgrades that improve the heating system and adds two classrooms and bathroom showers. Extensive storage space under the stage in the gym will allow us to keep necessary supplies for use in an emergency situation. These features allow the Town to designate it as an emergency shelter. The school was officially rededicated in October.

The additions to the police station providing several system upgrades, additional lockers and showers, and a large room for multi-purpose use were completed. The wind turbine located in the police parking lot reached the end of its useful life and was removed to make space in the front of the new addition. In the spring of 2017, the parking lot will be repaved completing the project.

The replacement of the Mat Lanigan Bridge began late in the year with the appointment of local residents and business owners to an advisory committee in partnership with Maine DOT. The committee assisted the DOT in development of the bridge construction schedule and design. Work on the project began in earnest after Prelude and is expected to be completed by the end of May 2017.

The second Habitat for Humanity house to be built in Kennebunkport was completed for a disabled Army veteran and dedicated on August 27, 2016. Waylon Holbrook and many other volunteers from surrounding communities helped build the home located on Beachwood Avenue. He and his family moved into the home in time for their children to begin the school year in RSU-21.

Additional town-wide capital projects begun in 2016 include:

- Widening of pedestrian/biking paths along North Street and Ocean Avenue.
- Working with KKW, a water expansion project provided new service to an area from Ocean Avenue along Windemere Place and Seaview Road, thus

completing a link to the existing supply line at the entrance to the Bush compound.

- Awarding a design and engineering study for rebuilding Government Wharf in fall 2017.
- Planning and designing of Mills Road improvements to start in early 2017.
- Undertaking the design and engineering study for the wastewater pump station replacements at Chick's Creek and Green Street with construction to begin in fall 2017.
- Purchasing two new playground complexes to be installed at Parson's Field and Rotary Park in the spring of 2017.
- Establishing a trailhead at Rotary Park to connect with the existing Kennebunkport Conservation Trust hiking trails.

The litigation process to resolve the Goose Rocks Beach lawsuit is entering into what we expect to be the final stages with a decision expected in late spring 2017. The Board continues to work with abutters, our attorney, and those aiming to preserve Goose Rocks Beach for public use for future generations. As a result, late in 2016, three of the plaintiffs have dropped out of the lawsuit and signed the Beach Use Agreement ending their opposition to the Town's lawsuit.

Under the leadership of Town Manager Laurie Smith, we undertook a sewer rate study to ensure that sewer rates were distributed between commercial and residential properties fairly and equitably. It is important to note that the study determined that the current rate structure was the most equitable.

The Dock Square parking lot was automated starting this year, but we experienced a small number of scofflaws ignoring the parking tickets that were issued. We entered into an agreement with a collection agency to seek payment of the tickets and were successful in recovering over \$5,000.

In late 2015, the Town established a relationship with HM Payson to manage our trust fund accounts as specified in the Town's Investment Policy guidelines. The results show that our funds for 2016 in a recovering economy were 2.18%, twice as much as we earned in the past.

Looking ahead, the Town has established five-year projections of the capital needs by each department to guide us. This will enable us to budget in an orderly fashion. Fortunately, we enjoy a very low ratio of long-term debt obligation, less than 2% of valuation. This gives us wide flexibility to meet our needs. Coupled with a low mill rate of 8.28, we are confident of being successful going forward.

Patrick A. Briggs, Vice-Chair

#### Senator Susan Deschambault



3 State House Station Augusta, ME 04333-0003 (207) 287-1515 Office (207) 284-3570 Cell Susan.Deschambault@legislature.maine.gov

Dear Friends and Residents of Kennebunkport,

Thank you for the opportunity to serve again as your State Senator. I am honored and humbled by the responsibility of representing you, your families and our area in Augusta. I promise to work hard to do just that.

This legislative session is shaping up to be a very busy one. I have been appointed to the Legislature's State and Local Government Committee. On the committee, I will uphold the values of good government at all levels — state, county and local. My focus will be to ensure our communities have the resources they need to serve their residents.

Over the last few months, I heard from many constituents who are concerned about Maine's young people leaving our state because of a lack of opportunities. Legislation aimed at stemming that loss will be a priority this year. I've introduced legislation to help municipalities invest in their downtowns, city centers, and riverfronts to help offset the burden of rising property taxes. I will also support legislation aimed at assisting our elderly population facing financial and health concerns.

In that vein, if you have other concerns or ideas for legislation, I am always available to listen. Please feel free to call or email me anytime. This is going to be a contentious session and there will be times when well intentioned people don't agree, but I want you to know that I always welcome fair and civil discussion.

I can be reached on my cell at (207) 284-3570 or at the State House at (207) 287-1515. Please feel free to email me anytime at <u>Susan.Deschambault@legislature.maine.gov</u>. I also encourage you to sign up to my mailing list to receive my regular legislative updates. You can do so at <u>www.mainesenate.org</u>.

I look forward to working with you in 2017!

Sincerely,

Luxan Leschambault

Susan Deschambault State Senator

Fax: (207) 287-1585 \* TTY (207) 287-1583 \* Message Service 1-800-423-6900 \* Website: legislature.maine.gov/senate



H. Stedman Seavey 154 Wildes District Road Kennebunkport, ME 04046 House of Representatives 2 state house station augusta, maine 04333-0002 (207) 287-1400 TTY: (207) 287-4469

Residence: (207) 967-5991 Cell: (207) 590-1597 Stedman.Seavey@legislature.maine.gov

January 2017

Dear Friends and Neighbors,

First, I would like to thank the residents of Kennebunkport for electing me as your State Representative. I take this responsibility very seriously and look forward to the 128<sup>th</sup> Legislature to continue the progress toward making Maine an affordable and hospitable place to live, work and enjoy!

I have been asked to serve on the Joint Standing Committee of Appropriations and Financial Affairs for the 128<sup>th</sup> Legislature. It is an honor and a privilege to serve as your representative. Maine citizens deserve a government that represents the needs of all citizens, and I intend to honor that duty. Some of my priorities this First Session are to continue to move Maine citizens from poverty to prosperity. I will continue to promote fiscal responsibility with common sense tax reform, as this serves *all* Mainers. I have also heard the voices of all Mainers that protecting the public and improving Maine schools are your priorities and that also makes them mine.

I was elected to the Maine Legislature on the promise to represent you, the people of District 9. I will be seeking your input regularly and want to hear from you with your comments and concerns. Please call me anytime at **287-1440** or email <u>Stedman.Seavey@Legislature.Maine.gov</u>. to keep me updated on those concerns. If you would like to be added to my email update list, you can do so by emailing me directly with your request.

Thank you again, for giving me the honor of serving you in Augusta!

Sincerely,

H. Stedman Seavey State Representative

District 9 Biddeford (part), Kennebunk (part) and Kennebunkport

Printed on recycled paper

SUSAN M. COLLINS MAINE 413 DIMASEN SENATE OFFICE DURLUNIO WASHINGTON, DC 20510-1004 1002 224-2953 1007 224-2953

United States Senate

WASHINGTON, DC 20510-1904

#### Dear Friends:

It is an honor to represent Maine in the United States Senate. I am grateful for the trust the people of our State have placed in me and welcome this opportunity to share some key accomplishments.

Growing our economy by encouraging job creation remains a top priority. The tax relief bill enacted during this last Congress contains provisions I authored to provide small businesses with the certainty that they need to invest, grow, and, most important, hire new workers. The 2017 National Defense Authorization Act includes a provision the Maine delegation worked together to champion requiring that military recruits be provided with athletic footwear made in America, as is required for other equipment and uniform items whenever possible. This is a great victory for our troops and for the 900 skilled workers at New Balance factories here in Maine.

Maine's contributions to our national security stretch from Kittery to Limestone. As a senior member of the Appropriations Committee, I successfully advocated for critical funding for projects at the Portsmouth Naval Shipyard and \$1 billion towards the construction of an additional ship that will likely be built at Bath Iron Works. This funding will strengthen the Navy and our national security, and the additional destroyer will help meet the Navy's goal of a 355-ship fleet.

Maine's growing population of older individuals creates many challenges. That's why, as Chairman of the Senate Aging Committee, my top three priorities are fighting fraud and financial abuse directed at our nation's seniors, increasing investments in biomedical research, and improving retirement security.

The Aging Committee's toll-free hotline (1-855-303-9470) makes it easier for senior citizens to report suspected fraud and receive assistance. Last May, a call to the hotline helped lead to the arrest of a national crime ring targeting seniors, and in June I worked to secure the humanitarian release of a Maine senior who had been imprisoned in Spain after being victimized by an international drug smuggling scam.

The Aging Committee also released an extensive report detailing the findings of our bipartisan investigation into the abrupt and dramatic price increases for prescription drugs whose patents expired long ago.

I advocated strongly for the \$2 billion increase in funding for the National Institutes of Health to advance research on such diseases as diabetes and Alzheimer's. I also championed and authored portions of the 21<sup>st</sup> Century Cures Act that will further support biomedical innovation and make significant reforms to our mental health system.

The Senate also took steps in the past year to combat the nation's heroin and opioid epidemic by passing the Comprehensive Addiction and Recovery Act (CARA), which I was proud to cosponsor. CARA is a monumental step forward in our effort to address the devastating addiction crisis affecting countless families and communities across the country and right here in Maine.

A Maine value that always guides me is our unsurpassed work ethic. In December 2016, I cast my 6,236<sup>th</sup> consecutive vote, continuing my record of never missing a roll-call vote since my Senate service began in 1997.

I appreciate the opportunity to serve Kennebunkport and Maine in the United States Senate. If ever I can be of assistance to you, please contact my York County state office at 207-283-1101 or visit my website at www.collins.senate.gov. May 2017 be a good year for you, your family, your community, and our state.

Sincerely,

Suran M Collins

Susan M. Collins United States Senator

ANGUS S. KING, JR. MAINE

123 Hord SENAR OFFICE BUILDIN (2021/224-5344) Weisner John www.bon/Sone.gov

# United States Senate

WASHINGTON, DC 20510

LOMMITTEES ARMED SERVICES BUDGET ENERGY AND NATURAL RESOURCES INTELLIGENCE RULES AND ADMINISTRATION

Dear Friends of Kennebunkport,

Since being sworn into the Senate in 2013, I have made it my mission to address at the federal level the most important issues facing our great state. Working closely with my colleagues in the Maine Congressional Delegation, we've been able to successfully secure a number of legislative victories that support our state's economy, our rich traditions, and the hardworking people I am proud to represent.

In an increasingly polarized Congress, my goal as an Independent is to put partisanship aside, build consensus and further common-sense solutions to address the needs of the American people. To this end, I have cofounded the Former Governors Caucus, a group of former state executives who are frustrated with legislative gridlock and eager to find bipartisan solutions. And as always, I aim to bridge the partisan divide by hosting barbeque dinners in Washington with colleagues ranging from Ted Cruz to Elizabeth Warren. If you know a person's children, then you see them as a mother or father and not a rival vote, and working to further personal dialogue and build relationships can lay the foundation for successful legislation.

One of the accomplishments of which I am most proud is the legislative victory that protects our college students and their families from an expensive hike in student loan interest rates. In 2013, as students faced a significant spike in interest rates that would have taken thousands of dollars out of their pockets, I brought together colleagues from across the political spectrum to broker compromise legislation called the Bipartisan Student Loan Certainty Act. Thanks to this bill, students will save \$50 billion over the next 10 years by lowering their interest rates, which means that a student in Maine will now save between \$3,000 and \$6,000 over the life of their loan.

Being an Independent in the Senate has allowed me to make calls and vote on policies that are best for Maine, but it has also made it possible to play key roles in finding simple solutions and legislative fixes that make good commonsense to both parties. Of course, much of what we do in the Senate doesn't happen on the Senate floor, or even in committee. Instead, it involves working across all levels of government to ensure the State of Maine receives attention and support from the federal government.

Take, for example, the opioid and heroin epidemic devastating communities across our state. While Congress has passed legislative solutions aimed at expanding access to medical treatment, I've also pressed for other changes that can be accomplished more quickly and make a more immediate difference in Maine. For example, I successfully urged the U.S. Department of Health and Human Services to increase the number of patients to whom a doctor can provide medication-assisted treatment, and in 2015 brought the Director of the Office of National Drug Control Policy to Brewer to meet directly with Mainers and hear their stories. I've also engaged law enforcement – including the Drug Enforcement Agency – to crack down on the production of opioids and work to limit their diversion. Together, Senator Collins and I helped pass the Northern Border Security Review Act to combat drug and human trafficking along our border with Canada.

While the opioid epidemic is certainly our biggest public health crisis, job loss in Maine is still our number one economic problem and that's why we need to focus on bringing good paying jobs back to Maine and protecting the ones we still have. As a member of the Armed Services Committee, I teamed up with Senator Collins and Representative Poliquin to successfully secure a provision in the defense bill that can help domestic shoe manufacturers like New Balance. The three of us also worked together with the Department of Commerce to establish an Economic Development Assessment Team, known as an EDAT, to assist Maine's forest industry in the wake of several mill closures. We have an incredible spirit of innovation and ingenuity in Maine and I believe finding ways to invest in that spirit will reignite Maine's forest products sector and our economy. Part of our economic path forward must also include expanding access to highspeed broadband, which can help connect our businesses and communities to information and economic opportunities.

AUGUSTA 9 Gabriel Drive, Suite FT Augusta, ME 04330 (207) 622-8292

BANGUR 202 Harlew Street, Suite 20350 Bangor, ME 04401 (207) 945-8006 PRESQUE ISLE 109 Academy Street, Suite A Presque Isle, ME 04769 1207) 754-5124 SCARBOROUGH 383 US Route 1, Suite 1C Scalborough, ME 0407a (207) 883–1588

In Maine call for fraid 1 300 (810, 1200) Product on Recycled Paper ANGUS S. KING, JR.

133 Hann Schate Office Buildine (202) 224–5344 Website Enjectwww.Knin Science pox



COMMITTEES ARMED SERVICES BUDGET ENERGY AND NATURAL RESOURCES INTELLIGENCE RULES AND ADMINISTRATION

WASHINGTON, DC 20510

As a member of the Senate Armed Services and Intelligence Committees, I work to keep Maine and our nation safe. Part of that important work means continuing to work for funding for the construction of Navy ships that will be used to protect American interests across the globe. We all know that "Bath Built is Best Built," which is why I've fought to authorize funding for Navy ships built at BIW. The best way to preserve peace is by deterring war through unassailable strength, and to do that we must support our shipbuilders and our brave service members and invest in our military. I strive to meet this solemn responsibly every day as a member of these committees, which is why I hardly ever miss a hearing and take great care in overseeing the agencies sworn to keep us safe. Armed Services Chairman John McCain called me "one of the most serious and hard-working members" of the Committee, and that's a humbling compliment from a true American hero.

As always, please call or write me with thoughts or concerns with matters currently before Congress, or if you need assistance navigating a federal agency. As a public servant, it is critical to me to listen and learn from you, which is why staying connected with people from all over our beautiful state remains a top priority for my work in the Senate. Please call my toll-free line at 1-800-432-1599 or one my offices: Augusta: (207)622-8292, Bangor: (207)945-8000, Presque Isle (207)764-5124, Scarborough (207)883-1588, or Washington, D.C. (202)224-5344. You can also write me on our website at www.king.senate.gov/contact.

It is an honor and a privilege serving the people of Maine in the Senate, and I look forward to working with you in our search for a more perfect Union.

Sincerely,

ugus A. King, f.

Angus S. King, Jr. United States Senator

AUGUSTA 4 Gabriel Drive, Suito F1 Augusta, ME 04230 (207) 622-6292 BANGOR 102 Harlow Street, Sinie 20350 Bannor, ME 04401 (207) 945-8000

PRESQUE ISLE 163 Academy Street, Suite A Presque Isle, ME 04769 (2071 764–5124 SCARBOROUGH 383 US Reune 1, Suite 1C Scarborough, ME DA074 (207) 863–1588

6 (Mainte - III Anni 166 1-803-432 - 1909 Privilent für Recycled Paper 2162 RAYBURN HOUSE OFFICE BUILDING WASHINGTON, DC 20515

> PHONE: 202-225-6116 Fax: 202-225-5590

> WWW.PINGREE.HOUSE.GOV



COMMITTEE ON APPROPRIATIONS SUBCOMMITTEES: AGRICULTURE, RURAL DEVELOPMENT, AND BELATED AGENCIES

INTERIOR ENVIRONMENT, AND RELATED

CHELLIE PINGREE Congress of the United States I<sup>st</sup> District, Maine

Dear Friend,

I hope this letter finds you well. It's a privilege to share an update on my work to represent you and your family in Washington and in Maine.

As always, the interests of my constituents are what guide my work. There are many things I could talk about in that regard. But I want to focus here on one issue of particular importance economic development. Having good-paying jobs allows future generations to make this wonderful state their home. With that goal in mind, I'm working to address Maine's economic challenges and capitalize on its opportunities.

One such opportunity is agriculture, where Maine is bucking national trends. The average age of our farmers is actually going down while acreage in cultivation is going up. Consumer demand for local food is driving that growth. I've been successful in reforming federal policies to help farmers and processors meet that demand. My work will continue this year as Congress reauthorizes the Farm Bill.

I'm also working to support jobs in our coastal communities. Last year, I helped block Sweden's proposed ban on the export of Maine lobsters to the European Union. I also introduced legislation to lift unnecessary regulations on seafood exporters and invest in working waterfront infrastructure.

On the House Appropriations Committee, I'm defending federal programs that support jobs throughout Maine. These programs invest in worthy projects that are beyond the reach of private, municipal, or state resources. In our state, they provide loans to small businesses, clean polluted sites for redevelopment, find new marketable uses for Maine's natural resources, build broadband infrastructure, and much more.

Aside from economic development, advocating for Maine veterans is one of my highest priorities. With Congress' current agenda, I'm also fighting to defend Medicare and Social Security, protect clean air and water, and ensure that our communities have the resources to address hunger, homelessness and lack of health care access.

Just as important as my policy work in Washington is what my office does to help individuals in Maine. Every year, my staff helps hundreds of constituents who have issues with federal agencies or programs. Please call my Portland office at (207) 774-5019 for assistance. It's an honor to serve you.

Take care.

Chellie Pingree Member of Congress

1 Silver Street Waterville, ME 04902 Phone: 207-873-5713 Fax: 207-873-5717

2 PORTLAND FISH PIER, SUITE 304 PORTLAND, ME 04101 PHONE: 207-774-5019 FAX: 207-871-0720

O m n Charles



STATE OF MAINE Office of the Governor 1 State House station Augusta, maine 04333 0001

Paul R. LePage

Dear Citizens of Kennebunkport:

Maine has a long tradition of civil participation in both state and local government, and I thank you for being informed and involved citizens.

My vision for Maine is prosperity, not poverty. For this reason, one of my top priorities continues to be the reduction and eventual elimination of the income tax. Raising the minimum wage is not the path out of poverty; I want Mainers to earn a career wage. Reducing the income tax is the biggest and most immediate pay raise for all hard-working Mainers.

Not only does an income tax cut put more money back in your pockets, but it will also attract businesses that can offer good-paying careers to keep our young people here. It shows the nation that we are serious about wanting people and businesses to come—and stay—in Maine.

Unfortunately, voters approved a referendum question to raise the income tax to 10.15% on successful Maine households and small businesses. Enacting the second highest income tax rate in the country shows the nation we are eager to punish people for being successful. It will drive them out of our state and make it even more difficult to attract much-needed doctors, dentists, scientists, engineers and other professionals to Maine. They can live in neighboring New Hampshire, which takes no income tax from their paychecks. Even worse, there is no guarantee the extra revenue from this tax will go to fund education, as proponents promised.

As successful people leave Maine, state and municipal government will lose the significant amount they pay in property, sales and incomes taxes. This will put even more upward pressure on local property taxes. Municipalities will have to get more creative to provide local services without increasing property taxes. Reforming the tree growth program, collecting property taxes on land in conservation or preservation programs, charging a payment in lieu of taxes on state land that is taken off the property tax rolls and having non-profit organizations pay a two-percent tax on their net revenues are all ways for municipalities to increase revenues.

Such bold measures would take strong leadership and commitment from local officials and residents. If ever I can be of assistance to you or if you have any questions or suggestions, I encourage you to contact my office by calling 287-3531 or by visiting our website at www.maine.gov/governor.

Sincerely,

Paul R. LePage Governor



FAX: (207) 287-1034

PHONE: (207) 287-3531 (Voice)

# TOWN MANAGER REPORT



Town Manager Laurie A. Smith

As we meet the challenges ahead, we continue to strive to improve operations through the development of our staff, the improvement of our infrastructure, and the identification of goals that will move us forward.

The Police Department project design that began in 2015 was completed in 2016 and received its occupancy permit in early November. Wright Ryan Construction was hired to oversee the addition of a lobby, interview room, public restrooms, and a 950 sq. ft. meeting space. The project also included internal renovations that expanded the men's locker room and created a woman's locker room. The locker room makeover now allows for officers to store their gear and uniforms in a clean environment that accommodates their modern use of equipment and technology. The meeting room space has already been put to good use by police staff, town officials, and community groups.

As part of the Police Department project, the Town reviewed the efficiency and effectiveness of the wind turbine that was placed on the property several years prior. The wind turbine experienced some mechanical issues as well as faulty software that made readings unreliable. The project also impacted an abutting neighbor in a manner that was not anticipated when the project was approved. Once the Selectmen reviewed the original goals of the project and its performance, it was decided that the wind turbine would be better suited in another location. The device was dismantled at no cost and donated back to the company who had originally installed it to be used at another location.

As one project came to a close, another began. The Town contracted with Baker Design Consultants to begin overhaul on the design of Government Wharf. A couple of years ago, the Town had hired Kleinschmidt Engineers for the design work; however, the costs came in over \$1 million. The goal with Baker Design Consultants was to develop a project that meets the needs of the fishermen and public, our operational and maintenance goals, and is fiscally responsible. Mike Claus, Ray Billings, and the Government Wharf Committee met throughout 2016 refining the design and budget estimates. The plan is to bid the project in early 2017 for construction in either the spring or fall of 2017, outside the fishing season.

As the Town reviewed plans for Government Wharf, the fishermen at Government Wharf requested that the Town also assume responsibility for the financial accounting of pier users. This includes the collection of annual dues as well as the expenditure of funds for electricity and maintenance. Based upon a recommendation from the Government Wharf Committee, the Board of Selectmen voted to assume accounting and budgeting responsibility for the operations. Pier dues were established and billed accordingly, and all pier users were paid in full by the end of the calendar year.

Seeking additional financial information on sewer rates, the Selectmen approved funding for a sewer rate study which was completed with the assistance of Underwood Engineering. The desired goals of the study were to analyze the different methods for billing and rate structure to ensure that sewer rates were distributed between commercial and residential properties fairly and equitably. The study, completed in June of 2016, examined three rate structures—the flat rate (current system), sewer unit and consumption, and meter size and consumption. The study determined that the current flat rate system was the most equitable, and the Selectmen voted to maintain the current rate structure.

Investment in roads and sidewalks continues to be a goal of the Town. Public Works continued with the implementation of the Comprehensive Plan's goals for widened pedestrian and biking paths through Town. The Ocean Avenue project was completed in 2016, while the construction along North Street began in 2016. The Mills Road widening project will be difficult due to the narrowness of the right of way throughout the populated area in Cape Porpoise. In the fall, Public Works Director Mike Claus held a public session in Cape Porpoise to discuss the project and lay out his proposed plan. With new input from the neighbors, the project should begin in spring of 2017.

Infrastructure improvements included the long-awaited replacement of the Mat Lanigan Bridge. The Selectmen appointed Kennebunkport representatives to the Mat Lanigan Bridge Advisory Committee to work with the Department of Transportation on the bridge reconstruction project. The Committee met throughout the year to provide feedback on construction timeline, design, and community input. The Committee's feedback enabled the construction timeline to be minimized to less than a year, allowed for the 45-day closure of the bridge, and created a design that should complement the surroundings. The State awarded the bid to T-Buck Construction, and the project that began in the fall should be completed in the spring of 2017. Many thanks to the Committee's work as the replacement of the bridge between Dock Square and Lower Village has been one of the biggest challenges facing the two communities in decades.

Town operations have changed just as the rest of the world has, and the investment in Town staff is imperative to the continued success of our team. During the first two months of 2016, staff used the quieter time of year to attend training in time management and human relations. The Art of Human Relations was attended by all members of our multi-department team. It was an employee development and team building program in which staff at all levels understand how much influence they have on others (citizens, coworkers, community members, family, and friends) through the way they communicate.

I spent some time in investing in our future workforce as well. Maine is the oldest state in the nation, and the challenges of attracting a younger work force as the baby boomers retire is daunting. This is true whether you are a private or public sector employer. In the interest of educating our youth about the opportunities working in local government, Kennebunkport took on a Kennebunk High School intern during the last two weeks in May. Travon Bradford was selected for the position and had the opportunity to visit and learn about each department in our Town. Although Travon told us, as he headed off to Colby College, that he really wants to work in private sector finance, he was amazed by everything that local government tackles. We counted the internship a success and look forward to a new intern this May.

In June, we said goodbye to our Town Clerk, April Dufoe, as she retired after 16 years of service to the residents of Kennebunkport. The Town Clerk's work touches many people's lives, including the three biggest events in most people's time—birth, marriage, and death. The Clerk is the caretaker of these important records as well as actions by the Town's legislative body, and ensuring that one of the foundations of our country—the election process—remains a hallmark of New England democracy. She took on all of these duties and many more with the passion and vigor that is expected of Town Clerks across the state. Her meticulous record keeping and organized work product has left us in good hands as we move forward.

Luckily, our new Town Clerk, Tracey O'Roak, was ready to take the helm, and we haven't missed a beat. She came to Kennebunkport from the City of South Portland where she worked in the Finance Department. She also came with Town Clerk experience that she gained in the Town of Scarborough. As a good percentage of our employees are in the midst of retirement planning, succession planning is key to keeping the Town moving forward.

Other new hires in 2016 included Brice Bond, Matthew Philbrick, Scott Slawson, and Greg Reid. Brice came from the private sector and is educated in environmental

science. He has already attended a variety of wastewater licensure training and has been a great addition to the team. Matt Philbrick has ties to Kennebunkport and joined the Public Works Department after gaining experience in Kennebunk. He is proving himself each day, and we are thankful Kennebunk sent him our way. Scott Slawson joined the Police Department after experience with the York Police Department and service with the Secret Service. He came to Kennebunkport fully Maine certified and was able to go right to work with minimal training. Many of you know Greg Reid from his private ventures in Kennebunkport and his service on the Planning Board. He joined the Planning and Codes Department in the fall serving in the role as the new part-time building inspector. He already knew many of the contractors in Town and his efforts were felt almost immediately.

Hiring new employees to carry on the work of the Town has been made difficult due to the cost of housing. One of the biggest challenges we have identified in recent history is the issue of maintaining a year-round population. Why is this an issue? It negatively impacts Kennebunkport in the ability to maintain an elementary school population, the need to attract a workforce for public agencies and local businesses, and the desire to fill vacancies in our volunteer public safety positions and board committee seats. The median household income in 2015 was approximately \$74,167, and the median home price was \$509,330. Using the industry standard that 30% of your monthly income is appropriate for housing costs quickly shows that the average resident can afford a home in the \$275,000 range. Kennebunkport reported in 2015 that 66.4% of households earned annual incomes below the level needed to afford the median home price in the Town. This indicates that for nearly 66.4% of residents, the available housing is unaffordable, which puts financial pressure on these households by requiring them to spend a higher percentage of their income on housing.

As part of our desire to involve the community in this discussion, the Growth Planning Committee applied to the Seacoast Housing Coalition for one of their two annual grants. Kennebunkport was fortunate to be awarded one of the charrettes for 2016 and began the planning process at the start of the new year. The event was held over the two-day period, on September 27 and 29, at the Nonantum Resort. The process included a site walk, community dialogue session, and design workshop, culminating in a design reveal on September 29. The charrette provided a process through which public and private stakeholders might become aware of the many possibilities for creating workforce housing. The next step will be to devise a comprehensive strategy for improving and creating new housing for young families.

Each year offers new challenges in local government; fortunately, we are blessed in Kennebunkport with devoted Selectmen, capable staff, and talented volunteers which allow us to overcome most obstacles. On behalf of all Town employees, we thank you for the opportunity to serve this wonderful community.

Laurie A. Smith, Town Manager

#### ASSESSING DEPARTMENT REPORT

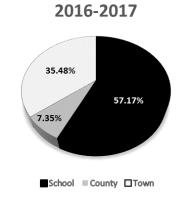
The assessing department is responsible for documenting and listing all taxable property, real and personal, within the Town of Kennebunkport. We are committed to providing reliable information, including historical data on each property such as ownership and property characteristics. We encourage taxpayers to review their current tax bill and/or property record card for accuracy.

In the final week of 2016, we launched our new and improved online GIS map site, and are excited to have CAI Technologies host our site. We feel the new site is more "user friendly," allowing for monthly ownership updates, access to Vision property cards, creation of abutter's lists, and mailing labels.

We encourage residents to visit the new site, and take the GIS Overview Tour. To access the GIS go to: <u>www.axisgis.com/kennebunkportme</u>.

Becky Nolette, our in-house certified Maine assessor, continues to handle the dayto-day assessing responsibilities including property transfers, state reporting, exemption applications, and answering your assessing questions. She works alongside Donna Moore Hays, a certified Maine assessor, who continues to serve as the assessors agent to the Board of Selectmen.

The 2016 assessed valuation of the Town was \$1,912,262,450. The current mill rate is \$8.28 per thousand. The sum of \$15,833.533 was committed to the tax collector on July 28, 2016. We perform an annual "ratio study" for Maine Revenue Services, which compares the selling prices versus property assessments. Kennebunkport's ratio for 2016 is 100%.



**Property Tax Distribution** 

### Ways to reduce your property tax

By April 1 of any given year:

Veterans and un-remarried veterans' widows may be eligible for a tax exemption if:

- Sixty-two years of age on or before April 1, (widows claim veteran's age).
- A property owner and primary resident of Kennebunkport.
- Honorably discharged, served during a recognized war period.

You may be eligible for a Homestead Exemptions if you:

- Are a legal resident of the State of Maine (have a voter registration, Maine drivers' license, excise tax paid to the Town of Kennebunkport, etc.).
- Declare Kennebunkport homestead as permanent place of residence (no summer homes, second homes, etc.).
- Have owned a homestead in Maine for the past 12 months.

Upcoming changes to the Homestead Exemption program.

• Starting April 1, 2017, the exemption will increase to a \$20,000 reduction in your total taxable assessment.

These forms and instructions are available online. Feel free to contact the Assessor's Office at 207-967-4243 extension 103, if we can be of further assistance.

In closing, we would like to thank the Town Manager, the office staff, the residents of the Town, and the Board of Assessors/Selectmen for their cooperation and support during the past year.

Becky Nolette, CMA Assistant to the Assessors

Donna Moore Hays, CMA Assessors Agent

#### CODE ENFORCEMENT OFFICE REPORT

Building activity has continued to increase in comparison to the slow years of 2008-2012. Development continues to increase from past years when the economy was slow. Services we have provided includes approximately 1,600 site visits, building inspections, and scheduled appointments. This does not include folks walking in with questions or phone calls.

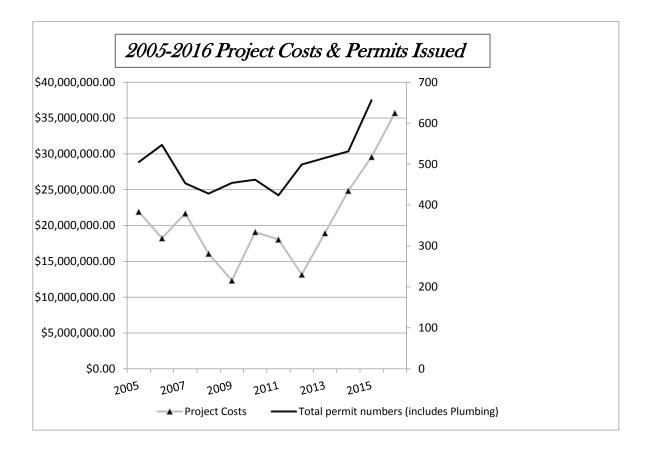
Our daily code enforcement activities include examining building plans, issuing permits, performing site inspections, meeting with property owners and their representatives on potential projects, responding to zoning complaints, and continued flood map reviews with property owners. Due to the increase in activity, we were able to add some additional staffing to keep up with the increased workload. Greg Reid has joined our team as an assistant code enforcement officer and works with us about 16 hours a week. He is a great addition, and we look forward to having him work with us.

Per amendments made to the Comprehensive Plan and Land Use Ordinance, growth permits for new homes have been allocated into three areas: growth, rural and transition. In each of these zones, we issued the following: growth 17; rural 7; transition 7.

NEW HOME PER	MITS	
Zoning District	201	5 2016
Cape Arundel	2	3
Village Residential	3	9
Village Residential East	3	1
Goose Rocks	3	8
Cape Porpoise East	0	0
Cape Porpoise West	0	1
Cape Porpoise Square	0	0
Free Enterprises	4	4
Farm & Forest	2	5
River Front	0	0

Our new home permits were issued in the following zones, as compared to last year:

Year	Project Cost/Value
2011	\$18,047,600.06
2012	\$13,162,047.00
2013	\$18,938,560.00
2014	\$24,851,433.00
2015	\$29,576,937.00
2016	\$35,709,639.00



Permits for 2016	# Issued
Residential new construction: New Home Permits Replacement Homes	25 9
<b>Residential Renovations/Additions</b>	103
Growth Permits	31
Accessory Apartments	4
Driveways and Roads	3
Change of Use	0
Fill/Vegetation Removal	40
Shop Openings/Signs	3
Telecommunications Facilities	0
Blasting	18
Demolition/Relocation of Buildings	40
Tents	34
Renewal of Permits	6
Other Permits Not Listed Above (Sidewalk Sales, Generators, Docks, Outbuildings)	121
ALL Commercial Building/Reno	32
Re-inspection Fees	0
Flood Hazard Permits	10

**Total** Building Permits Issued: 479 (**\$244,568.00 -** permit fees)

**Total** Plumbing Permits issued: 177 (\$30,065.00 - permit fees - TOWN share  $\$23,533.75 \sim \text{STATE}$  share  $\$5,946.25 \sim \text{Subsurface}$  Wastewater share \$585.00)

Werner Gilliam, Director of Planning and Development Wayne Mathews, Assistant Code Enforcement Officer Greg Reid, Assistant Code Enforcement Officer Lisa Harmon, Administrative Assistant

# KENNEBUNKPORT EMERGENCY MANGEMENT REPORT



Kennebunkport Highway Department crews remove debris from Pier Road in Cape Porpoise following the Blizzard of 1978.

Having the responsibility to create a framework to build, sustain, and improve the community's ability to respond to and recover from threatened or actual natural disasters, acts of terrorism, or other man-made issues is an ongoing task. Since taking over in 2016, I have steadily improved my knowledge base in the multifaceted field of emergency management. I continue to attend trainings designed to improve my skills set as well as learn what other communities in the area have for resources.

Town Manager Laurie Smith brought in an expert in the field of emergency management and had town staff come together to learn important skills unique to their respective field which was then put to practical use in a table-top exercise. This training was important because it required town employees to work as a team to resolve an incident while maintaining important governmental functions. I thank the Town Manager for providing staff time for the training as well as the support to allow me to attend courses in the area focused on emergency management.

I have also tried to build on existing relationships with the York County Emergency Management group by attending local director's meetings on a regular basis. If disaster strikes, it is important to have those relationships developed so response to and recovery from a disaster can happen as smoothly as possible.

Deputy Director Dick Stedman has a vast knowledge base with years of experience in the field and continues to be a vital part of our local team.

The addition to the police department concluded at the end of 2016. The new space will be multi-use, but it's most important function will be to facilitate the management of critical incidences that occur with Kennebunkport.

As we approach spring, I have had the opportunity to be present during a couple of those rather large snowstorms we endured over the winter months. During these storms, it was easy to see that some of us still do not prepare ahead of time for potential issues. In today's world, it is rare to not have some notice of a storm's approach or the closing of a road or business. Many people find themselves in need of help for no reason other than not thinking ahead. Each of us has some type of need either because of a medical reason or a desire to safeguard loved ones. Because of these needs, each of us should take the time to prepare for a "what if" scenario. Plan to have extra supplies, medications, a safe alternate heating source, etc. Plan to have a secondary location to move to should your primary residence become unfit to safely hold you and your family. Kennebunkport is a small community and lucky to have many volunteers, but the resources we do have can become quickly overburdened and may not be able to respond right away to a call that in many cases could have been avoided had the caller taken the time to plan.

I had an old Sergeant Major tell me a long time ago, "Son, prior planning prevents poor performance." To this day, I remember that valuable information not only because I was scared to be in front of the Sergeant Major, but also because it is true. When I know that I must be away from my family to be in Kennebunkport to manage a pending event, I plan and get my family ready to be safe at home during my absence. If each of us took just a little time to do the same, many sad events could be avoided.

Craig Sanford, EMA Director

### KENNEBUNKPORT FIRE DEPARTMENT REPORT



Kennebunkport firefighters worked with crews from Arundel and Kennebunk to conduct a training burn of an old mobile home on Arundel Road in July 2016.

The Kennebunkport Fire Department consists of 76 volunteer members responding from the Town's four fire stations: Cape Porpoise, Goose Rocks Beach, Port Village, and Wildes District. We presently operate 12 pieces of fire apparatus, plus two 14-ft Zodiac rescue boats for search and rescue.

Kennebunkport's firefighters are men and women of all walks of life who are committed to the safety of our town. As a volunteer "call force," we are paid only for response to calls and training time. We respond to fire calls, motor vehicle accidents, water rescue situations, hazardous materials incidents, missing person searches, and many other types of emergencies. During severe storms and other disaster situations, we stand by to assist the community in any way that may be needed. We routinely provide mutual aid assistance to the fire departments of Arundel, Biddeford, Kennebunk, and Wells; and they, in turn, assist us as needed.

Kennebunkport firefighters train regularly in many areas of our operations. Over 40 of us are trained and state-certified in structural firefighting at the Firefighter 1 or 2 levels. Many members have completed training in HAZMAT and Weapons of Mass Destruction Operations, automobile extrication, ice and water rescue, various types of technical rescue, wildland firefighting, and many other specialized areas.

During 2016, our members devoted over 2,250 hours to training, most of it under the guidance of our own state-certified instructors: District Chief Jim Burrows, Captain Jamie Houtz, and Lieutenant Chris Welch. One of our members, Courtenay Kinney, completed state certification as Firefighter 1 and 2 through the York County Chiefs' Fire Academy, spending over 240 hours training toward this objective. She is the third generation in her family to serve as a Kennebunkport Firefighter! Thank you and congratulations Courtenay! Last year, we were also fortunate to have six new members join our ranks. We welcome Jim Black, Eric Earle, Mike Lynch, Pat MacHugh, Bob McDermott, and Michelle Martel to our team. Mike, Bob, and Michelle all have extensive firefighting experience, which is very much appreciated.

If you are interested in learning more about what we do and possibly becoming a member, please call the Fire Department business office at 967-2114 or ask any Kennebunkport Firefighter. Your inquiry may lead to one of the most rewarding things you have ever done!

Dick Stedman, Fire Administrator

Calls by Month	Jan	Feb	Mar	Apr	Mav	Jun	Jul	Aug	Sep	Oct	Nov	Dec	2016
Fires								8	··· · ·				
Structure Fire		1		1	1	[	1	I	[	I	Γ	1	3
Chimney Fire				1									1
Brush Fire	1		2	1			1	2					7
Vehicle Fire						1						1	2
Rescues			-	-			=	-		-			
Assist to KEMS		1											1
Boat Call					1	1		2					4
Missing Person							1						1
Motor Vehicle	1		4		2	2	3	5	2	4			23
Hazardous													
Cond.													
Trees/Wires		2		1		1			1	3	1	1	10
Service Calls													
Water Problem	1											1	2
CO Alarm	2	1	2	1	1	1	1	1					10
Fire Alarm	10	8	7	3	2	16	7	10	6	11	8	97	97
Odor	1	1		1				2	1		1	1	8
Smoke	2		1				1	1		1		1	6
Mutual Aid		-	-	-	-	_	-	-	_	-	-		
Calls													
Arundel													0
Biddeford	1		1								2		4
Kennebunk		1		1								2	4
Old Orchard				1									1
Wells				1	2	1							4
CALL TOTALS	19	14	17	11	9	23	18	<b>22</b>	10	19	12	19	193

Kennebunkport Fire Department Call Report 2016

#### 2016 ROSTER KENNEBUNKPORT FIRE DEPARTMENT

#### **OFFICERS**

Chief Allan Moir

Assistant Chief Dave Chisholm

District 1 Chief Scott Lantagne District 2 Chief Jim Burrows District 3 Chief Noel Graydon District 1 Captain George Dow District 2 Capt. Andrew Welch District 3 Captain Jamie Houtz District 1 Lt. Mark Auld District 2 Lt. Chris Welch District 3 Lt. Bob Kember Forestry Warden Ricky Brown Safety Officer Jim Stockman Chaplain Pat MacHugh

Fire Administrator Dick Stedman

#### FIREFIGHTERS

Dean Auriemma Samantha Auriemma Colin Aver Dan Beard John Boulanger **Bill Bover** Jim Black Charlie Brown Lou Champagne Christophe Colinet **Bob** Convery Justin Cooper Marc Cote **Blake** Davis Bill Dugan Sean Dunegan Gerry Dworkin Eric Earle **Rick Earle** Brian Ellis **Carl Frechette** Tim Good Russ Grady Josh Grzyb Jacquie Hurlburt Michael Hurlburt Max Hutchins Sonny Hutchins Jenne James Bill Junker, Sr Mike Kelly

**Courtenay Kinney** Adam Kyasky Tim Lavallee Mike Lovejoy Mike Lynch **Michelle Martel** Gary Martin Dave McCarron Max McNally Jean Moulton Bob O'Connell Roxanne O'Connell **Kevin Philbrick Terry Philbrick Travis Ramsey** Adam Rollins Leon Rossouw Dick Roy **Dan Saunders** Freeland D Smith Freeland K Smith Shawn Smith Sue Stedman Jim Steele **Brian Strack** Bob Thibodeau Stevie Welch John Whalen Tom Willey **Rick Wolf** 

# 2016 ANNUAL REPORT KITTREDGE FAMILY FIRE EQUIPMENT FUND

Kittredge Account (Principal)	
Beginning Balance 7/1/2015	687,133.00
Investment Income/ <loss></loss>	<21,497.00>
Annual Disbursement to Fire Companies	<7,720.00>
Ending Balance 6/30/2016	657,916.00
Atlantic Vol. Engine Co. (Cape Porpoise)	
Beginning Balance 01/01/2016	179,189.89
Annual Share of Fund Disbursement	1,852.88
Investment Earnings	16,383.63
Ending Balance 12/31/2016	197,426.40
Goose Rocks Beach Fire Company	
Beginning Balance 01/01/2016	81,321.11
Annual Share of Fund Disbursement	1,852.88
Investment Earnings	8,075.69
Ending Balance 12/31/2016	91,249.68
Kennebunkport Village Fire Company	
Beginning Balance 01/01/2016	110,054.19
Annual Share of Fund Disbursement	2,779.32
Investment Earnings	8,42494
Ending Balance 12/31/2016	121,258.45
Wildwood Fire Company (Wildes	
District)	
Beginning Balance 01/01/2016	98,837.93
Annual Share of Fund Disbursement	1,235.25
Investment Earnings	9,755.41
Ending Balance 12/31/2016	109,828.59
	100,020.00
Total of Funds Held by the Four	519,763.12
Companies	010, <b>100.1</b>

### FIRE APPARATUS PURCHASED BY THE PROCEEDS OF THE KITTREDGE FAMILY FIRE EQUIPMENT FUND

Vehicle	Year/Mfr	Туре	Location	Condition
Tank 1	2008	3500 Gal Tanker	Goose Rocks	Excellent
	International		Station	
Ladder 4	1989 KME	Quint w/75' Aerial	Cape Porpoise	Fair
			Station	
Engine	1989 E-One	Water Supply	Port Village	Good
13		Pumper	Station	
Brush 15	1984 GMC	4WD Brush/Utility	Port Village	Fair
			Station	
Engine	1991 E-One	Rescue Pumper	Goose Rocks	Fair
33			Station	
Ladder	1998	Quint w/75' Aerial	Goose Rocks	Good
34	HME/Smeal		Station	



Firefighters from Kennebunkport, Kennebunk, and Arundel as well as EMTs from KEMS pose for a quick photo during extensive training conducted in a residence on Marshall Point Road early in 2016.

### CAPE PORPOISE PIER HARBORMASTER REPORT

Those currently using the pier at this time are: 47 fishing boats, 24 recreational boats and 4 lobster dealers.

Pier Dues in fiscal year 2017:

Dealers	\$737.32
Lobster Boats	\$648.96
Recreation	\$415.34
Punt Fisherman	\$415.34

Additional fees are charged for extra bait spaces and additional boats.

Mooring permits issued:	2013	2014	2015	2016
Cape Porpoise	113	114	122	85
Goose Rocks	48	60	67	61
Lands End	14	17	21	14
Paddy Creek	6	6	12	10
<u>Turbats Creek</u>	12	15	21	19
Total	193	<b>212</b>	<b>243</b>	189

### Work done at the Cape Porpoise Pier in fiscal year 2017

The coolers in the bait shed were replaced with three bronze-coated evaporators and two new Trenton Compressors, and Southern Maine Refrigeration installed all new plumbing. Everything is up and running.

Because of water damage and rot, the paneled walls inside the bait shed were replaced with pressure-treated plywood which is faced off with vinyl sheathing. There is also a new saltwater wash-down pump for the bait shed.

Work was needed and completed on the fuel tanks. A corroded vent cap was replaced in order to pass tank inspections. This work was done by Adams and Fogg.

The last three floats were built and are in place with a new ramp.

### Upcoming projects for the fiscal year 2018

The Cape Pier Chowder House will get a new coat of paint in the upcoming budget. This building is owned and maintained by the Town.

The wall under the front of the pier has been breaking down over the years and is now in the need of attention. Engineer work will be done this year to develop a plan for repairs to the wall. To all mooring owners and people on the waiting list: Any changes to your personal information must be reported to the harbormaster ASAP. All moorings must be permitted every season by May 1.

Have a fun and safe boating season!

Lee F. McCurdy, Harbormaster



### KENNEBUNK RIVER HABORMASTER REPORT

Harbormaster Raymond Billings

Another season has passed, and another busy one at that. The 2016 season got under way quickly after the 33 or so moorings were inspected. Four individual moorings in the river were given up by the previous owners for various reasons, which allowed the next four persons in line on the Kennebunk mooring waiting list to obtain a mooring. The average wait time to obtain a mooring once on the list is about 10 years. The cost to be on the Kennebunk mooring waiting list is \$15 per year, with an annual application to be sent in. You can visit the Kennebunk Town webpage to print out an application, or you can call the harbormaster to have one mailed to you. There are restrictions and rules per the Kennebunk Harbor Ordinance pertaining to mooring use, so please contact the harbormaster for details. May was busy once again with the inspections of approximately 33 moorings of the total 68 as required by the biannual mooring inspections. The moorings are inspected visually top to bottom biannually, with the optional use of the Townowned work barge for the flat rate fee of \$100. Any tackle deemed unsafe will be replaced by the harbormaster. The owner of the mooring will be required to repay the Town of Kennebunk for any new tackle that was replaced. Prior to any inspection work being performed however, the owner will be given the option to do the work themselves with a visual final inspection by the harbormaster, or have the harbormaster conduct the job completely. A mooring inspection. The form will need to be signed and returned indicating the owner's option for conducting the required inspection.

Mooring registrations are \$150 for both nonresidents, and residents. Mooring registrations for commercial fishing use are \$100. Mooring registrations are renewed on an annual basis. The Town also has two transient moorings for the nightly use of \$25 per night, with a three-night maximum stay. Please call 207-205-0991 for transient mooring reservations, or if you have any other questions about the moorings in the Kennebunk River.

The addition of the sailing schooner *Spirit of Massachusetts* at Performance Marine finally came to fruition as a new floating restaurant for the season. After a year of transforming the 110 ft. ship into a restaurant and bar, the ship became a welcome sight for many. Located close to the Mat Lanigan Bridge, the area visitors can view the tall ship and imagine what the Kennebunk River looked like during the ship building era of the time. Many tall ships of her size lined the river banks, and shipbuilding was the foundation of the how the towns began.

Speaking of the Mat Lanigan Bridge, prep work started on schedule during the summer with utility work, planning, and coordination to do the scope of the project. A temporary pedestrian bridge will be constructed, and will span from across the Big Apple convenience store to behind Hurricane Restaurant at the Town parking lot. River traffic transiting on the north side of the bridge will still be able to do so, as the temporary bridge will not be an obstruction. The full reconstruction of the bridge will begin about the first of January, and completion will be about the end of May. There will be a full closure of vessel river traffic at the bridge site from mid-January to about mid-April. Please contact the harbormaster for continued updates.

Several marinas were finally able to be dredged this past winter after the previous winter proved to be too harsh due to continued brutal sea conditions prohibiting the dredge scow to transit out to the dumping site. The Arundel Yacht Club, The Yachtsman, Kennebunkport Marina, and Dimillo's Marina now have adequate water depth with about 6 ft. at mean low water; however, the Kennebunk River is still in need of a full dredge as there are areas of 4 ft. at mean low water. The area off the Nonantum and mooring basin is the worst location for grounding on negative low tides, so boaters with significant draft should take notice. The Army Corps have been notified and have conducted a water depth survey. As of 2016, it still does not

meet the criteria to be funded for a dredge due to stringent funding of the government and is also considered a lower priority than other rivers and harbors. Ongoing communications with the Army Corps continue.

For mid-June, the Kennebunk River saw its first boat parade since the early 80s. It was sponsored by the Kennebunk, Kennebunkport, and Arundel Chamber of Commerce and is called "Launch." The parade was a huge success with about 15 boats participating for the first year. It was put on to support and help people with cancer and their families. Each boat was decorated with lights, had a tropical theme of some kind, and was judged on its decorations and enthusiasm. The tour boat *Kyle's Chance* was used for the enjoyment of the families to be part of the parade and have a great night out on the water. An after party with live music was held on the *Spirit of Massachusetts* where the judging took place with cash prizes. As it was such a fun time by all, many people look forward to the next parade with even better decorations.

July 4 was yet another fun-filled night with fireworks off Gooch's Beach. More than 60 boats filed down the river to watch, and all returned in complete darkness in an orderly fashion with no issues. I am very grateful and thankful that all the captains were respectful and well mannered on a night that has the most river traffic of all, all summer long.

Another fun-filled event is the annual "Paddle Battle" which took place in September. The race of kayaks, canoes, paddleboards, etc. starts from the Nonantum Resort, to the Mat Lanigan Bridge, and back again. About 50 or so paddlers entered the event, and a large after party for all was held on the Nonantum riverbank. Again, a crazy hour or so on the river, but no issues arose, and it was a well-run event.

The Government Wharf Revitalization Project is finally going to happen. After the past five years of talking about it, demolition and new construction is now scheduled for 2017. The project will entail a new wharf, bait shed building, and the parking area will be graded to be in code of the flood plain levels. This has been a longtime coming, as the present wharf and infrastructure is rotting away. It is the last area on the Kennebunk River that is a commercial fishing wharf and vital to the fishing community and its future. Last spring, the public dock area was the first part of the project with dredging and a seawall to hold back the sands of the beach area. New pilings were added, and a new dock and ramp will be constructed for 2017 for public use.

As the popularity of paddleboards and kayaks are on the increase, I would like to urge these operators that you **must** obey the Navigational Rules of the Road like any other vessel. When paddling your board, canoe, or kayak, you are considered a vessel like any other boat on the water, powered or not. You must stay to the **right** of the channel in the direction of travel, and as far to the right as possible. Always be aware of what is behind you, and let any vessel larger than you, pass you. That being said, I highly recommend the small nonmotorized watercraft to explore and enjoy the less busy sections of the Kennebunk River from the Mat Lanigan Route 9 Bridge to the north. It is a treasure of the Kennebunks that sometimes is overlooked. Contact the Kennebunkport Conservation Trust for more information on launching hand-carry watercraft and for parking for that section of the river. For powerboats large and small, a reminder that a "no wake" rule is strictly enforced on the **entire** Kennebunk River. Your speed is only allowed to be "headway speed only," which means the slowest speed a vessel can operate while maintaining steerage. You are responsible for your wake and any damage or injury you cause.

In closing, I am sorry to say this is my last year as the Kennebunk harbormaster. The position is a part-time job, but I can no longer devote the time to do the job as well as I would like. As many know, I am a commercial lobsterman and that business requires a considerable amount of time. So, that being said, it is time to pass the torch. I have truly enjoyed serving the towns as harbormaster, and it has been a privilege working with everyone to keep such a smooth-working harbor. I will continue to be on the river for as long as I can see, working and enjoying every bit of it, and also volunteering time to offer what I can for various projects now and in the future. I have been on the river for over 30 years and know so many people affiliated with it in every aspect. I plan on continuing that relationship for many years to come.

Thank you for your support over the years. I greatly appreciate it.

Raymond Billings, Kennebunk Harbormaster

### PARKS AND RECREATION DEPARTMENT REPORT

I found in a recent fortune cookie "Wherever you go, whenever you can, try to leave a gift." I feel as if I have been trying for 35 years to leave a gift to the Town of Kennebunkport, and the difficulties of 2016 made the need for optimism and a positive attitude even more apparent.

We spent our third summer away from Consolidated while the renovation project got underway. The unique challenge from the previous two summers was that we ended up at Sea Road School sharing the facility with the Kennebunk Summer Day Camp. Our attendance was strong, averaging just under 100 children/day. We coordinated schedules and offered field trips almost every day for one or more of our groups. Though enjoyable for some, the constant movement was taxing on the staff. After eight weeks of "regular" camp, we again offered and filled two weeks of post-camp. Day camp was so time consuming that many of our other activities and programs just did not happen.

Fall was challenging as well. Luckily, it was dry as we had to run our entire afterschool program outdoors on Parsons Field because the gym was not ready for use. Our youth sports programs of soccer and basketball were both successfully run with the Arundel Recreation Department. We experienced some growing pains and struggled with a lack of gym space (again due to school renovations), but we are planning improvements for next year.

Highlights for the year included the continued cooperation with the Portside Rotary Club. We got permission from the Board of Selectmen to develop a trail from Rotary Park at Beachwood to the Bradbury Trail, which runs from Cape Porpoise to Tyler Brook. We started cutting trail for the Rotary Loop and marked the connecting Beachwood Trail. Further assistance from a Rotary grant will provide a restroom facility at the trailhead/park.

Though writing the annual report is obviously a time for reflection, it is also an opportunity to look to the future. New playground structures will be installed at Rotary Park and at Parsons Field in the spring of 2017. We are anxious to get settled back home at Consolidated for the summer. And, if it makes it through the budget process, we will begin construction on a new building for the recreation department. While it will not eliminate our use of Consolidated School, it will allow us greater independence and flexibility. It will replace the existing office/program space and the existing concession stand/storage building on Parsons Field. It will also add restrooms and kitchen space for our use. Remember the fortune cookie; that project would be a true gift to the Town of Kennebunkport!

Carol G. Cook, Director

### PLANNING AND DEVELOPMENT DEPARTMENT REPORT

2016 was another busy year in the planning and development department. I continue to dedicate time and efforts into various municipal projects along with providing consistent staff support to the Planning Board, Growth Planning Committee, and Zoning Board of Appeals. In addition to my duties for the Town, regionally I continue to represent Kennebunkport as a member of the Executive Committee for Southern Maine Regional Planning and Development Commission.

This year, Kennebunkport partnered with The Workforce Housing Coalition of the Greater Seacoast in hosting a workforce housing charrette for Kennebunkport. The charrette was the beginning of a discussion with the community on addressing the housing needs of median-income earning residents. We learned that this is a complicated matter that will take thoughtful discussion and regulatory changes to bring about meaningful results.

The June warrant had the following Land Use Ordinance changes:

**Residential Rental Accommodation:** With Kennebunkport's aging demographic, it has become quite common for single, often widowed, property owners who are seeking additional income to turn to their greatest asset—their property. Renting out a few rooms seems on the surface to be a quite logical, low impact way of gaining the additional income that they need to be able to afford to stay in their homes. For many, they never dreamed that this activity would rise to the level of being a zoning issue, much less something that has produced so much conversation and passion both for and against.

Over the past year, we've heard from many that without updated guidelines and some controls in place, the potential for abuse and negative impact to neighbors exists, especially by those who have a lack of respect for those around them. Many are concerned for the character of their community; increased rental activity spurs for many negative images. With all of this in mind, the Growth Planning Committee drafted revisions for the voters to weigh in on. The revisions were significant, so a new description "Residential Rental Accommodation" was put forward to better distinguish the performance standards between approvals granted before and after this ordinance amendment. Major amendments proposed:

- Require that the property owner be in residence while rooms are rented. Current standards do not require this.
- Issue approval only to the property owner that does not run with the property. In other words, if the home is sold, the next person would have to reapply for permission to continue renting up to two rooms.
- Restrict rental of rooms to no more than once per week.

- Require Code Enforcement inspection to ensure compliance with applicable building codes prior to issuance of permit.
- New enforcement language allowing for a revocation of the permit and an appeals process.
- Conditional use requiring Zoning Board of Appeals approval extended to all zones in town and removes a current restriction allowing it to only occur in homes that were in existence prior to 1972.

Werner Gilliam, Director of Planning and Development



## KENNEBUNKPORT POLICE DEPARTMENT

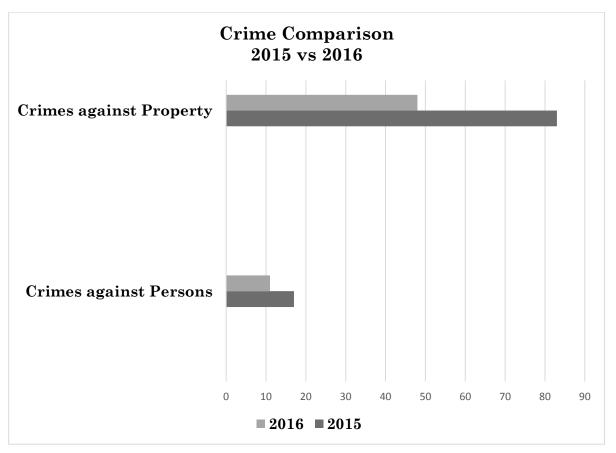
The Kennebunkport Police Department underwent significant change during 2016. The construction of a multifunctional space was completed in late fall which included locker rooms for male and female officers. Before anything could start, the wind turbine was removed from the middle of the parking lot. The addition to the front of the building allows the agency to handle developing situations that require secure space. The new space will also allow training classes to come to the area preventing long travel times and staffing issues. New modern lockers were installed in the locker rooms which allow officers to store uniforms and equipment preventing accidents and loss. We also took the step to replace and relocate the generator that runs our facility during power outages. I can tell you that having the generator previously inside and underneath my office when it occasionally backfired was interesting!

We were able to upgrade in-car computers and replace older operating systems. Internal air cards have proven to be more successful in staying connected to mobile towers and maintaining communication links with state systems. Uniforms were changed from older more expensive styles to a more practical duty-ready uniform. The change dropped the price of a full uniform by more than \$75.00.

The agency had a staffing change in 2016 as well. Rookie officer Daniel Place took a position with the Bangor Police Department. He was given a house in the Bangor area and had to make the move. He was a good officer, and we wish him well in his

new position. To fill the open position after a lengthy process, we hired veteran Officer Scott Slawson who was working in York as a full-time police officer. He not only had several years with York PD but also has experience with the Secret Service. He comes from a law enforcement family and has become a respected member of our agency.

Crime statistics show a marked drop in overall crime in 2016 compared to 2015. I can say we still see residents fall victim to the multitude of scams in the world. I urge each of you to think about what is being asked of you when a stranger calls and demands money. If they are asking you to go and purchase gift cards or send money via some service, it most likely is a scam. Call a trusted family member or the police department if you are unsure. NEVER give personal information over the phone. Ask for a phone number and call them back. Even then, confirm the number with resources available such as the Internet. A quick search on-line usually will reveal that the phone number is attached to a scam.



I want to thank the men and women of the agency that serve our great community. These dedicated men and women go far beyond normal protocols ensuring the community is safe and served with honor and integrity. We are only as good as the support we receive from other town staff and the citizens of Kennebunkport; for which, I am very thankful.

Craig A. Sanford, Chief of Police

## PUBLIC HEALTH AND NURSING SERVICE REPORT

The Kennebunkport Public Health Department is located at 101A Main Street, sharing the site with the Kennebunkport Police/Communications Departments. A nurse is in the office Monday—Friday, from 8:00-9:30 a.m. and from 1:00-2:00 p.m. Messages may be left on the nurses' answering machine by calling 967-4401. The on-call nurse monitors for messages on weekends and holidays. Any messages left after 4:00 p.m. will be returned the following morning.

Residents are encouraged to visit the nurses during office hours for blood pressure readings, blood sugar evaluations, dressing changes, treatments, and consultations. The office provides a variety of free resources and materials regarding disease prevention, health promotion/education, and community events.

The Public Health Department continues to actively promote programs that focus on improving the health and welfare of our community members. Our service provides skilled nursing care in residents' homes as well as at the Public Health Office. Coastal Rehab, Interim Health Care, and MaineHeath Care at Home assists our staff by providing Medicare and private insurance covered services such as occupational therapy, physical therapy, speech therapy, home health aides, and certified nursing assistants. The nurses made 1,454 home nursing visits and 196 health supervisory home visits. Residents made 287 office visits for treatment and 275 for consultations. We would like to remind residents that the Public Health Department has a free durable medical equipment loan closet. This closet is funded by the Health Council. Articles include wheelchairs, walkers, commodes, toilet risers, crutches, canes, and adaptive home equipment.

Eight Health Officer complaints were filed and responded to by the Public Health Director. All Health Officer complaints are directed to and investigated by your Public Health Administrator. State of Maine legislature mandates that each Health Officer completes a six-hour certification program as well as recertification courses yearly. This past year, Maine Public Health placed emphasis on training Health Officers regarding hoarding, well water safety, lead poisoning, obesity, and public/private nuisance complaints. In the event of an infectious disease outbreak, the Health Officer is required to work closely with Maine Public Health to report, monitor, and follow up on treatment and precautions to prevent the spread of the illness in the community. The Health Officer is responsible for distributing in the community the most current information regarding symptoms and treatment as well as the status of incident that adversely affect the public's health until there is no longer a danger to the community.

The Public Health Administrator administers the General Assistance Program, as well as the social service programs for Kennebunkport residents and guests. The status of this function can be found in the General Assistance report.

The Public Health Department continues to offer numerous outreach programs. Residents are encouraged to use our website as a resource. Amongst the information to be found are: drug awareness and rehabilitation facilities, senior resources, emergency preparedness, Alzheimer's programs, environmental health concerns, even links to hiking trails. The Public Health Department and Rite Aide Pharmacy offered a very successful Flu Vaccine community clinic. This past year, we continued to participate in the Million Hearts Campaign. We worked closely with KEMS to offer adult and child CPR and AED classes for the community as well as continued with our Heart Safe Community Program. Kennebunkport community of crochet and knitters made 45 preemie and new born baby hats for a February hospital nursery distribution as part of the Little Hats Big Hearts Project. The Public Health Department has developed a fall prevention program. We have created a fall prevention pamphlet with helpful tips and ideas along with resources needed to make your home safer from falls. Many things contribute to falling for example: medications, weakness, and clutter in the home. Contact us for help making your home safer to help prevent falls. We are working hard to help keep you in your homes safer and longer! "Home is the Comfiest place to be"-Winnie the Pooh.

On June 4, the Public Health Department and Nelson Analytical Lab/Kennebunk sponsored our annual Well Water Testing Day. The Public Health Department continues to offer this yearly event. The kits are free and there is a reduced fee for Kennebunkport residents. It is extremely important to have your well water tested every year for a dug well and every three years for an artesian well. There are over 1,000 households in Kennebunkport who rely on well water.

Residents are reminded not to discard unused prescription and over-the-counter medications in your household trash or sewer/septic systems. Please deposit your medications in the large green secured box located in the Police Department's lobby. Disposing medications in your septic or sewer system can adversely affect the systems efficiency as well as influence the status of our watersheds. **NO SYRINGES.** Those who are using sharps such as syringes to treat diabetes and various illnesses, please bring them to our office for disposal in our Hazardous Wastes container. The Kennebunkport Public Health and Police Department participated in the drug disposal project sponsored by the Maine Attorney General's Office.

The Kennebunkport Healthy Maine Beach team had a busy summer. An elevated enterococci bacteria advisory was posted 8 times, 4 of which were Precautionary Advisories. The Precautionary Advisory theory is that during and after a rainfall of over 1 inch in a 24-hour period, there is a greater chance of elevated bacteria counts due to the leaching of water from brooks and streams to the mouths of our rivers. The Advisory is in place for two tidal cycles after the rainfall is over. Our highest sample readings were on June 7. The Colony Beach sample result was 650 and the Proctor site sample result was 857. The EPA sets 104 bacteria in a teaspoon of water as the maximum limit for safe water contact.

The summer of 2016 dedicated water sampling testing team consisted of Linda and Steve Hanna, Paul Hogan, Alison and Seth Kenneway, Harvey Flashen, Bill Nixon, Lee McCurdy, Barbara and Dan Tarr, and Judy Barrett. The Portside Rotarians, local lobstermen, and volunteers from the Conservation Commission and Kennebunkport Conservation Trust conducted two huge beach/island clean-up days.

The Kennebunkport Health Council invites any resident of the Town who is interested in the health and social welfare of the community to join the volunteer board. Please contact the Public Health Department for meeting dates and times.

We wish to extend our appreciation to Dr. Willard Stitzell, D.O., the members of the Kennebunkport Health Council, the Healthy Maine Beach volunteers, and to all who have assisted us in our efforts to maintain a healthy community. We also wish to thank all of our patients' families and friends who remembered our office with memorial donations.

Judith A. Barrett, R.N., B.S. Alison Kenneway R.N. B.S.N.

# GENERAL ASSISTANCE REPORT

## **General Assistance Program**

The General Assistance Program is mandated by the State of Maine legislature. All recipients are responsible for meeting their own basic needs by any means available before applying for General Assistance. All eligible recipients are required to perform workfare; a failure to do so or falsifying information on an application results in an automatic disqualification of benefits for 120 days in any Maine community or township.

Seven General Assistance applications were requested. One application representing one resident was filed during July 1, 2015—June 30, 2016. No applicants qualified for the State of Maine General Assistance Program. The number of actual applications filed does not reflect the residents who requested an application and a meeting to discuss the process, then decided not to apply for this program mostly due to the budget review and accountability process. As Kennebunkport's GA Administrators, the focus continues to be assisting residents with finding resources that meet the escalating housing, food, and heating costs.

Kennebunkport passed the Department of Health and Human Services GA audit again this year.

During the winter of 2015–2016, the Kennebunkport Emergency Fuel Program provided for 33 emergency fuel deliveries of 100 gallons and assisted with avoiding 8 CMP disconnects. This program is funded by donations. Your generosity is assisting many families who would be struggling to keep warm. The Kennebunkport Emergency Fuel/Food Program has enabled us to dedicate all funds budgeted toward the State of Maine General Assistance Program to be allocated toward housing assistance. Affordable housing continues to be the major problem placing our families in crisis. It is currently a requirement for the majority of social service agencies to refer a client to the resident's General Assistance Administrator for a budget review prior to requesting assistance from their agency. It takes time to assist residents or a relative who needs guidance as to where to start through the changing options in both the private and governmental sectors.

Residents are encouraged to apply for the State of Maine Refundable Property Tax Fairness Credit. Kennebunkport offers to town residents the Kennebunkport Property Tax and Rental Refund Program. Residents must qualify for the State of Maine Rebate Program before applying for the Town of Kennebunkport's Program.

The Affordable Care Act continues to enable a number of our working residents to have medical coverage. Many for the first time in their adult lives.

York County is fortunate to have a free medical service that provides care for those without insurance.

York County Community Health Center 15 Oak Street previously the Nasson Campus Springvale, ME 490-6900 Hours: Mon./Wed./ Thurs. 8 AM—6PM Tues. 8 AM—7 PM Fri. 8 AM—5 PM This facility does accept clients who have insurance, MaineCare, or are uninsured.

# **Food Distribution**

The major concern as your General Assistance Administrators continues to be the number of families who are experiencing difficulty with providing meals for their household. This past year, the Community Outreach Services Program provided 56 food boxes. Many households utilize this program a number of times a month. One hundred forty-two food vouchers for fresh fruits, vegetables, meat, fish, and dairy were issued. Community Outreach voucher program expended \$6,421 to assist Kennebunkport residents. What is alarming is that of the 142 vouchers issued, we had 72 household requests with residents over 60 in need of food. To access this program, residents must contact the Public Health Department at 967-4401, Monday—Friday, before noon. Church Community Outreach also provided Kennebunkport residents in need with personal and household supplies. The Church Community Outreach Services offers a fresh produce/bakery goods distribution 9 AM, on Fridays, at Saint Martha's Church, Route One, Kennebunk. The number of Kennebunkport residents utilizing this weekly distribution is also increasing.

This past summer, the Church Community Outreach Services and Community Harvest volunteers provided a free summer lunch program for children who were eligible under the free or reduced school lunch program. When school is not in session, millions of children in our nation do not have access to three meals a day. This affects their physical and mental development. At this time, I would like to extend a special thank you to all who donate nonperishable food at the various collection sites, and to those who pick up the goods at grocery stores and bakeries and deliver them to our community food pantries, soup kitchens, and shelters. Thank you to: the stockers of shelves, the packers of boxes, the drivers who deliver the food boxes to our office, and the special needs shoppers. Thank you to the Plant-A-Row volunteers who are out in the fields gleaning fruits and vegetables, and to the home gardeners and farmers who dedicate part of their harvest to feed our neighbors. Thank you to those who took time out of their busy holidays to shop, pack, and deliver holiday dinners. And, last but not least, the Kennebunkport Health Council for sponsoring Stuff the Bus on both Election Days. Kennebunkport residents filled the pantry shelves and corridors. Residents purchased 28 backpacks and filled them with school supplies for the Stuff the Backpack project.

Secret Santa provided Christmas gifts for 9 Kennebunkport children. Fifty-two holiday dinners were delivered. There was no Salvation Army activity this past year. Six seniors received special holiday gift bags from the Senior Center at Lower Village. The Sea Coast Garden Club provided 15 boxwood trees for our seniors.

We still collect used cell phones for Shelter Alliance to assist Caring Unlimited. Please leave them at our door, and we will be sure to pass them along to the appropriate agency.

#### **General Assistance Administrators**

York County General Assistance Administrators continue to meet with various federal, state, and private sector representatives to review methods of funding and alternative resources to meet community residents' basic needs. General Assistance Administrators are also required to attend the Department of Human Service classes to keep current with new legislation.

#### **Thank Yous**

A special note of thanks is extended to the Church Community Outreach Services, Community Harvest, Kennebunkport Health Council, Wildwood Fire Company's Ladies Auxiliary, Church on the Cape, He Cares Ministry, Village Baptist Church, Advent Christian Church, Secret Santa, Seacoast Garden Club, American Legion Auxiliary, Eastern Star, Portside Rotary, the Kennebunkport Village, and Goose Rocks Beach volunteer fire members. We would also like to thank those in our community who donate their time and resources to help our neighbors in need.

Any resident of Kennebunkport, who is in need of assistance to meet a basic need, or who has any questions concerning federal, state, or county programs is encouraged to call the Health Office at 967-4401.

Judith A. Barrett, R.N., B.S. Alison Kenneway, R.N., B.S.N.

#### PUBLIC WORKS DEPARTMENT REPORT

The winter of early 2016 had little in the way of heavy snow. The storms we had were typically snow mixing with rain events. Our public works crew worked hard to clean these storms up quickly and prevent ice build-up on town roads. The lighter winter weather allowed the crew to get a start on spring cleanup and our roadwork. As soon as the frost was out of the ground, the public works crew started on constructing a road base for a new paved shoulder on New Biddeford Road. Along with the shoulder work, we replaced or extended cross culverts for drainage improvements. The new widened shoulder was paved in early May ahead of our Memorial Day deadline.

In the spring, the public works crew installed a new cash machine and protective canopy at the Dock Square restrooms for improved parking lot operations. This helped reduce parking lot ticket payment time and saw less parking lot backups during peak hours. In addition to preparing the flower beds at the Dock Square Monument with new compost, the crew planted perennial flowers at Cape Porpoise Square and at the Mills Road traffic islands leading to Goose Rocks Beach. We worked with the Goose Rocks Beach Committee on consolidating and installing new signage at beach entrances. The crew installed two new memorial benches on Parsons Way and replaced an old memorial bench at Government Wharf. Crew members cut and waterproofed the cedar slats and installed base material prior to placing the memorial benches.

On Ocean Avenue, public works joined with the Kennebunk, Kennebunkport, and Wells Water District (KKWWD) to extend the water main through Ocean Avenue to Turbats Creek. After KKWWD completed their water main work, the Town reconstructed and base paved Ocean Avenue with new paved shoulders from Walkers Point to Turbats Creek Road. Langsford Road and Ward Road were top coat paved in Cape Porpoise. Goose Rocks Road was paved and shouldered from Guinea Road to Log Cabin Road. Northwood Drive and Stonewood Lane were paved with a maintenance overlay. The overlay paving work will extend the lifecycle of these streets by many years.

Public works continued reconstruction of North Street between River Road and Maine Street. We stabilized the west side of the road with a new granite curb that allowed for good drainage between the 30 North Street parking lot and Mill Lane. Public works along with Dirigo Slipform installed new drainage, a granite retaining wall, and a concrete curb from Tombs Hill Cemetery to River Road. Dayton Sand and Gravel reclaimed the road back to base material with public works maintaining the road grade by removing excess reclaim material. Ciment Québec added dry cement to the base material from the Tombs Hill Cemetery to River Road due to a substantial clay subgrade under the road base. The road was base paved followed by public works and Dirigo Slipform installing new curb and sidewalk from Maine Street to the 30 North Street parking lot. We plan on reconstructing the section of North Street adjacent to the Olde Port Village subdivision following utility work scheduled for 2017.

Public works and the police department worked together on the site improvements as part of the police department emergency management expansion. We continue to work with the parks and recreation department to help maintain town parks and fields. We utilized compost from the wastewater department to screen loam for town road projects. Public works continued our joint crack sealing program with the Town of Arundel. We did joint projects with the Town of Kennebunk where we rented a screener for processing gravel from excess reclaim trucked from road projects in each town while Kennebunk supplied a grader and operator to work on our gravel roads.

In late November, public works and Kennebunk Light and Power cut and set the Dock Square Christmas tree for the Kennebunkport Business Association's annual Prelude celebration. Thank you to Kennebunk Light and Power along with the Prelude volunteers for all the work done preparing Dock Square and Cape Porpoise Square for the tree lighting and other Prelude activities.

## Town Mechanic

Bob Pappas worked with the police department on preventive maintenance and service for the police department fleet. In addition, the police department scooter and ATV, which had been stored for several years, were serviced and repaired to running condition for auction. Fire trucks from various stations were serviced for oil and fluid changes. The brakes on the Cape Porpoise Fire Station ladder truck were replaced. The fire department water rescue trailer was rebuilt. Small equipment from all town departments, including snow blowers, mowers, and chainsaws were serviced and ready for summer and winter operation.

Bob is also the assistant harbormaster in Cape Porpoise. Assistance was made in repairing the harbormaster boat, bait shed freezer, and Cape Porpoise Pier hoist system. He assisted the Cape Porpoise harbormaster in the Cape Porpoise Pier float replacement project and in setting the new aluminum ramp to the floats.

New 1-ton plow trucks were purchased for the public works and wastewater departments. A new, single-axle plow truck was purchased for the public works department.

At public works, our major project was a rehabilitation of our tandem-axle plow truck. The truck body was sandblasted for rust removal and the body painted. Bushings were replaced in the rear suspension; brake drums and wheels were replaced; and the transmission flushed and serviced. On our sidewalk tractor/roadside mower, the water pump, front differential, and radiator were replaced. New springs with added capacity were installed on all single-axle plow trucks. All repair work will extend the service life of town equipment and raise the resale value of equipment when replaced in our capital equipment program.

Bob utilized town equipment to remove a dead whale from Goose Rocks Beach on a hot, summer day. He loaded the whale into a town dump truck and drove the whale to a Gorham compost operation for disposal. All in a day's work for the town mechanic.

Michael Claus, Director of Public Works

### **REGISTRAR OF VOTERS**

We saw many changes to our voter registration list in 2016 due to the presidential election in November. Most of the changes were because people moved into or out of town. These changes occur throughout the year so it can be difficult to say exactly how many registered voters we have on any given day; however, as of the day of this report, the total registered voters is as follows:

- 863 Democratic
- 923 Republican
- 67 Green Independent
- 8 Libertarian
- <u>919</u> Unenrolled Voters

#### 2,780 - Total Registered Voters

I would like to thank Audrey Williamson, Becky Nolette, and Barbara Barwise, my Deputy Registrars of Voters. I could not have processed all of the requested changes that the November election brought without their help.

If you have any questions about the election process, voting, or registering to vote, please call me at 967-1610. Otherwise, don't forget to exercise your right to vote!

Tracey O'Roak, Registrar of Voters

#### TOWN CLERK REPORT

My first year as your Town Clerk has been full of warm welcomes and new experiences. Thank you to all of you who have stopped by to introduce yourselves and make me feel right at home. I truly appreciate the opportunity to serve this wonderful community, and I look forward to many years ahead as your Town Clerk.

Although we are a small office, I believe that there is always room for growth and improvement. With that in mind, we have started using a new software program for our dog licenses. It will save time when our residents come in to register their dogs as well as give them an actual license to take home for their records. I look forward to finding other new ways to let technology improve our daily functions.

A huge thank you to Audrey Williamson, Becky Nolette and Rose Wills for helping to make my transition seamless. Their support and knowledge of the office have been invaluable. Customer service remains the number one priority in our office, and they work very hard to offer exceptional service to everyone who walks through the door.

The following is a brief summary of the 2016 town meetings and elections:

## March 29, 2016– Special Election

There was a special election held to fill the office of State Senator after the resignation of Senator David Dutremble. There were 521 ballots cast either in person or by absentee ballot, with Susan Deschambault elected by a margin of 50 votes.

## May 17, 2016–R.S.U. #21 District Budget Meeting

We vote on the school budget in a two-step process as required by the school consolidation law. The first step is to vote on the various segments of the budget at a district-wide meeting of Kennebunk, Kennebunkport, and Arundel voters. The meeting was held at Kennebunk High School at 7:00 PM for the purpose of approving the 2016/2017 school budget. The total budget proposed was \$43,043,706. After some discussion, all the articles were approved as written in the warrant.

## June 14, 2016-R.S.U. #21 Budget Validation and Bond Referendum Election

The second part of the school budget process is the budget validation election. Kennebunkport, Kennebunk and Arundel each held elections at our own town polling places to approve the budget that was adopted at the above district budget meeting. In Kennebunkport, there were 712 ballots cast either in person or by absentee ballot. The budget passed here as well as in all three towns combined.

## June 14, 2016–Annual Town Meeting

The first half of our Annual Town Meeting is a secret ballot vote to elect our town officials and to vote on any referendum questions that the Selectmen propose. This year, there were two Selectmen seats and one R.S.U. #21 Director seat. Patrick Briggs and Sheila Matthews-Bull ran unopposed for the two seats on the Board of

Selectmen, each with a term of three years. Constance Crandall and Maegan Lovejoy ran for the R.S.U. #21 Director's seat, with Maegan Lovejoy elected to a three-year term by a margin of 264 votes. There were 712 votes cast either in person or by absentee ballot.

## June 14, 2016–State Primary Election

The state primary election allowed those enrolled in a qualified political party to vote for their candidates to appear on the November ballot. The offices to be filled this year were Representative to Congress (District 1), State Senator (District 32), Representative to the Legislature (District 9), and York County Register of Probate. There were 278 Republican, 327 Democratic, and 0 Green Independent ballots cast for a total of 605 voters participating.

## June 18, 2016–Continuation of Annual Town Meeting

On Saturday morning, at 8:00 a.m., at the Village Fire Station, voters reconvened to vote on the 2016–2017 Town budget. The article that drew the most interest was one that was amended by a member of the Budget Board to reduce the funding for the Senior Center from \$2,500 to \$1,500. Several residents spoke against the reduction because of the life sustaining services that the organization provides to the people who use it. Some Budget Board members spoke in favor of the reduction because they felt that Kennebunkport is paying more than its fair share, and it is not the best use of tax dollars. After discussion, the vote to amend the article to reduce the funding to the Senior Center failed, and the article was approved as originally proposed. All other articles were approved as written in the Warrant.

#### November 8, 2016–Special Town Meeting

For this election, the Town ballot had two questions. The first question was an ordinance change to the Land Use Ordinance regarding roomers. The second question was whether KK&WWD should add fluoride to the public water supply. This question was voted in the Towns of Kennebunkport, Kennebunk, Wells, Biddeford, York, Ogunquit, and Arundel. This day saw 2,502 voters casting ballots either in person or by absentee ballots. The voters passed the amendment to the Land Use Ordinance regarding roomers by a vote of 1,266–1,068. The question regarding adding fluoride to the public water supply failed with a vote of 1,679–792. All seven towns collectively voted to remove fluoride from the public water supply.

## November 8, 2016–State of Maine Referendum Election

I do not think that I could have asked for a more exciting election for my first as your Town Clerk! Between the vote for President of the United States and the six referendum questions, it was a very busy election season. We had 2,532 votes cast with 1,109 of those absentee. For a small office of three, that made for two incredibly busy months. Although Donald Trump won the Electoral College, Hillary Clinton had more votes in Kennebunkport (1,356-910). Voted into office were Chellie Pingree as Representative to Congress; Susan Deschambault as State Senator; H. Stedman Seavey as Representative to Legislature; Bryan Chabot as York County Judge of Probate; and Carol Lovejoy as York County Register of Probate. Two of the referendum questions led to some contentious results. Question 1 (Legalization of Marijuana) and Question 2 (3% tax on income above \$200,000) both came within ½% in the statewide vote. Both groups requested a statewide recount, but Question 2 proponents withdrew before the process began. Question 1 proceeded; however, they conceded after 30% of the precincts had been recounted with no change in the result. Locally, all of the referendum and bond questions passed with the exception of Question 2 which failed by 206 votes. Question 1 narrowly passed locally by 76 votes.

Finally, I want to thank Wayne Adams and Christian Barner who served as our Town Meeting Moderators and Claire Julian, who served as Warden for our elections. They put in very long hours on election days and kept the polling place compliant with all of the election laws. I also want to thank all of my ballot clerks. This year, Ann Adams, Lillian Bartlett, Barbara Barwise, Pierre Boulanger, Anne Marie Briggs, Helen Conaty, Jean Conaty, Doug Dicey, Jan Dicey, Dave Doubleday, Mette Eglinton, Lisanne James, Ki Leffler, Mary McLauglin, Barry Nolette, Scott Nolette, and Gillet Page all gave up their time to work at the polls. They are loyal and dedicated citizens of the Town and we owe them a debt of gratitude for their service on election days. Lastly, I want to thank David Powell who provided the sound and video at our open town meeting. Since I am not a technology wiz, his expertise was invaluable.

And now the statistics for 2016 . . . We issued 98 marriage licenses, 623 certified copies of vital records, and 21 burial permits. There were 43 recorded deaths and 22 recorded births, of which 13 were boys and 9 were girls. We issued 830 dog licenses, 28 annual and 58 daily liquor licenses, 15 special amusement permits, 61 victualers licenses, 22 special event permits, 8 nonresident recreational clam licenses, 75 resident recreational clam licenses, 2 trolley permits, 2 horse-drawn carriage permits, and many hunting and fishing licenses. We also processed thousands of Dock Square parking lot vouchers and hundreds of Goose Rocks Beach parking stickers. In addition, we also processed over 7,000 tax payments, registered thousands of cars as well as 484 boats, 76 snowmobiles, and 38 ATVs, not to mention the constant stream of questions we answer and the miscellaneous tasks we do on a daily basis.

Please feel free to call me Monday–Friday, 8 a.m. to 4:30 p.m. with your questions or concerns at 967-1610.

Tracey O'Roak, Town Clerk

#### **RECORDED DEATHS-2016**

#### DATE DECEASED AGE 03 **Frances Waterhouse Shaw** 99 January 05Janice M. Howard 90 09 Ellsworth Lewis Bridges, Jr. 81 7217Susan Rae Gagne 22Ellen Louise Doubleday 83 24**Cindy Elaine Donovan** 57February Anne D. Zeddis 06 91 12Heather McBeth Johnston 5915Jeannine Yvonne Pappas 9415John J. Lehane 80 March Ross B. Anderson 03 82 11 Rheta May Chenard 77Carolyn Helen Whelpley 2179 April 09 **Clarence Thomas Nelson** 89 27George Robert Geverhahn 72May 04 Louise Ann Durrell 4907Willem Ferdinand Nieuwkerk 91 Yvonne B. Archer 1297 John Seward Eldridge, Jr. 1489 19 Earl Bennett Murray, Jr. 85 20Eileen M. Miller 90 June Eugene Ralph McCarthy 7405Neal D. Sanders. Jr. 1381 28Ronald John McCarthy 70July 03 Lyman Alexander Page 84 13 James Henry Alwin, III 61 14 Vincent J. Amato 69 30 Margarete K.M. Driver 7808 Marjorie Jean Steltzer 86 August 08 Dylan C. Bowdoin 2412Lewis B. Clough 85 26Helen Jennie Wildes 90 Dana R. Campbell 30 86 September 02Nancy Parkhurst Kling 7102Gordon Conrad Wolfram 7605Marjorie D. Middleton 91Marjorie L. Moore 90 0530 Sara Hasting Foehl 79October 11 Robbin A. Irish 5315Daniel Longley Philbrick, Sr. 752578**Carl Douglas Browning** November 12 Virginia Mary Flynn 102December 05Michael Hedley Austin 62

## WASTEWATER DEPARTMENT REPORT

In 2016, the wastewater department developed plans with Wright Pierce Engineering to replace the Green Street and Chicks Creek pump stations. We plan to complete those projects in 2017 with approved bond funding. We hope to have cost savings on our bond funds by managing contracts to replace the roofs on the clarifiers, replace the four aeration tank blowers, the three influent and effluent pumps and our emergency generator system.

We have continued our annual grinder pump replacement work with our wastewater crew replacing 12 grinder pumps. We purchased a new 1-ton dual, rear-wheel, pickup truck with a plow to attend to summer and winter maintenance operations. The Board of Selectman voted to retain the flat-rate billing method that we are currently using.

In 2016, the wastewater treatment plant processed a total of 108,266,000 gallons of wastewater. The wastewater treatment process generated a total of 1,423,000 gallons of biosolids that was turned into 1,350 yards of compost.

Just for comparison, here are the numbers for the past three years:	

Year	Gallons Treated	Gallons of Biosolids Produced	Yards of Compost Produced
2016	108,266,000	1,423,000	1,350
2015	102,110,000	1,741,950	1,978
2014	117,212,000	1,401,000	1,236
2013	113,875,000	1,319,970	1,348



Allan K. Moir, Wastewater Superintendent

### THE BEACH ADVISORY COMMITTEE REPORT



And then there was the day the moose swam ashore!

2016 marked the fourth year of stewardship of Goose Rocks Beach by the Town and Beach Advisory Committee (BAC) pursuant to the Beach Use Agreement and Ordinance (adopted in the summer of 2012). This year, the Beach Advisory Committee held six public meetings throughout the year. Summer meetings were held close to the beach at the Goose Rocks Beach Fire Station to provide easy access for all to attend. Newsletters and meeting announcements were distributed via email to over 500 recipients. Minutes of meetings are published on the Kennebunkport Town website. Regular postings to the Friends of Goose Rocks Beach Facebook page enable all interested to keep track of and enjoy our beautiful beach with its events and news.

The new year of 2016 brought a review of signage at Goose Rocks Beach with an eye toward consolidation and making the message clearer. Information regarding dogs, parking, drone use, trash, and Piping Plover areas were included; and signs were placed along the beach at appropriate locations. The signs were ready and in place by Memorial Day.



Work was done to improve beach signs.

Spring elections were held and the BAC said a heartfelt thank you to Town Manager Laurie Smith and committee members: Meg Barry, Katie Nixon, and Paul Hogan whose hard work had been instrumental in getting this committee off the ground as their terms expired. We welcomed new members Bill Nixon, John Gorny, Kate Burke and Joanne Gustin. The committee unanimously voted to affirm that it will maintain the following subcommittees: Communications/Joanne Gustin, chair; Natural Resources/Bill Nixon, chair; and Traffic Safety/Richard Driver, chair.

On June 4, another very successful beach cleanup day was held. Significant progress was made in ridding Goose Rocks Beach of a winter and spring's worth of refuse. It was a day of beach beautification that also made a difference in the safety of wildlife and beachgoers alike. All volunteer driven, and neighbor meeting neighbor for a good cause.

Funding was provided for the hiring of an intern to focus on Piping Plover protection, monitoring, and education. This was a 20-hour a week position. Natalie Underwood won the job and worked at Goose Rocks Beach closely with Maine Fisheries and Wildlife and the Maine Audubon Society. Monthly reports on our endangered Plovers were delivered to the BAC. There were ups and downs for the Plovers, but at the end of the season the news was far more positive than negative.

With a nod toward providing public education, the BAC hosted two informational presentations during the summer. In July, guest speakers from the Marine Mammals of Maine joined our meeting and helped us understand their history and mission. They have been instrumental in several seal rescues on Goose Rocks Beach this year. Attendance for this educational meeting filled every chair. Always looking for volunteers, please visit their website to see where you can help out: www.mmone.org.

In August, our feature educational presentation was 21<sup>st</sup> Century Landscape and Lawn Alternatives on "How to Avoid the 'Linoleum Syndrome' and Attract Pollinators and Birds." Tricks of the trade to help us achieve a more environmentally friendly yard were presented to a standing-room only crowd. They showed that natural is better for the environment, animals, birds, and even us.

We were very pleased to receive a report in September highlighting the results of the 2016 water testing initiative spanning 14 Tuesdays from June through September. During this timeframe, water samples were taken from two local beaches (Colony and three locations at Goose Rocks Beach) and out of 56 samples, only 8 showed an exceedance of enterococci, a result that conforms with other programs at beaches around the globe.

As we close out 2016, the Goose Rocks Beach Advisory Committee thanks everyon for their support and looks forward to 2017.

Data	TOWN	Beach	Pairs	Nest Attempts	Fledglings
ling	Ogunquit	Ogunquit	7	7	13
2016 Piping Plover Nesting Data	Wells	Moody Wells Drakes Isi. Laudholm	1 **	17	3 17 4
OVE	Kennebunk	All Beaches	7	7	15
ing Pl	Kennebunkpt.	Marshall Pt. Goose Rocks	1* 6	2 7	0 8
l 6 Pip	Biddeford	Fortunes Rocks Hattie's Hills	2 0 2	4 0 2	3 0 1
20	Saco	Ferry Goosefare Brook	1 **	I O	2 0
	Old Orchard Beach	Ocean Park Old Orchard	1 9	1	0 8
	Scarborough	Pine Point Western/Ferry Scrb. St. Park Higgins	4 3** 1 2	4 3 2 5	I 2 0 7
	Cape Eliz.	Ram Island Crescent State Park	1	2 2	1 0
	Phippsburg	Hermit Isl. Seawall Popham State Park Hunnewell	0 7 4 0	0 10 10	0 11 5 0
	Georgetown	Indian Point Reid State Park	0	0 1	0 0
	Totals		66	90	101

2016 Piping Plover Nesting Data from Maine Audubon

Beach Advisory Committee Members

Richard Driver, Chair Bill Nixon, Vice-Chair Kate Bauer Burke, Secretary Joanne Gustin John Gorny Sheila Matthews-Bull D. Michael Weston

#### **BUDGET BOARD REPORT**

The Budget Board is again pleased to submit its report to the citizens of Kennebunkport. As in previous years, we continue to have an excellent rapport and communication with the Board of Selectmen. We will meet with the Selectmen in joint session as the budget is presented by the Town Manager and department heads. We will listen carefully to the various presentations and the justification for their requests. We will request clarification when needed in order to make the budget requests and processes as transparent as possible. We will then meet as a separate board with the Town Manager and department heads, and review carefully every budget request that has been made. We will then make the Budget Board's recommendations.

As in previous years, the Budget Board will request that the administrative recommendations, the Board of Selectmen's recommendations, and the Budget Board's recommendations be printed in each article and be reported in the town meeting warrant.

The Budget Board feels that the process continues to be done in keeping with the democratic processes that have long been a custom and tradition of Maine and New England.

The Budget Board expresses it appreciation to all town employees, the department heads, the Town Manager, and the Board of Selectmen for their cooperation, assistance, and dedication to our community.

#### Budget Board Members

Leo Martin, Chair	Adam Burnett	David Betses	David James
Grace Adams, Sec.	Barbara Barwise	Douglas Dicey	Kathryn Leffler
Theodore Baker	Dan Beard	Dawn Morse	Michelle Powell

#### **CEMETERY COMMITTEE REPORT**

Like many committees in town, the Cemetery Committee is a group of volunteers. We work together to document, research, and help maintain the more than 70 cemeteries in town. Springtime is when we generally get out in to the cemeteries to do clean up, try to find graveyards we haven't all seen, note what tree work needs to be done, etc. If you are interested in joining us, just let one of us know or contact us through the town hall.

This year, we were made aware of three headstones off of Paddy Creek we did not know existed. Many years ago, Clarie Nickerson, along with other volunteers, researched and documented all the graveyards in town that she was aware of. The book she compiled is now at the Kennebunkport Historical Society where anyone can access it. However, since then, we have found some new burial grounds and unfortunately can't find some that she documented. They have been lost because Clarie's directions can't be followed due to changes in the landscape. One of our committee members is working on getting all of the cemetery data onto a spreadsheet so that all of our information will be more easily accessed. This will be extremely helpful when someone is trying to find a specific person who is buried in Kennebunkport.

We have updated our map of where cemeteries are located in town, combining the map that Clarie Nickerson made, the map that Jim Steele made, and more recently found cemeteries.

We fielded a number of calls from people who were looking for where some of their relatives might be buried.

There are not a lot of rules concerning cemeteries. However, one rule the townspeople should be aware of is that the ground cannot be disturbed within 25 feet of a cemetery. The reason for this is that sometimes people were buried outside the cemetery. Many times no markers remain, so this is to safeguard the graves in case there are any outside the boundary. The Cemetery Committee worked with the Town this year to be sure this rule was being followed by a new development that was close to a cemetery off of Bufflehead Lane.

Continuing this year is the clean up and tree work on cemeteries. As always, each year, we try to replace or repair headstones that have been damaged or become unreadable.

Some large dead locust trees will be removed from the North Street Cemetery (Bass Cove) under the guidance of Steve Bryant. Jim Burrows continues to care for our larger cemeteries in town. That is why they look beautiful all seasons of the year.

Thank you to the homeowners who care for the cemeteries situated on their land. Thank you to the generous volunteers who give of their time to care for the hidden, forgotten, and out of the way cemeteries. As always, thank you to the American Legion for placing flags on our veteran's headstones every year.

**Cemetery Committee Members** 

Ruth Fernandez, Chair Lynda Bryan Greg Pargellis Ann Sanders **Rita Schlegel** 

# CONSERVATION COMMISSION REPORT



In 2016, the Kennebunkport Conservation Commission continued its ongoing stewardship of protecting our town's natural resources.

In conjunction with the Lawns for Lobsters program, the Commission focused on the issue of whether to adopt an ordinance regarding the use of pesticides and fertilizers on privately owned land.

Discussions at our meetings included the feasibility of implementing this ordinance which would require a town vote. An ordinance would also need participation by the code enforcement department to ensure that the ordinance was enforced. The commission contacted other towns with or contemplating a pesticide ordinance and learned that enforcement is a complex process. It is a three phase issue that includes homeowners, pesticide applicators, and town enforcement.

A commission member attended a meeting of a group of licensed pesticide applicators to discuss how to address a solution without adopting an ordinance. The State of Maine recommends an Integrated Pest Management (IPM) approach utilizing best management practices for the application of pesticides and fertilizers; however, the State has not moved this recommendation into a mandated regulation. The applicators at this meeting supported the IPM approach. An issue is that the applicators doing work in Kennebunkport may not come from this town, and it is not clear if those applicators support and follow the IPM approach. Documentation for IPM can be found at www.state.me.us/agriculture/pesticides/.

The Commission also learned that the Kennebunk Conservation Commission was considering a pesticide ordinance. A member of our commission attended a Kennebunk Conservation Commission meeting. Several members of the pesticide usage group mentioned above were also invited to the meeting. A productive discussion was held regarding the IPM methodology, the advantages and disadvantages of an ordinance, and the issues regarding enforcement. Our commission is monitoring the efficacy of the recently implemented Ogunquit and South Portland pesticide ordinances. The City of Portland is currently pursuing a pesticide ordinance which we are also monitoring.

In addition to pesticide usage, our commission also supports best management practices for fertilizer usage. Fertilizer runoff is one of the leading causes of algae blooms in waters such as Cape Porpoise Harbor. Fertilizer runoff is further documented by Friends of Casco Bay at <u>www.cascobay.org/bayscaping</u>.

While other town pesticide and fertilizer ordinances are reviewed and monitored, we are continuing with the educational outreach programs for homeowners by focusing on lawn care methodology which is outlined on the Conservation Commission website. Additional information can be found at <u>www.beyondpesticides.org</u>.

Publicity for the solar EV charging station at the North Street Fire Station was addressed and a larger sign was approved and installed as noted in the photograph.

At the November polls, our commission maintained a table for information as well as to search for new members. It is encouraging to know that many citizens have expressed an interest in the Conservation Commission membership. This additional membership will help the Commission pursue and achieve more projects which will help to protect our town's natural resources.

Kennebunkport Conservation Commission Members

Carol Laboissonniere, Chair Deborah Bauman Sarah Lachance Alice Finnegan

#### GOVERNMENT WHARF COMMITTEE REPORT

With the passing of 2016, the Government Wharf Committee sadly saw the passing of two of its former members and longtime fishermen Byron Swett and Mike Austin. The past year will also be the last full year of the wharf looking as it does; as 2017 will bring a facelift to the wharf after the long-awaited revitalization project gets underway and moves forward starting December of 2017. In the meantime, the group of fishermen that call Government Wharf home will continue to maintain the building and wharf in the spring and as the year rolls on. The overhaul will leave us with an updated wharf, bait building, working floats, and an overall updated facility for years to come.

The Maine lobster industry continues to thrive with 2016 being a record-setting year statewide as well as here in Southern Maine for our fishermen of Government Wharf. The Maine lobster industry continues to grow leaving it as a major player in the Maine economy. The lobster industry continues to produce nearly one billion dollars into the Maine economy, making it vital to the fishermen and the State's survival.

The past year's weather was ideal with no major storms to speak of ravishing our local coast and leaving little gear on our local coastline. After a large cleanup in the spring of 2016, there is no scheduled cleanup for spring of 2017 at this time. However, if you have questions or concerns or see gear washed up on the coast or on your property, please feel free to contact the Kennebunk/Kennebunkport Harbormaster or the Maine Marine Resources to have proper action taken to get it removed.

In the spring, the fishermen of Government Wharf will do our spring maintenance and cleanup to ready the wharf for this year's upcoming season to maintain a safe working environment. Once again, we thank you all for your continued support of our local fishing fleet.

Government Wharf Committee Members

Chris Welch, Chair Jeff Davis Ron Francour Thomas Mansfield

## **GROWTH PLANNING COMMITTEE REPORT**

This past year, the Growth Planning Committee (GPC) continued to focus on developing strategies to improve housing opportunities in Kennebunkport in support of goals outlined in the Town's Comprehensive Plan. The objectives of our work were to increase the availability of housing within Kennebunkport that would be affordable to those that work or volunteer in our town and to help maintain the affordability of housing for those who currently live here. The rising value of homes in Kennebunkport has made these objectives very difficult.

In November 2016, the warrant article for the revision of Article 7.14 "Roomers" of the Land Use Ordinance was approved by the voters. The changes updated the original ordinance with important life safety aspects. It added a requirement that the residence be owner occupied during the rental period. The applicability of the ordinance was also opened to all zones in the Town without limitation to the year the home was built.

The objective of the revisions is to increase the availability of rooms within owneroccupied homes for rent to working adults, university students, visitors, or others while minimizing the impact on the local neighborhoods. Additionally, the ordinance change provides an opportunity for residents to utilize what may be their greatest asset to generate income to support their needs.

In September 2016, a charrette was held under the guidance of the Workforce Housing Coalition of the Greater Seacoast. This nonprofit organization provides technical assistance to towns in southern Maine and New Hampshire to generate ideas for the development of more affordable housing. For our charrette, they gathered professional volunteers, both locally and from away, who were skilled in land use planning, financial services, housing design, and other important areas to help our community envision what workforce housing opportunities may look like within our town.

The GPC believed that utilizing real properties within our town and applying our existing land use ordinances would be beneficial to learning what changes may be needed to achieve diverse housing opportunities. After a difficult start, the charrette did present some interesting ideas and challenges to overcome in order to achieve more affordable housing in Kennebunkport. The final report is due shortly and will be available for all interested residents to review.

These two projects identified an opportunity for our committee to improve our outreach to all of you. Although our meetings are open to the public, the meetings are also televised for viewing on the public access channel, and the Town's website provides information on the Committee. It is apparent that many townspeople are not aware of our work. This unfortunately led to very strong concerns about the motives behind the changes to the "Roomers" Ordinance and to the purpose of the charrette.

The Committee recently discussed this topic and will work this year to improve our outreach to all the townspeople. I encourage each of you to spend one or more evenings with us, either in person or via television, and share your thoughts on our work. If at home, please use the link on our webpage to ask us a question that is important to you.

I would like to thank each of the members of the Growth Planning Committee for their service this past year. We did not always agree on every point, but the discussion was always respectful and the results were always better for the effort. I would like to thank Werner Gilliam for his continued leadership in supporting our committee's work and keeping us always marching forward.

In closing, I would like to take a moment to acknowledge the passing of GPC member George Geyerhahn, who I unfortunately only knew for a short time. He was a gentleman with a kind and thoughtful spirit.

Daniel Saunders, Chair

## 2016 GPC MEMBERS

James W. Fitzgerald, Jr., Vice-Chair Barbara Barwise, Secretary Adam Burnett George Geyerhahn Paul Hogan James McMann Werner D. Gilliam, CFM Town Rep.

#### KENNEBUNK RIVER COMMITTEE REPORT

The Kennebunk River Committee continues to monitor activities relative to safety and the condition of the Kennebunk River in efforts to retain its viability and importance to the Kennebunks.

The river dredging at the Arundel Yacht Club, Yachtsman, and Government Wharf was completed over the 2015–2016 winter. Due to severe weather/sea conditions over the 2014–2015 winter, the dredging was delayed until late fall of 2015. Dredging was also completed at the new marina, DiMillo's Marina (Old Reid's Marina). The Committee approved a dock reconfiguration at DiMillo's Marina.

The *Spirit of Massachusetts* schooner was officially classified by the United States Coast Guard as a C-ROD (Craft Routinely Operated Dockside). The *Spirit* officially opened as a floating restaurant in the spring of 2016.

After receiving detailed information regarding the proposed Lanigan Bridge construction and under clearance during flood conditions and MHHW (Mean Higher High Water), the Committee concluded the following and sent this letter to both towns and MaineDOT:

With the ever-increasing traffic on the river (power vessels, sail vessels, jet skis, paddleboarders, kayaks, and canoes), <u>the Kennebunk River Committee's main</u> <u>objective is for safe, unimpeded passage on the river and has safety concerns with the proposed project:</u>

- 1) The proposed under clearance of the bridge has the same inadequate clearance as the existing bridge. At normal high tides Mean High Water (MHW), there is only a 2 ft. under clearance which creates a dangerous situation for nonmotorized vessels trying to navigate up or down the river. With a changing tide during MHW conditions, nonmotorized vessels have no means of stopping and can be lodged under the bridge and create a rescue situation. There have been reports of rescues at or under the bridge during tide cycles. At prime high tides (MHHW) and flood conditions, navigating under the bridge is impossible. This inadequate under clearance will prevent rescues on the river during MHW and flood conditions.
- 2) The proposed under clearance of the bridge has the same inadequate clearance as the existing bridge. At prime high tides (MHHW) and flood conditions, the bottom of the bridge is under water. It is likely these conditions will happen more often in the next 100 years. Building a "100-year bridge" with it's under structure exposed to rushing water and collisions of surface debris is not the preferred approach on most MDOT projects. An increase of 2 ft. of under clearance would help to insure the longevity of this structure.

The Committee recommended the following:

- 1) A minimum under clearance of 4 ft. at MHHW. This allows safe, full access at MHHW for rescue vessels, kayaks, canoes, and paddleboards and keeps the entire river (north and south of the bridge) open for continued use during most tide phases.
- 2) The Committee believes the entire river open during most tide cycles will help alleviate the ever-increasing vessel congestion on the river below (south of) the bridge. This would be a great opportunity for existing businesses on the river to encourage patrons to use nonmotorized vessels above (north of) the bridge and away from the designated and federal channels south of the bridge.
- 3) Both towns reconsider the bridge construction and follow the Comprehensive Plans.

Although the Committee's concerns and recommendations were heard, the under clearance cannot be changed. MaineDOT sent the River Committee a letter stating in order to raise the under clearance, the cost of the bridge would be greatly increased, the angle of the arch would not meet ADA regulations, and some businesses entrances could be impacted.

The Committee sent another letter to both towns and Leanne Timberlake at Maine DOT strongly recommending that handrails are added to the bridge on both north and south faces of the new bridge. These handrails will give nonmotorized vessels a way to gain control and save themselves from a dangerous situation especially during flood conditions and MHHW.

The Committee received a final letter from Leanne Timberlake stating that Maine DOT would install handrails as recommended and would add warning signage on the faces of the bridge.

The Committee would like to recognize the continued support and cooperation from both Kennebunk and Kennebunkport.

Rick Roberts, Chair

Kennebunk River Committee Members

Kennebunk Rick Roberts, Chair Jack Jensen Charles Barker **Kennebunkport** Mark Sutton Richard Woodman Susan Inoue Harbormaster Ray Billings Arundel Bob Danzilo

# LIGHTING COMMITTEE REPORT

We see our mission as preserving the night sky for residents, visitors, and future generations.

The old incandescent platter lights create a unique ambience to our area. Central Maine Power has started to replace these old platter lights with lower wattage, but brighter, high pressure sodium, light fixtures. These fixtures appear as a stronger yellow color. These new lights are two times brighter than the current 105 watt incandescent fixtures. The Lighting Committee, in collaboration with the Town Manager and Director of Public Works, are looking into the Town owning the fixtures instead of leasing them from CMP as has been the previous practice. The objective for the Town is to reduce the yearly rental costs of the street lighting in town.

During 2016, the Committee worked on several projects:

- Provided advice on illumination for the new Mathew Lanigan Bridge.
- CMP has started to replace the old incandescent platter street lights with LED lamps. These lamps provide some additional light and match the color of the existing incandescent lamps, using a lot less energy than the current 105 watts (under 20 watts for the LED replacement lamps).
- Collaborated with Mike Claus, director of public works, and started a detailed inventory of all the street lights that we lease from CMP. Driving around town, this survey to date has discovered missing lights, pole mounted lights on private property, and broken fixtures which we are working to resolve.

Projects that complied with our ordinance:

- EBS Cove
- Government Wharf
- Consolidated School

Ongoing issues for the Committee are the existing ordinance's enforcement and the interfacing with the requirements of the Planning Board's criteria for projects in town.

There is a new, high pressure sodium, street light at the intersections of Wildes District Road, Main Street, and the Ward Road.

Please read our ordinance available on the Town website and evaluate your own exterior lighting for compliance. Also, check out the "Public Works Department" for two menu item tabs referring to the Town street lights:

- 1. Street Light Repair (A form to fill out if a lamp is burned out.).
- 2. Street Lights in Kennebunkport (An old list dated 11-12-2014. It is the Committee's objective to update this list in 2017.).

If there are any questions, please give our Committee a call for assistance.

Anyone interested in our night environment in town is encouraged to join the Lighting Committee.

Lighting Committee Members

James M. Stockman, Chair	Robert Fairbanks
George Acker	Julie Gerrish

## PARSONS WAY COMMITTEE REPORT

The mission of the Parsons Way Committee is to uphold and insure the intent of the donor, Henry Parsons, such that the parcel ". . . should ever be kept free for its scenic effect and beauty and for the enjoyment of the townspeople and their guests."

In 1944 Henry Parsons donated the Parsons Way to the town of Kennebunkport. As noted in the donor's intent section of the deed, the parcel was to be kept free from any structures (except for drainage) or buildings. It was never to be used for any commercial or building purpose, nor was it to be used as parking for automobiles. The document goes on the say that the parcel ". . . shall forever be kept open and clear for the unobstructed view of the ocean."

In order to keep the views open, clear, and unobstructed, each spring Parsons Way, its pathways, and bench areas are selectively trimmed back to the allowable 3 foot height. This annual maintenance is subcontracted. However, throughout the season, the Town highway department is helpful in providing regular, routine care and upkeep. This spring, Parsons Way will have some spot treatments applied onto patches of poison ivy by a licensed professional. The same professional will also begin a bittersweet eradication protocol.

Our primary concern continues to be the maintenance and beautification of Parsons Way so that it may be enjoyed by the townspeople, their guests, and visitors of Kennebunkport. We also administer the implementation and maintenance of the bench memorials. At this time, there is a moratorium on any new bench memorial installations.

Please contact the town offices or Louise Spang at <u>louisespang@spangbuilders.com</u> if you are interested in a bench memorial.

Parsons Way Committee Members

Louise Spang, Chair

Gordon Ayer

Barbara Barwise

### PLANNING BOARD REPORT

The Planning Board had another active and "interesting" year in 2016. The Board saw a relatively small number of residential applications, but worked on several large nonresidential projects and four new subdivisions, two of which were given final approval in 2016. If and when completed, the four subdivisions will add 45 new dwelling units to Kennebunkport's housing stock. The nonresidential projects included additions to the Police Station, Consolidated School, and Graves Library. The Board also imposed new restrictions on Hidden Pond Resort after that entity was found to have violated terms of its original approval. Board members also participated in discussions with the Growth Planning Committee on revisions to the Roomer Ordinance.

PURPOSE OF APPLICATION	NUMBER OF CASES	
	2015	2016
Residential building renovation, rebuilding, or landscaping	7	4
Nonresidential construction, additions, or change of use	7	7
Piers, ramps, wharves, and walkways	2	4
Revision or reapproval of previously approved subdivision or site plan approvals	2	5
Bank stabilization/dredging	3	1
Golf course improvements	1	0
New subdivisions	2	4

The applications before the Board in 2016 included the following:

Board members were all active contributors to the Board's work during the year. The Board bade farewell to three veteran members: Greg Reid, Helen Conaty, and John Hathaway, all of whom served the Town well in their many years of service. We welcomed three new members to the Board: Scott Mahoney, Russ Grady, and Nina Perlmutter. And, as always, we especially thank Lisa Harmon in the Code Enforcement Office and Trish Saunders (minutes) for their truly excellent support during the year.

David Kling, Chair

# SEWER ADVISORY COMMITTEE REPORT

The Kennebunkport Sewer Advisory Committee held one meeting in 2016 (on March 18). Prior to the Committee meeting, members were provided a copy of the wastewater department's proposed 2016-2017 budget documents to review. The proposed 2016-2017 budget included the following wastewater/sewer infrastructure and equipment needs and associated capital equipment funding requirements:

- Replacement of the plant effluent chlorine analyzer.
- Continue with grinder pump replacements.
- Replace the wastewater department's 1-ton pickup truck.

Following discussion and clarification of the proposed budget, the Committee unanimously voted to accept the budget (including a 3.8% increase in the sewer use fee) and submit it to the Board of Selectmen for consideration and approval.

The Committee also unanimously voted in favor of Stephen Couture to fill the vacant Committee Chair position.

The Board of Selectmen reappointed the following Sewer Advisory Committee members for 2016-2017 terms: Bob Convery, Stephen Couture, Richard Johnson, Joseph Martin Mead.

Stephen Couture, Chair



The Shade Tree Committee is looking forward to our 40<sup>th</sup> year as a Tree City. From our initial work to protect the Town's elm tree population from Dutch elm disease (presently there are almost 100 living elms in town) to our expanded work to identify new diseases and threats, plant resistant varieties, and keep our beautiful trees pruned, the Committee educates students as well as works with homeowners to help maintain Kennebunkport as a most beautiful spot in Southern Maine. We work with the town, residents and businesses to maintain and plant trees that positively affect the beauty and ecology of Kennebunkport. We also keeps watch for trees in disease stages as well as informing people regarding benefits and attractiveness of town trees. Town trees and those with which we have easements with residents are tagged and recorded in the Town GIS database.

During 2016, there was no significant ice or storm damage to the trees maintained by the Town. Dutch elm disease outbreaks were also minimal and only one small elm tree had to be removed. During sidewalk construction on North Street, several locust trees were deemed to be in such poor shape they were taken down prior to finishing the North Street construction. This work was done by the Town Arborist, Bob Palmer. A GIS map of all tagged trees has been developed and is maintained on the Town's database. Access can be found at kennebunkportme.maps.arcgis.com. The tagged trees are labeled by tag number and common name when available.

Some of the trees maintained by the Shade Tree Committee are on private property, or a combination of town and private property. The Tree Warden and Committee members have made significant efforts to obtain easements providing written permission for the Town to care for and maintain these tagged trees on a predominantly shared cost basis. A total of 29 easements have been signed with individual homeowners, and the deeds are recorded at the York County Registry of Deeds. Twelve additional easements are pending.

The annual Arbor Week celebration took place at Consolidated School on May 20. Committee members; new Tree Warden, Patrick Briggs; and District Forester, Oliver Markewicz, spoke with the students about the work of the Shade Tree Committee and the significance of Arbor Day. All the students received a sapling to take home and plant. The students also created artwork that was prominently displayed throughout the school, and three students read their tree poetry to the Assembly.

Three trees, of which two were dedicated to retired teachers, Peter and Judy Hoff, were removed during construction at Consolidated School. Tree Warden Patrick Briggs oversaw a tree planting ceremony to replace those trees on November 10 with the 5<sup>th</sup> grade students. The Committee provided three elm trees, and the students were shown how to plant and care for the trees during the rededication ceremony.

The Committee created a trifold brochure about the Kennebunkport Shade Tree Committee. The brochure and other information about the Committee's work and town trees were shared with the community at an information table at the polling station during election day in November.

This past summer, the Committee began working with distinguished photographer, Robert Dennis, to create a walking tour of the trees on Langsford Road in Cape Porpoise. We hope to have this project completed by Spring.

Shade Tree Committee Members

Suzanne Stohlman, Chair Steve Doe Sarah Adams Kim Gurski Pat Briggs, Tree Warden Nina Pearlmutter

## SHELLFISH CONSERVATION COMMITTEE REPORT

## **License Sales**

Recreational	
Resident	75
Nonresident	8
Commercial	
Dogidant	1

Resident1Nonresident0

This was my first year as Shellfish Warden for the Town of Kennebunkport. I spent a lot of time familiarizing myself with the digging areas within Town.

There are currently five members on the Shellfish Conservation Committee which leaves three available positions. The Ordinance requires a minimum of five and a maximum of eight.

During my patrol throughout the season, I checked 120 harvesters. They were all in compliance of the allowable limits.

I look forward to the beginning of another season.

Everett Leach, Shellfish Warden

Shellfish Committee Members

David Conway Charles F. Zeiner	Eric D. Wildes	J. Steven Kingston.
--------------------------------	----------------	---------------------

#### ZONING BOARD OF APPEALS REPORT

The Zoning Board of Appeals (ZBA) is comprised of up to seven residents of the Town who serve staggered three-year terms. The Board considers applications for variances, conditional uses, and administrative appeals as set out in the Town's Land Use Ordinance (LUO) and as governed by Maine law.

Variances may be granted to vary the LUO's requirements for lot coverage, lot size, lot-line setbacks, lot frontage, lot width, and height of structure, and only when an applicant can meet the standard of undue hardship, or in certain circumstances, practical difficulty or disability. In 2016, there were no applications for a variance submitted to the Board.

Conditional uses vary from zone to zone and are set out in the Town's LUO. In 2016, the Board granted one application for a conditional use for a Home Occupation.

Administrative appeals arise when a party wishes to appeal an action or decision of the code enforcement office. In 2016, there were no appeals to the Board of any decision rendered or action taken by the code enforcement office—once again testament to that office's excellent work.

The current members of the ZBA are: Paul W. Cadigan, Chair; Gordon C. Ayer; Wayne Fessenden; James Fitzgerald, Jr.; Karen Schlegel; Jean Conaty; and April Dufoe.

Paul W. Cadigan, Chair

## ARUNDEL CEMETERY CORPORATION

As in prior years, we continue to address improvements to the cemetery; more specifically in the last couple of years, the development of our new Section B on Walkers Lane and addressing the status of our trees. Our Superintendent, Carl Walton, has spent much of last year working on the new Section B; it is hoped that it will be ready in the spring of 2017 to begin selling lots.

After many discussions regarding tree management, the Board established a fiveyear plan for our very old blue spruce and white pine trees, many of which have large rotted branches that are in danger of falling onto gravestones during storms. Five trees per year for five years will be taken down and replaced with disease resistant trees such as Princeton elms.

The clerk's office recorded deeds for 6 new lot sales for a total of 12 new graves, all in Section 28, and 4 columbarium niches.

We had a few changes on our Board; Ellsworth Bridges Jr., who was a longtime member of this Board for many years, passed away in January. Elected to the Board in January were Susan Jackson and Keith Lewis.

The Board continues to be very pleased with the performance and services provided by Carl Walton. His extensive cemetery management experience and his affable nature are a real asset to the cemetery and its patrons, and we are delighted to be working with him.

#### **Officers:**

Benjamin Nest, President Dorset Star, Vice President Peter Graham, Treasurer Kristen Woodman, Secretary Linda Littell, Clerk/Assistant Treasurer **Directors:** 

John Cluff Susan Jackson Keith Lewis Jud Star Daan Troost William Wildes

#### KENNEBUNK, KENNEBUNKPORT AND WELLS WATER DISTRICT REPORT

The Kennebunk, Kennebunkport, and Wells Water District is a quasi-municipal public water utility that was established in 1921 by an act of the Maine State Legislature. The District serves an area that encompasses the Towns of Kennebunk, Kennebunkport, Wells, Ogunquit, Arundel, and small portions of Biddeford and York. The area includes a population which varies seasonally from about 30,000 to over 100,000. It is directed by a four-member Board of Trustees, one elected from each of the Towns of Kennebunk, Kennebunkport, Wells and Ogunquit.

2016 was a very healthy, record-breaking year for the District. Compared with 2015, which was also a record-breaking year, 2016 saw a 2.7% increase in water production and a 4.6% increase in total revenues. From a financial perspective, the District received a record \$7.18 million in total revenues, exceeding 2015 revenues by \$273,000 and exceeding its anticipated 2016 budget by \$470,000. All of this contributed to a projected (unaudited) net income for 2016 of approximately \$500,000, as compared to a net income of \$320,000 in 2015. Such net income fluctuations from year to year are normal, as certain periodic maintenance items such as water storage tank painting (which occurred in 2015) are charged off in the year they occur. Overall, the primary drivers for the record water production and revenues are related to drier than average weather and long-term customer growth, as follows.

Precipitation during 2016, as measured at our Branch Brook Filtration Plant, was the second lowest since the 2003 drought (the lowest was in 2015). This year's dry weather, combined with a relatively stable local economy, resulted in record annual water production of 1.125 billion gallons, edging out the prior record of 1.095 billion gallons set in 2015. This compares to 1.053 billion gallons in 2014 and 1.073 billion gallons for 2013. The District's recently-developed high quality groundwater sources were once again instrumental in helping the District meet customer water demands without the need for purchasing additional water from neighboring utilities. These groundwater sources produced 531 million gallons (47%) of all the District's water production for 2016.

From a customer growth perspective, it appears the economy has returned to prerecession levels, with 166 customers added in 2016. This compares with 143 in 2015 and 138 in 2014, resulting in a customer growth rate of about 1.2%. The District's customer base now stands at 13,661.

This was the sixth year in a row that the District has been successful in being awarded a low-interest SRF (State Revolving Loan Fund) financing package. Since 2008, through SRF financing, the District has installed \$8.4 million of infrastructure to date at a total bonded cost of \$8.9 million, at an average bond interest rate of only 0.86%.

During 2016, the District once again qualified for renewal of the Maine Department of Labor's SHAPE award (Safety and Health Award for Public Employers). This award is given to a select few of Maine's public employers that provide a safe workplace for its employees in an exemplary manner. The award is only given after an exhaustive field inspection and review of policies, programs, training, work practices, and work history. On a related note, the District has achieved the lowest ever "experience modification factor" that its workmen's compensation insurance carrier has ever seen for a water utility. This factor, which measures the actual workmen's compensation claim history of an employer, directly affects the insurance premium paid by that employer. For the District, its modification factor of 0.61 will result in its 2017 workmen's compensation insurance premium being reduced to 61% of the "standard" amount. Being that the District performs much more construction-related work that a typical water utility, this low factor is a very significant statistic and indicative of the District's commitment to employee safety.

With all of the recent discussion relating to the poor condition of America's infrastructure, the District is pleased to report that for the past 30-plus years, it has averaged replacing about 0.9% of its distribution system per year. This falls squarely within the desired water industry "gold standard" of 1% per year, based upon an expected 100-year usable life for water mains. Very few other water utilities have maintained such an aggressive (yet appropriate) water main replacement schedule. The District has accomplished this task while keeping its water rates below that of the average of Maine's water utilities. On a related note, despite maintaining this aggressive infrastructure replacement program, the District has a relatively low cost of debt service, which currently stands at 12.4% of revenues. In other words, only about 1/8 (one eighth) of each revenue dollar goes toward the payment on debt service (principal and interest). From a water utility perspective, this is extremely low, as water utilities are very capital intensive and usually carry a disproportionately large amount of debt as compared to other businesses.

The following is a partial list of distribution projects funded and installed by District personnel during 2016. These projects typically relate to our goal of coordination with State and Town roadway projects, optimizing water quality, enhancing fire suppression capabilities and improving system reliability by replacing outdated and substandard facilities with an eye toward accommodating anticipated growth.

- <u>Mile Stretch Road, Biddeford:</u> Replaced 991 feet of old 10-inch cast iron (CI) main with 12-inch PVC main. (In conjunction with the City of Biddeford road rebuilding and drainage project, and for system reliability.)
- <u>Ocean Avenue, Biddeford:</u> Replaced 369 feet of old 6-inch cast iron (CI) main with 8-inch PVC main. (In conjunction with a City of Biddeford road rebuilding and drainage project, and for system reliability.
- <u>Ocean Avenue, Kennebunkport:</u> Replaced 532 feet of old 8-inch CI main with 12inch ductile iron (DI) main. (In conjunction with a Town of Kennebunkport drainage and repaying project, and for system reliability.)
- <u>Beach Avenue, Kennebunk:</u> Replaced 1,137 feet of old 6-inch CI main with 12inch PVC main. (For water quality, quantity, and system reliability.).
- <u>Grove Street, Kennebunk:</u> Replaced 1,174 feet of old 4-inch and 6-inch CI main with 8-inch PVC main and 2-inch polyethylene (PE) main. (In conjunction with a Kennebunk Sewer District replacement project and for water quality, quantity, and system reliability.)

- <u>Shore Road, Ogunquit:</u> Replaced 1,230 feet of old 10-inch CI main with 12-inch DI main. (In conjunction with an Ogunquit Sewer District project and for system reliability).
- <u>Doane's Wharf Lane, Kennebunk:</u> Replaced 325 feet of obsolete 6-inch cement main with 8-inch PVC main and 2-inch polyethylene (PE) main. (Installed by Kennebunk Sewer District's contractor, in conjunction with a Sewer District replacement project.)
- <u>Founder's Drive and Jefferson Way, Arundel</u>: Oversized 350 feet of developerinstalled main to 16-inch DI main. (To facilitate the connection to a future water storage facility on an adjacent District-owned lot.)

In addition to the above projects, individuals and developers funded several water main extensions totaling over 14,000 feet in length, as compared to approximately 6,000 feet installed in 2015.

Drinking water quality remains a top priority. We are pleased to report that in addition to making significant water quality improvements with our unique blending of groundwater and surface water, all State and Federal water quality standards were met during 2016. By maintaining a dedicated, well-trained staff and continually upgrading our process equipment and control systems, we continually assure the highest degree of reliability in the quality of drinking water for our customers.

On November 9, 2016, the Water District ceased adding fluoride to its water supply. This was the result of a successful customer-driven and District-supported local referendum to end the practice. The District is the largest water utility in the region to take a stand against adding fluoride to its customers' drinking water and applauds the decisive (66% to 34%) outcome of the fluoride referendum.

District customers and all other interested parties are welcome to contact us at our business office at 92 Main Street in Kennebunk or visit our website at **www.kkw.org**, like us on Facebook (**facebook.com/kkwwaterdist**), and follow us on Twitter (@kkwwaterdist). Electronic bill notifications, reminders, as well as online payment options are all available and tailored to suit our customers' needs. Current and past issues of the District's popular semi-annual newsletter *What's on Tap* are also on our website. As always, we welcome your input, as the District's mission is to provide the best quality of water and customer service at the lowest reasonable cost.

The Trustees of the District appreciate the continuing effort and dedication of their employees, as well as the support and cooperation of their customers, area contractors, and State and local municipal officials.

Richard H. Littlefield, **President** James E. Burrows, **Vice President Trustee** Thomas P. Oliver, **Trustee** Robert A. Emmons, **Trustee** 

Normand R. Labbe, P.E. **Superintendent** Scott J. Minor, P.E. **Assistant Superintendent** Wayne A. Brockway, MBA **Treasurer** 

### KENNEBUNKPORT CONSERVATION TRUST REPORT

With the great help of our membership base and a dedicated corps of volunteers, 2016 proved to be another year of many accomplishments for the Kennebunkport Conservation Trust. We were delighted to receive the gift of the 47 acre "Cluff Preserve." The property was donated by Wilbur C. Cluff, Sr. and his children. It consists of a beautiful 15 acre field and 32 acres of forested upland off the Sinnott Road in Arundel. Two sides of the field are bordered by Goff's Mill Brook as it flows gently to the Kennebunk River. "Wib," the owner of his own successful excavation business, said before he passed away, "I've spent my whole life tearing up the land. I'd like to leave one piece behind that's beautiful." That, he and his family have done, and we are all grateful!

Bud Danis and his team of volunteer Trail Stewards were busy all year. Not only did they maintain existing trails, they built 13 bridges (270 feet) and 24 catwalks (150 feet) to help improve the trail system. A number of those walkways were added to the new Rotary Loop and Beachwood Trails, as well as on the path that completed the greenway from the Emmons Preserve headquarters to Cape Porpoise. Attractive signs and trail markers were installed along each route, and maps were created to help guide hikers. The whole system has now reached 19.4 miles of trails, which is being enjoyed by many members of our community and visitors each day of the year. In addition, the Kennebunk High School Alternative Education students completed the "Story Book Trail" at the Emmons Preserve. The kids worked hard, used their imagination, and came up with a design that younger children can enjoy, as they read the different pages from a story that are posted on signs along the way. Discussions with Kennebunkport's emergency services were also held to make sure that the trail system is as safe as possible for all who use it. Thanks Trail Stewards for an exceptional year. Your hard work brings great pleasure to thousands of people each year.

Our volunteers were active around the harbor too. Mike Mackiewicz and the Island Stewards monitored our islands, welcoming campers and passing along appropriate information regarding best practices on these environmentally sensitive areas. A new dock location was found for the steward's boat which was very much appreciated. Campsites were looked after and cleaned. A healthy relationship with the Maine Island Trail Association was maintained, and an island informational map was created and installed overlooking the harbor by Cape Porpoise pier. Perhaps of most concern this year was the return of the Brown Tail moth. The infestation ate away the vegetation on the harbor side of Vaughn's Island. People were asked to stay away from that side of the island, and the stewards dispersed information and posted signs to that effect. What will happen in 2017 regarding the moths is yet to be known, but the situation will be closely followed. Our thanks go out to all those who helped keep are harbor safe and beautiful!

Scott and Karen Dombrowski, our Goat Island lighthouse keepers, reported another busy and successful season. An estimated 1,300 guests made it to the island over the course of the year by boat, kayak, or canoe, and the couple welcomed them all. New informational signs were erected on the island, and monitors installed in the walkway were well received. Work parties were conducted on a regular basis and many repairs and a good deal of camaraderie and fellowship was the result. Interior trim was installed and painted, the ways were repaired, as were sills and trim on the boathouse. The gutter water collection system was rebuilt and a good deal of painting was done. Child and adult "Discovery Days" were hosted, and at the end of the year, the "Flying Santa" landed and visited with children on the island, which was a real treat. Thanks to all who made these things possible.

The Grist Mill project, which was approved by the Planning Board in 2015, remained in court for the year, but many informational signs were created and work was started on this exciting opportunity.

Mark and Gail Roller and Arnie Amoroso worked each week on the lawns and gardens of the Emmons Preserve and the grounds never looked better. The floors in Steve Emmons' house were repaired and strengthened. In the process, two early 18th century Irish shillings were found in the soil beneath the 1790s house. That was an added bonus, as we thought of how many generations have enjoyed the property. What's more, a new bird feeding station was added in the same area that Steve Emmons used to enjoy watching wildlife each day. The Trust has dedicated that space to David and Ellen Doubleday in thanks for their shared dedication with Steve for the study and feeding of our fine feathered friends.

Work continued this year toward removing invasive plant species from Goose Rocks Beach and replacing them with native plants. The same attention was also given to Halcyon Way and other Trust properties.

With plantings by Helene Lewand of Blackrock Farm, and under the care of Elizabeth Spahr, Ganny's Garden on the River Green provided a lovely setting for the thousands of people that visited it.

Under the direction of Leia Lowery, Trust in Our Children continued to grow in both popularity and accomplishments in 2016. In fact, Leia was once again asked to speak at the National Land Trust Rally and other regional conferences to explain the program to those seeking to start similar learning experiences. By year's end, 1,254 students in RSU-21 were reached by the program. For the first year ever, all six schools in the district were served. Leia saw over 28 school events and 30 community events. She was helped by six interns from either Kennebunk High School or the University of New England, and by 360 volunteer hours for field trips and the first Trust summer camps. And believe it or not, this was all done while Leia was working part-time. We are happy to report that in the new year's budget, she was moved to full-time, and she has a number of new ideas in store.

Lisa Linehan was equally busy overseeing the office and Trust activities. The Trust headquarters was the scene of much activity, being used for 145 total functions, many of them related to use by local families. Thirty-five uses were for local nonprofits who are doing good work for the people of our community. The Trust's policy is to assist such organizations by offering our building and grounds free of charge for their activities. Forty-one of these were Trust functions of one sort or another.

With the membership support of over 750 households, we were able to meet the annual budget. Our popular "Thought and Photo of the Week" and "Looking Back" photo and quote were enjoyed by thousands each week, which included our over 1,200 household e-mails and 2,371 followers on Facebook.

During the year, discussions were held regarding joining a forest management collaboration with several other southern Maine land trusts. A number of other discussions and a good deal of planning also took place regarding the creation of procedures to deal with succession planning.

The Trust, once again, had a full calendar of enjoyable events throughout the year. It started out with 12th Night. The theme revolved around everyone's love of the beach, and after a humorous presentation to that effect, all danced to a variety of well-known beach music from the past performed by The Guv'nors band. Paint nights were held in January and February. And, our Trailfest and Summerfest evolved into a Four Season Trail Race format that brought out hundreds of runners and their families. We want to offer our sincerest thanks to the sponsors of these gatherings: Kennebunk Savings Bank, Hazelwood Handyman, Weirs Motor Sales, Re/Max Realty One, Biddeford Savings Bank, Ameriprise Financial and Kittery Trading Post. These days were fun for all, and we encourage you to join in. The 2017 Summerfest will be held on August 20 and Trailfest October 8. All funds raised benefit our educational programming. New this year was an online auction which, with the help of many local individuals and businesses, was a great success. The Trust ended the year with Trust in Prelude which was also well received. The alternative education students made Christmas ornaments with children, hot chocolate, and other refreshments were served, and many wonderful crafts were available to happy shoppers.

During the course of the year, contributions were received in loving memory of: Robert Chase, Jr., Jim Steele, Ellen Doubleday, Donna M. Walsh, Peter Sargent, Rheta Chenard, Steve Kelly, Jack Kingston, Yvonne Archer, Steve Palermo, Frances Adelaide Collier, Doris Harrington, Philip Brooks Eaton, Elaine Wraga, Catherine Pargellis Bowe, Judith Gilman, Henry and Liz Griffin, Ellen Tilney, Debby Kinney, and Louisa O'Brien Guard. Donations were also given in honor of: Leigh Bloom and Michele Sakaguchi, John and Ro Bloom, Tick and Doris Warren, Paula Kelson and Joan Heartz, Kathy Cmaylo's retirement, Barbara Bush's birthday, Richard and Reenie Perlmutter's anniversary, the wedding of Jeanne Howarth and Terry Moulton, Bridget and Kevin Broydrick's wedding, Dr. Roger Peel, Scott and Karen Dombrowski, Mr. and Mrs. Gabe Choquette, Mr. and Mrs. Walter Stumpf, Mr. and Mrs. John Woolley, Tony and Judy King, Brett Lindquist and family, Wayne and Paulette Burbank, and Nicholas and Sam Costello.

The Trust accomplishes all that it does for two reasons, its members and its volunteers. Our members provide the funding and our volunteers provide the energy and drive that allows great things to happen for the benefit of all who live in or visit

Kennebunkport. The Trust is blessed by individuals who continue to give tirelessly of themselves all year long and in a wide variety of ways. By way of thanks, Stars of Merit were awarded to: Bud Danis, David Jourdan, Doug Butler, Pam Morgan, Charlie Wright, Brandon Gillard, Mark Roller, Gail Roller, and Norine Burns. The 2016 "Volunteer of the Year" awards went to Carol Krauter, Russ Grady, and Karl Pepin. Carol works each week on our bookkeeping, making sure that everything is entered and in order and that all bills are paid. She has been a wonderful and welcome addition to the office. It's fair to say that Russ and Karl do it all, working on Trust vehicles, trail and harbor work, technology, airplane flights, drone photography; there seems to be little that they can't do and their numbers are on speed dial on our phones. Our sincere thanks to all three for everything!

The coveted, light hearted, "Bobble Head Award" was presented to Mark Roller and Arnie Amoroso for their dedication to KCT. The award helps represent the fun that is had in volunteering. In addition to weekly lawn care and Emmons Preserve work, both work diligently on Board duties and responsibilities. This was our way of saying "thanks." Larry McKay, who served on the Board of Directors for more than two decades, was also recognized for his overseeing of our insurance policies and the River Green. And, trail stewards Kate Adams and Bob Collins received their official hand saws for great trail work. So many others are also deserving of our thanks. We are grateful for all of you! You are showing by your actions what a community should be and can be. That's what the Trust is all about. It's only by all of us working together in a common cause in this special place that so many accomplishments can happen. We encourage all to join us in our efforts. We would welcome your membership and support! Together we can make a difference. Together we can do great things.

Tom Bradbury, Executive Director

## KENNEBUNKPORT EMERGENCY MEDICAL SERVICES, INC. (KEMS)



Kennebunkport Emergency Medical Services is a private, nonprofit, volunteer agency that provides emergency medical care to the Town of Kennebunkport. In addition to providing medical care and response to our community, we also participate in mutual aid agreements with the Towns of Arundel, Biddeford, Kennebunk, and Wells. KEMS is stationed at the Cape Porpoise Fire Station, where space is leased from the Atlantic Volunteer Engine Company for the ambulance and crew quarters.

KEMS began in 1979 with a small group of volunteers and an old Cadillac ambulance donated to the Town by the Bibber family. Over the years, KEMS has seen its fair share of growth and progression with the implementation of a sustained per-diem paramedic program that works alongside a dedicated group of volunteer EMS providers and fire drivers. These improvements to our system, augmented by a vast array of high quality equipment allow KEMS to provide the highest level of patient care possible through the skilled hands of our core group of highly trained volunteer EMT's and paramedic staff. As a standard, we continue to dedicate ourselves to serving the residents and visitors of our community with compassion and professionalism.

KEMS responded to 398 ambulance calls during 2016. In addition to emergency medical requests, 11 of our calls for service were standby for fire incidents and 14 more were assists to police department requests. Our goal is and will continue to be to treat each call and every patient with the highest level of professionalism, compassion, and competent emergency medical care possible.

We provide emergency medical responses utilizing a 68-member staff. Our staff is a diverse mixture of volunteer and per diem members, all of which are highly trained and dedicated to serving the citizens and visitors of Kennebunkport. Our staff includes 36 volunteer EMT/AEMT's and drivers, 11 probationary members, and 5 fire drivers. Our volunteer staff is complimented by 14 per diem paramedics, which are staffed on shift 24 hours a day, 365 days per year. This system allows us to provide advanced life support level care on a regular basis, which includes advanced

life-saving medical care, advanced medical assessment, defibrillation, IV/IO access, medication administration, and other advanced procedures.

Our volunteers are the very heartbeat of this organization, and we are thankful for each and every one. Since our inception, their dedication has remained steadfast, allowing our organization to continue to thrive and progress. Our dynamic cadres of volunteer staff are your friends, neighbors, and coworkers. Driven by passion and an unshakeable willingness to serve their fellow citizens, these exceptional people take time out of their lives on a daily basis to help others in our community. Our amazing group of volunteers covered a total of 1,815 shifts for a total of 14,807.30 hours of coverage to the Town throughout the year. Paramedic staffing covered 1,032 shifts for a total of 6,114.81 hours in 2016. Total coverage provided by KEMS for the Town are 2,847 shifts and 20,922.11 hours worked. Data for these figures was provided by our online software program www.whentohelp.com. These figures do not include all the other various training courses attended throughout the year.

As the dedicated EMS provider for the Town of Kennebunkport, we would also like to recognize the hard work and dedication of the Kennebunkport Fire Department, Kennebunkport Police Department and Emergency Dispatch Staff. These collective groups efforts, combined with KEMS are the backbone of Kennebunkport's emergency response team. They truly are professionals and make each call for service a coordinated and successful event as we all strive to provide the highest level of service possible to those we are sworn to serve.

KEMS continues to offer CPR programs to benefit the community on a regular basis reflecting our Heart Safe community initiative. This has been a collaborative effort between KEMS and Kennebunkport Public Health. We will continue to work together in making Kennebunkport a healthier and safer community through this initiative.

If you are aware of anybody that is interested in volunteering, please contact our KEMS business office at 207-967-9704 or email us at kemsa1@roadrunner.com. Our fees for service and the generous donations from the people of Kennebunkport cover most of KEMS operating expenses. However, in 2017 we are again requesting a portion of our funding from the Town to help us meet our annual operating budget. This budget allows us to supplement our group of highly-trained volunteers with paid Advanced Life Support providers (Paramedics) on a full-time basis. These paramedics work as full-time employees in surrounding communities and are employed by KEMS on a per diem basis. With the rising cost of emergency services and healthcare costs, we are fortunate to be able to employ such a diverse group of dedicated EMS professionals who care about the citizens and visitors to the Town of Kennebunkport.

KEMS has undergone some changes to its Operational Administrative Staff, Membership, and Per-Diem Paramedics that took effect on January 1, 2017. This staff is a mixture of new and old employees, all dedicated to serving both the KEMS organization and the citizens of Kennebunkport. At this time, I would like to take this opportunity to introduce you to our amazing EMS staff.

#### **Operational Administrative Staff**

Chief of Operations: Joseph B. Carroll, BS EMT-P Assistant Chief of Operations: Sonja Kimball, NREMT-P AHA CPR I/C Captain: Rory Putnam, AA, NREMT-P, I/C Lieutenant: Dean Auriemma, BS EMT

#### **Staff Members**

#### Volunteer Members

Dean Auriemma	Jessica Olsen	Joe Carroll
Samantha Auriemma	Addiana Palmitessa	Sonja Kimball
James Brazdzionis	Brandon Parenteau	Rory Putnam
Kevin Chamberlain	Travis Ramsey	Shawn Sullivan
Paul Clement	Kathy Sanborn	Justin Cooper
Aurora Connolly	Kelly Sargeant	Matt Cyr
Marc Cote	Emily Scire	Mike Drew
Lauren Couture	Jennifer Scontras	Carl French
Adam Cutler	Kayla Sirard	Kyle Gagne
Nick Demonte	Matt Smith	John Gilboy III
David Doubleday	Sean Smith	Shaheim Griffin
Nathan Elmore	Chris St. Onge	
Andrew Emery	Stephanie Stanton	
Jillian Gagne	Amy Stedman	
Evelyn Gerry	Dick Stedman	
Zach Goulet	Brian Strack	
Duncan Grossman	Katelyn Tansino	
Eliza Hughes	Sasha Thivierg	
Jacquie Hurlburt	Mary Ellen Travers	
Michael Hurlburt	Clara Troegner	<b>Fire Drivers</b>
Shawn LaBrecque	Caroline Tuttle	Dan Beard
Anne Laflamme	Kara Williams	Dave Chisholm
Rebecca Laine	Alec Zollman	Gerry Dworkin
Stephen Lockhart		Shawn Smith
Eric Madore		James Burrows
Lauren McCue		

#### **Board of Directors**

Jim Burrows
Betty Tacy
Susan Stedman

Martin Mead

Jim Stockman Patrick Briggs Torry DiDonato John Phillips Dr. Peter Tinley Michael Hurlburt Judy Barrett Sarah Beard

**Paramedics** 

On behalf of the KEMS Organization, I would like to thank the citizens of Kennebunkport for their continued support. This organization is able to provide high quality care due to your generous contributions each and every year.

Joseph B. Carroll BS, EMT-P, Kennebunkport EMS Chief of Operations

# CAPE PORPOISE LIBRARY REPORT

Library Hours and Services Tuesday, Thursday 1:00 – 4:00 p.m. Friday, Saturday 9 a.m. – noon Computer, Copier, Fax 24-Hr. Wireless Accessibility (207) 967-5668 <u>cplibrary@cape-porpoise.lib.me.us</u>

In 2016, the Cape Porpoise Library bid farewell to Sue Perkins who retired as library director after nearly two decades. She continues to provide the library with suggested book selections and sage advice. She is also on the volunteer list and if you are lucky, you may run into her filling in at the desk.

To further enhance our patrons' experience, we have updated our card catalog and have begun the search for an automated, user-friendly, system. Our hope is that these efforts will facilitate book searches and increase the accuracy of our book inventory. The children and young adult section continues to be updated with new materials. Increasing the number of children's visits is a goal for the library. For the adults, we have increased our inventory of audio books, DVDs and large print books. We have the latest books on the best-seller lists and welcome patrons' suggestions for purchase. I will also deliver books to home-bound patrons.

Our Annual Book Sale held last July was very successful. We appreciate the book donations and the time and effort of the many volunteers who helped with this major yearly fundraiser. The support of our community and patrons is what makes our library so special.

Cape Porpoise Library is a place to catch up with friends, local news, and discuss favorite books. We always have a jigsaw puzzle and/or adult coloring books laid out on the table for all to enjoy. Last December, the library had an open house during the tree lighting ceremonies of Christmas Prelude. It was very well received with more that 70 adults and children stopping in our cozy space. Our library is an important part of the Cape Porpoise community, and we welcome all to stop in and see why.

I wish to thank our friends who generously provide the library with monetary donations and occasional memorial designations. I also thank the Town of Kennebunkport for inclusion of Cape Porpoise Library in the annual Town budget.

I thank Linda Boardman who cheerfully checks out books at the library on Fridays and Saturdays, and the Atlantic Hall Board of Trustees for their guidance and continued support.

Mary L.A. Giknis, Library Director

## LOUIS T. GRAVES MEMORIAL LIBRARY REPORT

THANK YOU to all residents and friends of Kennebunkport for a wonderful year. 2016 was filled with so many exciting, monumental, awesome, moments here at the Library.

The ladies upstairs (Terri Bauld and Stephanie Moore) spent countless hours planning and executing wonderful programs for kids of all ages. Parents appreciate happenings on early-release Wednesdays, drop-in craft days, Lego days, weekly storytime, summer events, and special vacation gatherings. Classroom visits continue to occur weekly at all surrounding schools.

The ladies downstairs (Kay Beote, Lisanne James, Judy Merrill, Judy Finnegan, and Barbara Ripton) continue to process and get books, movies, and magazines out for patrons. They also help with research, faxing/scanning, suggest eateries in the Kennebunks, give directions to travelers, and deliver materials to shut-ins.

The volunteers—Anne Adams, Kitty Bassett, Jan Brennan, Miriam Clasby, Judy Corrello, Judy Drinon, Joan Dawson, Mette Egglinton, Carol Ellis, Ruth Fernandez, Gretchen Graham, Sandy Green, Linda Littell, Harriet Mill, Kathy Pence, Janet Powell, Vivi Schubert, Lillian Ross, Gert Reoch, Ben Stephens, Suzanne Stohlman, and Hal and Barbara Worthley.

We also received assistance from lots of kids during the summer and after school. A big thanks goes to Rachel, Nicholas, Phoebe, Ella, Lucy, Janelle, Madalyn, Chris, and Annabelle. The library is fortunate to have such conscientious, willing individuals to help with weekly desk shifts, mailings, and odd jobs—upstairs and down. A little over 5,000 hours were recorded in 2016.

Library volunteers and friends in 2016 that we lost: Nancy Kling, Hal Worthley, Walter Irving, Dr. Lyman Page, Rae Dwight, Anne "Rusty" Zeddis, and Bob Butler. Our thoughts and prayers continue to be with their families.

In the last few years, it has become necessary to take a good long look at replacing the Perkins House with something more efficient, healthy, and quite frankly—just better. We will never forget the mold, shuffling books back and forth in all kinds of weather, the muddy walkways, the crazy sump pump, pricing and stocking thousands of books, the red ants, skunks, raccoons, mice, squirrels, and bats, and the inadequate heat and A/C. We will also never forget the fact that that building helped us create community. It is why we can now do what we need to do during our next chapter.

Since 1998, it has been a place where one could:

Make a salad in a jar Be tutored by RSU instructors Play cribbage Meet with fellow DAR members Store rare and unique books Have a picnic with classmates Blow up a wheel of Brie cheese Listen to speakers Make paper

Get a Girl or Boy Scout badge Buy books, movies, or CDs—cheap Paint rocks Host a flower show (or 6) Grow pumpkins Plant a garden and cut flowers Be a writer in residence Watch magic happen Eat ice cream sundaes



The Perkins House, 3 Mast Cove Lane, Kennebunkport, Maine

Dig for pirate treasure	Scrapbook with friends
Learn conversational French	See a play
Hold a Condominium Association meeting	Be Part of a History Group
Have your face painted	Store cemetery records
Discuss finances	Breed skunks
Gather with other new moms and babies	Prepare for SATs

Sometimes change means sacrifice . . . and by sacrificing that space in a more positive way, we will be able to offer all residents and visitors a healthier, more efficient—and quite frankly, better space. By September of 2017, we will have completed the Mothers Wing to include an elevator, a business center, adequate bathrooms, a community room for everyone to use and enjoy, a bigger children's area, better lighting, a bit more parking, and a tranquil reading garden. None of this could be done without the help of Kennebunkport residents, patrons of the library, and town officials. Thank you!

Mary-Lou Boucouvalas, Library Director

## **Board of Trustees 2016**

Christian Barner, President	D. Michael Weston, Vice President
Alan Edwards, Treasurer	George Emery, Recording Secretary
Deborah Gelardi, Corresponding Secretary	

Cassandra Langdon	Kristen Woodman	Michael Kelly	Peter Graham
Timothy Dietz	Gail Arnold	Andi Robinson	Susan Rouillard
David Kling			

## SCHOLARSHIPS AVAILABLE FOR KENNEBUNKPORT STUDENTS

The Olympian Club of Kennebunkport Scholarship Fund was established in 1996 with gifts from friends and members of the Olympian Club of Kennebunkport. The fund is to benefit the University of Maine at Orono; however, campuses within the University of Maine system are eligible as well. Dedicated to "all the ladies who were ever members of the club," its purpose is to provide scholarship assistance for undergraduate students studying Nursing. A second preference shall be for students in Pre-Medical/Dental/Optometry, and a third preference shall be for students of any discipline. The minimum award is at least one-third of the tuition amount, including mandatory fees.

To qualify, recipients must be residents of Kennebunkport at the time of high school graduation and must have a financial need and a reasonable academic record. They must be of good character and show good work habits.

Interested students should contact the Office of Student Financial Aid at one of the following four locations, which have nursing programs: University of Maine, Orono, Maine 04469; University of Southern Maine, 96 Falmouth Street, PO Box 9300, Portland, Maine 04104-9300; University of Maine at Fort Kent, 25 Pleasant Street, Fort Kent, Maine 04743; University of Maine at Augusta, 46 University Drive, Augusta, Maine 04330-9410.



Maine Regional School Unit 21 The Schools of Arundel, Kennebunk, and Kennebunkport

"Preparing responsible, contributing citizens in a global society."

Kathryn M. Hawes, Ph.D., Superintendent of Schools Bruce A. Rudolph, Business Administrator Phillip J. Potenziano, Ed.D., Assistant Superintendent of Schools Susan L. Martin, Director of Special Services

January 17, 2017

To the Citizens of Kennebunkport:

I am pleased to once again provide this update on the educational progress of Kennebunkport students. 2016-2017 has been another successful and exciting year for Consolidated School. Perhaps most notably, Labor Day weekend was spent moving into the newly renovated classrooms. Construction continued into the fall with the completion of the gymnasium and the return of the beloved Friday Morning Meetings. Community tours were led by fifth graders on December 1st, followed by a ribbon-cutting ceremony on the 2nd. We were pleased to officially open the renovated building to the public in time for Prelude.

Academically, this year, RSU 21 expanded robotics and engineering programming, increased 1:1 laptops in grades 1-5 and 2:1 laptops in kindergarten, and entered year two of a new, evidence-based literacy and math curriculum. The teachers at Consolidated School worked alongside their grade level peers to develop an aligned curriculum map. This map ensures that teachers are addressing the same standards, administering common assessments, and reporting on student growth in a manner that is consistent with other schools in RSU 21. Identifying and measuring common standards allows for a clear sequence of learning across grade levels and district-wide equity within grade levels. The talented and creative teachers bring these standards to life in their own individual ways. The Kennebunkport Consolidated Trust has been instrumental in connecting the Next Generation Science Standards with our beautiful local history and environment. Over the past few years, students at Consolidated School have scored in the top 5% of all Maine elementary schools on the statewide assessment. Teachers and students at Consolidated School have been very involved in service learning projects, including gathering food for local pantries and animal shelters during their January Sock Hop and participating in Jump Rope for Heart. The Kennebunkport PTA continues to be a model for fundraising, and hosting Circus Smirkus each summer.

At the Middle School of the Kennebunks, students continue to perform and participate successfully in a wide variety of learning opportunities. As the only International Baccalaureate Middle Years Programme in Maine, MSK students are involved in unique, challenging, learning opportunities. As a result, our students excel academically, scoring within the top 5% on the statewide assessment. Further, our students stretch their leadership and team building skills at Camp Kieve in grade 7 and engage in a self-designed community service-learning project during the spring of grade 8. One student focused his community project on an audio walking tour of Kennebunkport for the Kennebunkport Historical Society. This year, MSK's Apple – Certified Swift Center for Innovation and Design partnered with our new middle school STEM teacher to offer an art and design 3-D printing class to students.

Our students at Kennebunk High School are among the most accomplished in Maine. As one of only three International Baccalaureate High Schools in Maine, our students compete globally for academic success. This year, more than 80% of our students took an AP, IB, or Early College class during high school. In several cases, these students will enter college with some credit and as much as a year of college behind them. We have



177 Alewive Rd., Kennebunk, ME 04043 Phone: 207.985.1100 \* Fax: 207.985.1104 \* http://www.rsu21.net





Maine Regional School Unit 21 The Schools of Arundel, Kennebunk, and Kennebunkport

"Preparing responsible, contributing citizens in a global society."

Kathryn M. Hawes, Ph.D., Superintendent of Schools Bruce A. Rudolph, Business Administrator Phillip J. Potenziano, Ed.D., Assistant Superintendent of Schools Susan L. Martin, Director of Special Services

expanded all pathways for students included college and career preparedness, vocational high school options, and alternative education programming.

I look forward to the coming year and to working with such a talented and dedicated staff, as well as the many parents, volunteers, and elected officials who support us in maintaining high quality schools in our communities. Thank you for your continued support of our students.



Sincerely,

Mathing Hames

Kathryn Hawes, Ph.D. Superintendent of Schools



177 Alewive Rd., Kennebunk, ME 04043 Phone: 207.985.1100 \* Fax: 207.985.1104 \* http://www.rsu21.net



2016 REAL ESTATE PERSONAL PROPERTY TAXES		ANCHORAGE LLC	6,266.26
		ANCHORAGE LLC	1,196.58
1 ELM STREET LLC	2,912.14	ANDERSON FAMILY TRUST	1,886.50
103RD AVENUE LLC	727.65	ANDERSON JOANNE & DONALD L TRUSTEES	4,018.63
21 LANDS END LANE LLC	5,629.47	ANDERSON MARY A	3,576.65
218 KINGS HIGHWAY LLC	4,707.78	ANDERSON MARYDILYS S & NELSON JAMES C	6,725.95
291 REAR KINGS HIGHWAY LLC	12,373.13	ANDERSON MELINDA L	859.32
5 BELLEWOOD AVENUE LLC	5,263.72	ANDERSON MELINDA LOU & DAVID VAUGHN	2,086.70
6 BIDDEFORD ROAD LLC	5,167.47	ANDERSON MEETINDA LOO & DAVID VACGINA ANDERSON ROBERT & DORIS TRUSTEES	2,000.70
61 SOUTH MAIN STREET LLC	3,379.53	ANDERSON ROBERT & DORIS TRUSTEES	3,269.42
7 SANDPIPER LANE LLC	15,752.66	ANDERSON STEPHEN A & BARBARA J	1,905.75
91 OCEAN AVENUE COTTAGE LLC	11,846.45	ANDREWS BRUCE I & ELIZABETH MARY	3,616.69
91A-B OCEAN AVENUE COTTAGE LLC	17,418.17	ANDREWS DYLAN R	2,644.95
91A-B OCEAN AVENUE COTTAGE LLC	7,704.62	ANDREWS JUDITH M & JOHN M	1,623.93
ABACUS C/O LYDIA TATE	49.90	ANDREWS KAREN E	2,748.13
ABTAHI FEREYDOON	15,010.38	ANGELOS CHRIST T	3,849.23
ACKER GEORGE I & JANET K	4,137.98	ANUSZEWSKI KATHLEEN H	564.41
ADAMS BRUCE E	1,406.79	ANUSZEWSKI ROBERT & KATHY	2,659.58
ADAMS BRUCE E & GRACINE P	4,413.64	ANUSZEWSKI ROBERT E	2,634.94
ADAMS CHARLES & ELIZABETH	4,975.74	ANUSZEWSKI ROBERT E	2,661.12
ADAMS CHARLES & ELIZABETTI ADAMS CHRISTOPHER C & ANNE D	4,975.74 3,125.43	ANUSZEWSKI HODENT E ANUSZEWSKI THOMAS J	2,001.12
ADAMS DAVID R & ELLEN L	1,951.18	ANUSZEWSKI THOMAS J	2,648.80
ADAMS DAVID & CELER L	3,921.61	ANUSZEWSKI THOMAS J ANUSZEWSKI THOMAS JOHN	2,048.80 4,675.44
ADAMS DAVID W TRUSTEE	1,439.13	APPLE BLOSSOM LANE LLC	1,912.68
ADAMS EMILY C TRUSTEE	3,384.92	ARAGONE REALTY TRUST	1,685.53
ADAMS EMILY C TRUSTEE	181.72	ARCHAMBAULT SYLVIE L	3,413.41
ADAMS HELEN C TRUSTEE	20,853.91	ARCHAMBAULT SYLVIE L	725.34
ADAMS HELEN C TRUSTEE	3,441.90	ARCHARIDAGET STEVEL	2,510.97
ADJUTANT SEAN & JACQUELINE	1,191.96	ARCHER NORMAN M & GRAINNE J	1,873.41
ADJUTANT SEAN & JACQUELINE ADLER KIMBERLY CHASE & THOMAS J	4,278.89	ARCHER YVONNE B & GEORGE S	12,026.63
ADP LLC	4,278.89 68.76	ARMSTRONG CAROLINE & TAYLOR JONATHAN	931.70
AGOSTINELLI DONALD C & LILA	13,220.90	ARNETTE JOSEPH L & KATHRYN S	2,335.41
AGRICREDIT ACCEPTANCE LLC	1,221.22	AROMANDO RONALD & LORRAINE	1,936.55
AHMED SHIHAB U & AHMED-MAJOR MARLENE	2,532.53	ARSENAULT NEAL J & SHARI	1,064.91
AIMED SITTAD O & AIMED MAJOR MATTELINE AIKEN MATTHEW J & STARITA TIFFANY A	1,529.99	ARTHUR GEORGE H & MARGARET W	227.92
AKEL MADELINE & ROSEBROOK RENEE A	2,508.66	ARUNDEL YACHT CLUB	33.73
ALBERTA LTD 940329	6,751.36	ARUNDEL YACHT CLUB	13,261.71
ALDER RUN DEVELOPMENT COMPANY LLC	10,409.63	ASHAYERI NARGESS	2,504.81
ALEXANDER SHARON S	6,874.56	ASHER SAMANTHA	32.73
ALEXISKOWL 2 HOLDINGS LLC	14,865.62	ASPLUNDH CHRISTOPHER B FAMILY PRTNERSHIP	13,783.77
ALIAPOULIOS NOMINEE TRUST	16,293.97	ASPLUNDH CHRISTOPHER B JR	6,397.93
ALISSONS/DOCKSQUARE LTD	754.68	AT&T MOBILITY LLC	146.76
ALLEN ROGER C & NANCY H	2,791.25	AT&T WIRELESS SERVICES	1,371.37
ALLER CAROLYN R & HARRIS C	4,472.16	ATHERTON IAN & KAREN	4,259.64
ALMEDER ROBERT F & VIRGINIA S TRUSTEES	5,456.99	ATLANTIC COAST HOSPITALITY LLC	7,332.71
ALMEDER ROBERT F & VIRGINIA S TRUSTEES	13,297.13	ATLANTIC COAST HOSPITALITY LLC	16,410.24
ALOSKY JOSEPH R & JANNETTE L TRUSTEES	4,928.77	ATLANTIC COAST HOSPITALITY LLC	1,477.63
ALTER BRUCE S & LEVINE AMY	1,727.11	ATLANTIC RESORT HOLDINGS LLC	5,020.40
ALTHOFF CECILIA TRUSTEE	3,474.24	ATLANTIC RESORT HOLDINGS LLC	2,336.95
ALTMAN SPENCER DANA & AARON DANIEL	4,113.34	ATLANTIC RESORT HOLDINGS LLC	2,330.79
ALWIN JAMES H & HOLLY A	1,458.38	ATLANTIC RESORT HOLDINGS LLC	2,688.84
AMATO VINCENT J & MISCIAGNO PATRICIA S	2,766.61	ATLANTIC RESORT HOLDINGS LLC	2,316.93
AMBROSINO LAWRENCE A & LINDA M	4,994.22	ATLANTIC RESORT HOLDINGS LLC	2,317.70
AMES NANCY I & TIMOTHY	2,483.25	ATWELL WILLIAM L & MARGARET M	22,318.45
AMES-FITZGERALD ELIZABETH L TRUSTEE	3,302.53	AUDLEY LOIS DAIGNAULT & J F CHRISTOPHER	2,667.28
AMMANN WILLIAM JR & MARY	4,615.38	AULD MARK W & HARDY CHRISTINE D	2,030.49
AMOROSO ARNOLD G & GRACE	5,991.37	AUMAN EDWARD M & NANCY A	2,661.89
	0,001107		_,

AUSTIN JOSEPH R & MARY ANNE LUCHT	2,049.74	BATAL EDWARD B & MARILYN	1,386.00
AUSTIN MICHAEL H & ROBERTA	1,239.70	BATCHELOR NANCY M	2,832.06
AUSTIN MICHAEL H & ROBERTA	1,128.82	BATH AMY C	1,631.63
AUSTIN ROBERTA M	2,287.67	BATH GREGORY P & DEIDRE A	1,590.82
AVERSA ANTHONY J	12,859.00	BATH WILLIAM M	396.55
AYER SUSAN W	3,585.12	BATH WILLIAM M & AMY C	1,348.27
AZEVEDO PHYLLIS LEVESQUE & FRANCISCO M	2,922.15	BATH WILLIAM M & AMY C	3,109.26
B & C PROPERTIES LLC	3,067.68	BATH WILLIAM M & SMITH PETER M	723.80
BABB DAVID J JR & KAREN J	1,057.21	BATTAGLIESE NEIL J JR & HEATHER A	2,413.18
BACKMAN BRUCE & SULLIVAN EDWARD TRUSTEES	902.44	BAUMAN MARK E & DEBORAH R	9,739.73
BACKMAN BRUCE & SULLIVAN EDWARD TRUSTEES	5,284.51	BAYLIS LOIS W & ROBERT M TRUSTEES	14,150.29
BADERTSCHER MARK & KATHERINE	3,689.84	BAYLIS ROBERT M & LOIS W TRUSTEES	12,818.96
BADGER LOIS S	4,205.74	BAYLIS ROBERT M & LOIS W TRUSTEES	18,880.40
BAILEY MARJEAN LINN	5,411.56	BEAN DAVID F & BEAN KRISTEN	2,427.81
BAILEY MAUREEN A	1,864.17	BEAN PAMELA	1,884.19
BAINES EDWARD	63.14	BEARD DANIEL B & SARAH B	7,498.26
BAINES EDWARD & JOAN A	5,098.17	BEAROR E PETER & BACASTOW KATHRYN	4,863.32
BAKER RYAN F	2,446.29	BEAUCHEMIN BRIAN D	1,047.20
BAKER THEODORE S & BAKER ELIZABETH E	2,393.16	<b>BEAUDION WILLIAM J &amp; JENNIFER M</b>	2,491.72
BALCOM MARK S & CLARK CAROL V	3,533.53	BEAUDOIN RICHARD M	2,232.23
BALSIS BRIAN R & JAIME M	1,425.27	BEAUPRE TIMOTHY M & CRISTY	2,949.10
BALSIS ROBERT J & DIANE P TRUSTEES	4,536.07	BEAUSANG ALLAN L & CAROLYN WARD	1,858.78
BALSIS STEPHEN M & GERACI LISA D	1,025.64	BEAVER POND TRUST	372.68
BALTRUSITIS ARLEANE	4,419.80	BEAVER POND TRUST	4,357.43
BALWINSKI JAMES W & JOYCE A TRUSTEES	2,742.74	BELISLE GERARD M & JANET	1,750.98
BANCROFT DAVID J & NICKULAS JOHN M	580.58	BELL DENNIS B & JULIE R	4,968.04
BANCROFT DAVID J & NICKULAS JOHN M	1,485.33	BELL MICHAEL J	97.02
BANDALOOP	674.21	BELYEA JOHN A	3,668.28
BANFIELD ROBERT G & CHERYL A	4,951.87	BEMAN DEANE R & JUDITH N	7,971.81
BANGS BENJAMIN O & CAITLIN A	2,768.15	BENEDICT ANNE	2,314.62
BANTZ CLAUDIA S	2,614.15	BENEDICT ANNE	2,316.93
BARACCO ADRIEN M & SUSAN V	1,991.99	BENEDICT ANNE E TRUSTEE	14,733.18
BARBOUR GRACEANNE TRUSTEE	2,659.58	BENENTI THOMAS & VICTORIA I	21,647.01
BARBOUR VALERIE B & JOHN L	2,669.59	BENENTI VICTORIA	2,910.60
BARNES ANNE F	8,449.98	BENINATI JOHN D & PATRICIA A	3,002.23
BAROWSKY ANDREW P TRUSTEE	17,341.94	BENJAMIN ROBERT E & BARBARA R	2,989.14
BARR JEFFREY W & ALICE STRACHAN	2,265.34	BENNETT CHARLES J JR & MARIE	7,249.55
BARRETT JOHN & MARY A	5,160.54	BENNETT DANIEL D	1,791.02
BARRETT JOHN F TRUSTEE	16,267.79	BENNETT JONATHAN P & PATRICIA P	3,425.73
BARRETT JUDITH A	2,569.49	BENNETT JONATHAN P & PATRICIA P	7,333.00
BARRETT RAYMOND S JR TRUSTEE	11,491.48	BENNETT PETER K & KATHLEEN D TRUSTEES	3,850.00
BARRIS PATRICIA	6,482.63	BENOIT ROBERT J & LISA	3,283.28
	-		
	4,047.89	BENORE PATTY A & CHARLES TRUSTEES	9,260.79
BARRY PATRICK R & MARGARET V	13,074.60	BENSON CECIL M JR & ANN	2,248.40
BARTLETT ALAN M & TERRY	4,012.47	BENSON CHERYL	3,192.42
BARTLETT CARL G JR	1,844.15	BENT CHRISTINA S & CHRISTOPHER O	2,135.21
BARTLETT HUGH J & JUDITH	3,091.55	BENT CHRISTOPHER & CHRISTINA	8,263.64
BARTLETT LILLIAN M	2,508.66	BENT CHRISTOPHER & CHRISTINA	19,325.46
BARTLETT TERRY & ALAN	1,613.92	BENTLEY GEORGE N JR	6,254.71
BARTLETT WILLIAM A & JENNIFER C	2,938.32	BENYA ALOIS S & MARIE D	3,160.08
BARTLEY BRUCE J & LINDA M	2,990.68	BEOTE RICHARD A & KATHRYN	3,074.61
BARUFFALDI JOAN M	4,887.96	BERG EMIL J & CAROLE A	4,410.56
BARWISE BARBARA A	4,653.11	BERGER TIMOTHY & KATHLEEN	5,552.47
BARWISE STUART E & BIRGIT B	3,033.80	BERGERON GEORGE R	1,413.72
BASEL LLC	-	BERGERON PAUL & FAYE	
	2,457.84		2,594.90
BASSETT EDWARD P & LONNA J	2,516.36		1,121.12
BASSETT SUSAN E	2,426.27	BERRY DAVID S & THERESA L	665.28

BERTHIAUME DONALD R & JEANNE L	2,756.60	BONSER HENRY T & MONIKA	2,233.77
BERUBE BRIAN A & WOLFF SUSAN C	4,693.15	BONSER HENRY T & MONIKA K	730.73
BERUBE JACQUELINE CAROL	1,387.54	BONSER HENRY T & MONIKA K	2,933.70
BESSEY DONALD M	1,259.72	BORLAND DONNA B TRUSTEE	7,110.18
BETE CHANNING L JR & MARIE P	17,920.21	BOSELLI JAMES	3,501.96
BETSES DAVID A	6,828.36	BOSNIAN ALBERT J & MARGUERITE	2,885.96
BETSES DAVID A & JEAN ANNE M	2,388.54	BOUCHER ALAN & HEIDI N	2,272.27
BETSES JEAN ANNE M	58.52	BOUCHER ROBERT R	1,876.49
BETSES JOSEPHINE E	3,775.31	BOUCHILLON VIRGINIA R TRUSTEE	3,970.89
BEVERIDGE ARNOLD H & KATHRYN G	2,169.86	BOUDETTE BEATRICE D & AUGUSTIN LARRY M	2,892.12
BICK EDWARD R & LINDA A	1,389.85	BOUGHTON HOTEL CORP	,
			11,316.69
BICKFORD BENJAMIN G	2,219.14	BOUGHTON HOTEL CORP	69,111.35
BICKFORD MARY J & ALLEN E	1,338.26	BOUGHTON HOTEL CORP	1,067.76
BICKFORD WADE E & TAMMY L	780.78	BOUGHTON HOTEL CORP	9,959.95
BIDDLE ANTHONY C & ANN P	3,511.97	BOULANGER PIERRE TRUSTEE	5,155.92
<b>BIGLIANI LOUIS U &amp; ANNE B TRUSTEES</b>	23,139.27	BOURAS DIMITRI J	7,870.94
BILDERBACK BERYL R REVOCABLE TRUST	1,854.16	BOURGOIN RAYMOND J & DIANORA M	3,937.01
BILLINGS CARONELLE	1,864.17	BOURQUE DIANNE J TRUSTEE	2,279.97
BILLINGS CATHY TRUSTEE	4,784.78	BOURQUE MARC R & PATRICIA	44.66
BILLINGS DAVID J	2,219.91	BOURQUE MARC R & PATRICIA	1,476.09
BILLINGS MARILYN	1,949.64	BOUTIETTE LISE ANNE TRUSTEE	2,279.20
BINETTE RICHARD L & JANE	2,126.74	BOVE ANDREA P	893.20
BIONDI JAMES A & MCGUIRE LYNNE	1,484.56	BOVE GEOFFREY M & ANDREA P	3,646.72
BIUSO JUDITH D	1,961.96	BOWLER ANNETTE & ARTHUR	4,684.68
BJOTVEDT ERIC G & AIYSHA S	2,754.29	BOWLEY GEOFFREY D	4,454.45
BLACK CAPITAL PARTNERS REALTY LLC	4,782.47	BOYD CAROLYN H	2,231.46
BLACK JAMES & HOLLY	5,607.91	BOYER WILLIAM E & ROLLAND EMMANUELLE	1,669.36
BLACKACRE REALTY LLC	75.46	BOYLE JANET A & JOHN J	23,258.62
BLAHA BARBARA A	2,048.20	BOYLE MURIEL M & BOYLE GUY R TRUSTEE	23,890.79
BLAKE SALLY	45.97	BRADBURY BROS INC	3,651.34
BLAKE SARAH	4,480.63	BRADBURY BROTHERS MARKET INC	246.09
BLAKE TRISTRAM & KATHLEEN	5,336.10	BRADBURY THOMAS E & SHIRLEY W	2,282.28
BLAKENEY WILLIAM & ELEANOR	7,726.95	BRADBURY THOMAS E & SHIRLEY W TRUSTEES	672.98
BLANCHARD HARTWELL	1,566.95	BRADBURY THOMAS E & SHIRLEY W TRUSTEES	3,411.87
BLANK DIANA D	2,092.09	BRADBURY THOMAS E & SHIRLEY W TRUSTEES	4,627.70
BLANKS ROBERT C & CAROLYN R	4,848.69	BRADBURY VIRGINIA	4,757.83
BLOCK SYLVIA B TRUST	5,607.14	BRADBURY VIRGINIA A	3,082.31
<b>BLOMGREN RICHARD E &amp; CHERYL L</b>	1,734.04	BRADSHAW PETER S & MARGARET M	5,239.85
BLOOM LLC	385.77	BRAGDON HIDEKO M	739.97
BLOOM SCOTT	378.07	BRAGDON HIDEKO M	1,927.31
BLOOM SCOTT F & O'NEIL SHAWN P	4,382.07	BRAGG JEFFEREY S	2,088.24
BOAK SUSAN J & THOMAS J S III	6,580.42	BRAGINETZ THOMAS & ELIZABETH	2,000.24
BOAR SUSAN J & THOMAS J S III BOARDMAN GEOFFREY & LINDA		BRASK MARILYN H & PETER HILTON	-
	3,539.69		7,040.88
BOARDMAN SANDRA D	3,900.05	BRASS SAMUEL YALE & ADELE S	5,959.03
BOARTS LORI L & GERALD L	2,344.65	BRASSERT KATE E	7,427.42
BOATHOUSE 7 LLC	5,065.06	BRASSERT WALTER L	9,315.46
BOATHOUSE AT KENNEBUNKPORT LLC	29,691.97	BREAKERS PROPERTY MANAGEMENT LLC	2,986.06
BOATHOUSE WATERFRONT HOTEL	12,339.17	BREAREY RAYMOND & SHEILA	3,762.99
BOB WILLIAMSON	215.75	BREEN JOHN A	1,206.59
BODWELL VERNE E JR	1,428.35	BREISBLATT STUART I & KATHLEEN M	7,338.87
BOGINSKI PETER J & VIRGINIA W TRUSTEES	5,492.41	BREITMAIER ELLEN R & ZAMOS DIANE E	2,470.16
BOLGER BRUCE E	1,462.23	BREMSER PAULINE A	672.21
BOLTON SUSAN R	3,725.26	BRENNAN CHARLES T LIFE ESTATE	941.71
BONENFANT EDWARD	3,184.72	BRENNAN GRACE M HEIRS	681.45
BONGIORNO LLC	33,315.59	BRENNON VALERIE C	2,042.04
BONNEAU PAUL V & SARAH PINKERTON	1,787.94	BRIAN & LEE GENTILE	12.32
BONOGOFSKY ELEXA & HIGGINS NEIL	3,266.34	BRIDGE BARBARA	3,308.69
	3,200.07		0,000.00

	4 50 4 50		000 50
BRIDGES DAVID M & LINDA E	1,504.58	BRYANT DONALD R JR & LORNA C	888.58
BRIDGES ELLSWORTH L & SALLY	1,968.89	BRYANT KENNETH I	2,227.61
BRIDGES KEVIN M & MONICA L	2,002.00	BRYANT KRISTI ANN & KIDWELL MATTHEW J	2,513.28
BRIDGES SALLY J & ELLSWORTH L JR	1,648.57	BRYANT LOUISE M	1,825.67
BRIGGS ANN MARIE	6,601.98	BRYANT LOUISE M	1,533.84
BRIGGS EDWIN W	2,805.88	BRYANT LOUISE M	1,698.62
BRIGGS STEPHEN A & CHRISTINA G	1,775.62	BRYANT MARY	3,246.32
BRIGGS THELMA JEAN	5,847.38	BRYANT MICHAEL S & KAREN M	2,166.78
BRILL NICHOLAS S & MARGARET W	5,061.98	BRYANT RONALD P & EILEEN M	5,108.95
BROADHEAD MARY E & MICHAEL	2,491.72	BRYANT STEVEN A & SHEINA L	2,048.97
BROCK LINDA S & DEREK P	10,140.90	BRYANT STEVEN A & SHEINA L	2,615.69
BRODEN DAVID & ROBIN	1,777.16	BUCHANAN NANCY J	2,052.82
BRODERICK PETER M & JOAN M	5,763.45	BUCK JEFFREY E	2,735.81
BROOK EBEN & BROOK MEGAN	6,674.36	BUCKLEY ANDREW & GREENE CYNTHIA	5,895.89
BROOK EBEN & BROOK MEGAN	391.16	BUCKLEY FREDERICK C	2,662.66
BROOK EBEN C & HELENA C	3,755.29	BUDREWICZ THOMAS P JR	1,164.24
BROOKS DONALD W & GLENNIS	1,400.63	BULLARD SHAWN & VLACHOS-BULLARD AIMEE	1,703.24
BROOKS DORIS V & THURSTON LLOYD	3,268.65	BUNDY DARCIE A TRUSTEE	15,148.21
BROOKS LORRAINE	3,205.51	BUNDY MICHELLE L & KARLIN N	997.15
BROOKS LORRAINE E	1,804.11	BURBANK WAYNE N & PAULETTE R	4,771.69
BROOKS RONALD C & LINDA J	2,909.06	BURD JANET TRUSTEE	5,404.63
BROOKS STUART E	2,909.00 86.24	BURFORD KENDALL & LINDA W	
BROOKS-WARDROP LLC			4,865.63
	15,477.77	BURGESS DONALD R & MARY LOU BURKE GREGORY F & HEATHER R	4,703.93
BROOKS-WARDROP LLC	16,692.83		6,982.36
BROUGHTON CLAIRE F	2,306.15		4,026.33
BROWN ANDREA SAVONA	959.42	BURKS KENNETH P & BERNADETTE M TRUSTEES	2,447.83
BROWN CAROL A & FRANK R	4,810.19	BURNE DANIEL S & LAURA A	2,333.87
BROWN CAROLYN C	441.98	BURNE JAMES W & SANDRA Y	1,972.74
BROWN CAROLYN C	5,206.74	BURNETT ADAM & KERIN	3,480.40
BROWN CAROLYN C	2,838.22		3,259.41
	2,824.36	BURNHAM DAVID L & PATRICIA A TRUSTEES	3,168.55
BROWN CHARLES F & PRISCILLLA	1,627.01		1,982.75
BROWN DAVID BOYD JR	1,639.33	BURNS GREGORY & JANE	3,310.23
BROWN FRANCES E	1,824.90	BURNS GREGORY R & NORINE C	4,938.78
BROWN JOANNA S	728.42	BURNS GREGORY R & NORINE C	66.99
	1,030.26	BURNS WILLIAM R TRUSTEE	2,581.04
BROWN RAY T & MCGRATH-BROWN MARIE	3,048.43		1,650.11
BROWN REBECCA S & TUFTS GEORGE	70.84	BURROW JAMES R & LYNNE M TRUSTEES	2,734.27
BROWN RICKY S	994.07	BURROWS JAMES E & VIRGINIA E	1,983.52
BROWN RICKY S & SAVONA ANDREA	3,035.34	BUSER BOYD R & PAM K	3,768.38
BROWN RITA	2,490.95	BUSER BOYD R & PAM K	93.94
BROWN ROBERT H JR	4,820.20	BUSHKOVITCH PAUL A	3,318.70
BROWN ROBERT H JR & CAROLYN J	7,743.89	BUTLER DOUGLAS J & JEANNE M	4,616.15
BROWNING CARL TRUSTEE	3,135.44	BUTTNER EDWARD W IV	12,052.81
BROWNLIE ANDREW N & STEPHANIE M	1,065.68	BYE ROBERT J TRUSTEE	4,022.48
BRUCE DAVID K & PAMELA	2,806.65	BYRNE PATRICK & BOYD CATHERINE	3,095.40
BRUNELL MARK & SOUSA STEVEN	3,702.16	BYRNES JOHN C & ADA W	2,907.52
BRUSSE JULIE E & NIEBURGS SUZANNE A	2,865.17	CABE MARIO & JOANN	3,344.11
BRYAN JOHN & CARTER	4,891.81	CABLE MAUREEN C	2,051.28
BRYAN JOHN R & CARTER A	20,083.91	CABRAL ANN MARIE	3,986.29
BRYAN LYNDA C	1,613.15	CADIEUX RONALD A & JUDITH E	3,085.39
BRYANT CALVIN S	1,554.63	CADIGAN MARCIA G	367.29
BRYANT CALVIN S	2,892.12	CADIGAN MARCIA G & PAUL W	2,982.21
BRYANT DONALD R & LORNA C	922.46	CADRAIN STEVEN J	430.43
BRYANT DONALD R JR	974.82	CAESARS REALTY TRUST	4,060.21
BRYANT DONALD R JR & LORNA	71.61	CAFFERTY DENNIS M & ROSA	2,611.07
BRYANT DONALD R JR & LORNA C	3,071.53	CAHILL MARIA T & OLLARI CHRISTOPHER J	2,800.49

CAHILLARIDALL W & CHERYL A         1.076.46         CASEY LINDA & HARDING WARREN         73.15           CAI POPFERTIES LLC         16.885.80         CASEY LINDA & HARDING WARREN         81.62           CALCUTT.JONN P & MARY ANNE         3.824.60         CASEY LINDA & HARDING WARREN         80.08           CALCUTT.JONN P & MARY ANNE         3.824.60         CASEY LINDA & HARDING WARREN         80.08           CALLOTT.JONN P & MARY ANNE         3.824.60         CASEY UNLIAM F. JIR TRUSTEE         1.951.59           CAMEP ROPERTIES LLC         3.825.10         CASEY UNLIAM F. JIR TRUSTEE         1.963.38           CAMEP CONDERTIES LL         3.825.10         CASEY VILLIAM F. JIR TRUSTEE         1.983.29           CAMPELL LANN W         3.403.40         CASTEV HILLAM F. JIR TRUSTEE         1.983.29           CAMPELL LANN W         1.152.60         CATAILO MARY B.         5.558.44           CAMPELL LEVENT S         2.884.80         CANTEND ART H.         1.220.45           CAMPELL LEVENT S         2.884.80         CANY CAROL L         1.613.92           CAMPELL DANA & MARIE         1.885.01         CANTARU F. RUSTEE         1.991.22           CAMPELL DANA & ARAINE         1.864.74         COMK LLC         1.983.42           CAMPELL DANA & MARIE         1.864.74         COMK LLC         1.87				
CALPOPERTIES LLC         16,885.00         CASEY LINDA A & HARDING WARREN         150.00           CALCUTT-ONN PR AMARY ANDR & SWILLAM J         10,788.77         CASEY WILLAM J, BITRUSTEE         1,591.59           CAMED PROPERTIES LLC         3,128.51         CASEY WILLAM J, BITRUSTEE         1,683.39           CAMEPON VAUGHN & MARGE TRUSTEES         1,178.87         CASEY WILLAM J, BITRUSTEE         1,083.39           CAMPELL LAN W         3,043.40         CASEY HAN LAM J, BITRUSTEE         1,091.22           CAMPELL LAN W         1,178.87         CASEY HANN A TRUSTEE         1,991.22           CAMPELL ANN W         1,152.60         CATALLO MARY B         5,568.44           CAMPELL CUFTON H & ELIZABETH         1,220.45         CAYCORO CROCH & SUSANNE M         2,956.80           CAMPELL CUFTON H & ELIZABETH         1,284.80         CAMARU F & ELIZABETH T         1,220.45           CAMPELL DAVID         1,748.67         COMK LLC         1,613.92           CAMPELL DAVID         1,748.67         COMK LLC         1,803.60           CAMPELL ENRI A & CASEY L         1,66012         COMK LLC         1,803.60           CAMPELL ENRI A & CASEY L         1,66012         COMK LLC         1,879.57           CAMPELL ENRI A & CASEY L         1,66012         CELIMARK ETRUSTEE         1,102.18				
CALCUT JOHN P & MARY ANNE         3.924.69         CASEY ULIDA A & HARDING WARREN         8.00           CALLAHAN MARY AUCE & WILLIAM J         1.0728.87         CASEY WILLIAM F JA TRUISTEE         1.633.89           CAMEPON VAUGHN & MARGE TRUSTEES         1.778.87         CASEY WILLIAM F JA TRUSTEE         1.083.39           CAMEPON VAUGHN & MARGE TRUSTEES         1.778.87         CASEY VILLIAM F JA TRUSTEE         1.093.39           CAMPELLANN W         3.403.40         CASTNER MILDA A TRUSTEE         1.991.22           CAMPBELL DAIN W         3.403.40         CATALDO MARY B         5.568.64           CAMPEGLL DAIN W         1.126.69         CATALDO MARY B         5.568.64           CAMPEGLL DAIN W         1.220.65         CATALDO MARY B         5.568.64           CAMPEGLL DAINA & MARIE         1.884.60         CAYPOL GEORY R & SUSANNE M         2.956.80           CAMPEGLL DAINA & MARIE         1.886.01         CAYOND CAROL L         1.633.20           CAMPEGLL DANDA & MARIE         1.886.01         COMULC         1.895.00           CAMPEGLL DANDA & MARIE         1.866.01         COMULC         1.875.00           CAMPEGLL DANDA & MARIE         1.866.12         COMULC         1.875.00           CAMPEGLL DANDA & MARIE         1.866.12         CCELI MARK E TRUSTEE         1.161.80				
CALLANN MARY ALCE & WILLIAN J         10,728.87         CASEY WILLIAM FJA TRUSTEE         1,591.59           CAMEO PROPERTES LLC         3128.51         CASEY WILLIAM FJA TRUSTEE         1,083.36           CAMPE CONSTRUCT         CASEY WILLIAM FJA TRUSTEE         1,083.36           CAMPELLANN W         3,403.40         CASTNER MILDA A TRUSTEE         1,991.22           CAMPBELL ANN W         3,403.40         CASTNER MILDA A TRUSTEE         1,991.22           CAMPBELL ANN W         1,126.69         CATARUS PAUL F & ELIZABETH T         1,220.45           CAMPBELL CUFTON H & ELIZABETH         1,872.41         CAYPORD GREGORY R & SUSANNE M         2,956.80           CAMPELL DAVID         1,748.67         COMK LLC         1,873.27           CAMPELL DAVID         1,748.67         COMK LLC         1,873.57           CAMPELL DAVID         1,748.67         COMK LLC         1,879.57           CAMPELL RENT N & A CASEY L         1,860.12         CELI MARK E TRUSTEE         1,104.18           CAMPELL DAVID P & CATHERINE A         1,864.79         COMK LLC         1,879.57           CAMPELL CHERN A         2,864.80         COMK LLC         1,879.57           CAMPEL TERIN R         3,824.769         COMK LLC         1,879.57           CAMPELL RENN R         1,864.77	CAI PROPERTIES LLC	16,585.80	CASEY LINDA A & HARDING WARREN	154.00
CAMEO PROPERTIES LLC         3128.51         CASEY WILLIAM F JAT REUSTEE         1083.39           CAMP ELISHA E & JOYCE P         27.328.07         CASEY WILLIAM F JAT REUSTEE         1083.39           CAMP ELISHA E & JOYCE P         27.328.07         CASEY VILLIAM F JAT REUSTEE         1.981.32           CAMPELLANN W         3.403.40         CASEY VILLIAM F JAT REUSTEE         1.991.22           CAMPELLANN W         1.126.49         CATALD MARY B         5.568.44           CAMPELL CHTON H & ELIZABETH         8.724         CAYFORD GROOPY R & SUSANNE M         2.956.80           CAMPELL CHTON H & ELIZABETH         1.868.01         CAYFORD GROOPY R & SUSANNE M         2.956.80           CAMPELL DAND A MARIE         1.884.37         COMK LLC         5.553.44           CAMPELL DAND A MARIE         1.864.67         COMK LLC         3.86.00           CAMPELL DAND A MARIE         1.864.74         COMK LLC         3.86.00           CAMPELL REIN R         3.446.79         COMK LLC         3.86.00           CAMPAELL POBERT S & KATHLEEN F         6.745.97         COMK LLC         3.86.00           CANTARA CATHERINE A         1.664.74         CENTRAL MANNE POWER COMPANY         1.160.09           CAPE ARUNDEL OLOF CLUB         2.165.18         CENTRAL MANNE POWER COMPANY         1.160.20	CALCUTT JOHN P & MARY ANNE	3,924.69	CASEY LINDA A & HARDING WARREN	80.08
CAMEO PROPERTIES LLC         3128.51         CASEY WILLIAM F JAT REUSTEE         1083.39           CAMP ELISHA E & JOYCE P         27.328.07         CASEY WILLIAM F JAT REUSTEE         1083.39           CAMP ELISHA E & JOYCE P         27.328.07         CASEY VILLIAM F JAT REUSTEE         1.981.32           CAMPELLANN W         3.403.40         CASEY VILLIAM F JAT REUSTEE         1.991.22           CAMPELLANN W         1.126.49         CATALD MARY B         5.568.44           CAMPELL CHTON H & ELIZABETH         8.724         CAYFORD GROOPY R & SUSANNE M         2.956.80           CAMPELL CHTON H & ELIZABETH         1.868.01         CAYFORD GROOPY R & SUSANNE M         2.956.80           CAMPELL DAND A MARIE         1.884.37         COMK LLC         5.553.44           CAMPELL DAND A MARIE         1.864.67         COMK LLC         3.86.00           CAMPELL DAND A MARIE         1.864.74         COMK LLC         3.86.00           CAMPELL REIN R         3.446.79         COMK LLC         3.86.00           CAMPAELL POBERT S & KATHLEEN F         6.745.97         COMK LLC         3.86.00           CANTARA CATHERINE A         1.664.74         CENTRAL MANNE POWER COMPANY         1.160.09           CAPE ARUNDEL OLOF CLUB         2.165.18         CENTRAL MANNE POWER COMPANY         1.160.20	CALLAHAN MARY ALICE & WILLIAM J	10.726.87	CASEY WILLIAM F JR TRUSTEE	1.591.59
CAMERON VAUGHN & MARGE TRUSTEES         1,78.87         CASEY FLVINC ATHERINE E TRUSTEE         1,083.39           CAMP ELISA & B. JOYCE P         27,38.07         CASEY FLVINC ATHERINE E TRUSTEE         2,602.60           CAMPBELL ANN W         1,152.69         CATATUS PAUL F & ELIZABETH T         1,220.45           CAMPBELL CHEVEN Y         2,848.48         CATATUS PAUL F & ELIZABETH T         1,220.45           CAMPELL CHEVEN Y         2,848.49         CATATUS PAUL F & ELIZABETH T         1,613.92           CAMPELL CHIFTON H & ELIZABETH         1,854.07         CAYO CAPOL L         1,613.92           CAMPELL DANA & MARIE         1,894.47         COMM LLC         1,83.47           CAMPELL DAND         1,748.67         COMK LLC         1,879.37           CAMPELL DAND         1,466.72         COMK LLC         1,879.37           CAMPELL RIN R & ACTHERINE A         1,864.76         COMK LLC         1,879.37           CAMPEL RIN A CATHERINE A         1,864.76         CEIL MARK E TRUSTEE         1,104.18           CANTARA DAVID P & CATHERINE A         1,867.45         COMM LLC         1,879.37           CARPE ANUNDEL GOLF CLUB         2,165.18         CEILMARK E TRUSTEE         1,104.18           CANTARA DAVID P & CATHERINE A         1,867.40         CEILMARK E TRUSTEE         1,244.33				
CAMP ELISHA E & JOYCE P         27,328.07         CASEY-FLAVIN CATHEINNE E TRUSTEE         2,602.00           CAMPBELL ANN W         3,403.40         CASTINER MUDE A TRUSTEE         1,91.22           CAMPBELL ANN W         1,152.80         CATALDO MARY B         5,568.64           CAMPBELL DEVERLY S         2,644.89         CATALDO MARY B         1,220.45           CAMPBELL CUFTON H & ELIZABETH         1,856.30         CAYOPOD GREGORY H & SUSANNE M         2,956.80           CAMPBELL DAVID         1,746.67         COMK LLC         193.42           CAMPBELL DAVID         1,746.67         COMK LLC         193.45           CAMPBELL DAVID         1,746.67         COMK LLC         187.57           CAMPABELL TERIN R         3,47.69         COMK LLC         1,875.57           CAMPABELL TERIN R         1,646.74         CELI MARK E TRUSTEE         1,254.30           CAPE ARLINDEL GOLF CLUB         2,105.18         CENTRAL MARNE POWER COMPANY         1,102.80           CAPE ARLINDEL GOLF CLUB         1,368.20         CERONE JOHN N KELLY         2,284.38           CAPE ARLINDEL GOLF CLUB         1,362.80         CERONE JOHN N KELLY         2,284.38           CAPE ARLINDEL GOLF CLUB         1,362.80         CERONE JOHN N KELLY         2,284.38           CAPE ARINDEL GOLF C				
CAMPBELL ANN W         3,403.40         CASTNER MILDA TRUSTEE         1,91.22           CAMPBELL BEVERLY S         2,564.80         CATARIUS PAUL F & ELIZABETH T         1,220.45           CAMPBELL DEVERLY S         2,564.80         CATARIUS PAUL F & ELIZABETH T         1,220.45           CAMPBELL DEVERT N & ELIZABETH 872.41         CAYCORD GREGORY R & SUSANNE M         2,365.80           CAMPBELL DANA & MARIE         1,893.43         CCAN LC         5,553.24           CAMPBELL DAVID         1,748.45         COMK LLC         108.34           CAMPBELL DAVID         1,748.67         COMK LLC         189.50           CAMPBELL BERT S & KATHLEEN F         6,745.97         COMK LLC         189.51           CANTARD ADATHERINE A         1,664.74         CENTRAL MANE POWER COMPANY         1,106.18           CANTARD ADATHERINE A         1,664.74         CENTRAL MANE POWER COMPANY         1,102.80           CAPE ANUNDEL GOLF CLUB         2,151.81         CENTRAL MANE POWER COMPANY         1,102.80           CAPE ANUNDEL GOLF CLUB         1,352.80         CERONE JOHN M & KELLY         2,824.36           CAPE ANUNDEL GOLF CLUB         1,352.80         CERONE JOHN M & KELLY         2,824.36           CAPE PONPOISE LOBSTER CO INC         1,155         CHAMADRE LAWINE A MARIELY         2,835.83				
CAMPBELL ANN W         1,152.69         CATALDO MARY B         5,658.64           CAMPBELL GUFTON H & ELIZABETH         872.41         CAYFOD GREGORY R & SUSANNE M         2,256.80           CAMPBELL CUFTON H & ELIZABETH         1,836.01         CAYO CAROL L         1,615.92           CAMPBELL DAVID         1,746.67         COMK LLC         109.34           CAMPBELL DAVID         1,746.67         COMK LLC         1,893.45           CAMPBELL DAVID         1,746.67         COMK LLC         1,893.45           CAMPBELL TENIN R         8,847.69         COMK LLC         1,893.45           CAMPBELL TENIN R         8,847.69         COMK LLC         1,893.45           CANTARA CATHERINE A         1,664.74         CENTRAL MAINE POWER COMPANY         1,168.09           CAPE ARUNDEL GOLF CLUB         2,105.18         CENTRAL MAINE POWER COMPANY         1,168.09           CAPE ARUNDEL GOLF CLUB         1,562.10         CENTRAL MAINE POWER COMPANY         1,168.09           CAPE ARUNDEL GOLF CLUB         1,562.10         CENTRAL MAINE POWER COMPANY         1,105.00           CAPE ARUNDEL GOLF CLUB         1,562.10         CENTRAL MAINE POWER COMPANY         1,105.00           CAPE ARUNDEL GOLF CLUB         1,562.10         CENTRAL MAINE POWER COMPANY         1,105.00 <t< td=""><td></td><td></td><td></td><td></td></t<>				
CAMPBELL CLIFTON H & ELIZABETH         872.41         CAYPORD GREGORY R & SUSANNE M         2,956.80           CAMPBELL CLIFTON H & ELIZABETH         1,850.10         CAYO CAROL L         1,613.92           CAMPBELL CLIFTON H & ELIZABETH         1,850.10         CAYO CAROL L         1,613.92           CAMPBELL DANA & MARIE         1,893.43         CCAM LLC         555.24           CAMPBELL DAVID         1,748.67         COMK LLC         385.00           CAMPBELL DENT S & KATHLEEN F         6,745.97         COMK LLC         385.00           CAMPBELL DERTT S & KATHLEEN F         6,745.97         COMK LLC         385.00           CANTARA DATHERINE         6,814         CELI MARK E TRUSTEE         1,104.18           CANTARA DATHERINE         1,686.12         CENTRAL MAINE POWER COMPANY         1,102.60           CAPE ARUNDEL GOLF CLUB         2,751.81         CENTRAL MAINE POWER COMPANY         1,102.60           CAPE ARUNDEL GOLF CLUB         1,352.89         CERONE JOHN M SR & JOHANNA         2,102.01           CAPE ARUNDEL GOLF CLUB         1,352.89         CERONE JOHN M SR & JOHANNA         2,102.01           CAPE ARUNDEL GOLF CLUB         1,377.71         CHAPEN MARY ELLIN & GAROFALO WENDY F         3,106.18           CAPE ORPOISE LOBSTER CO INC         1,487.73         CHAPEN MARY ELLIN & GARO				
CAMPBELL CLIFTON H & ELIZABETH         872.41         CAYPOR D GREGORY R & SUSANNE M         2,956.80           CAMPBELL DANA & MARIE         1,869.43         CCAM LLC         5,553.24           CAMPBELL DANA & MARIE         1,889.43         CCAM LLC         5,553.24           CAMPBELL DANA & MARIE         1,884.47         CDMK LLC         385.00           CAMPBELL TERIN R         3,847.69         CDMK LLC         385.00           CAMPBELL TERIN R & CASEY L         1,660.12         CELI MARK E TRUSTEE         1,04.18           CANTARA CATHERINE         56.14         CELI MARK E TRUSTEE         1,244.30           CAPE ARUNDEL GOLF CLUB         2,105.18         CENTRAL MAINE POWER COMPANY         1,162.00           CAPE ARUNDEL GOLF CLUB         2,105.18         CENTRAL MAINE POWER COMPANY         1,162.00           CAPE ARUNDEL GOLF CLUB         1,362.10         CERONE JOHN M S & JOHANNA         2,510.20           CAPE ARUNDEL GOLF CLUB         1,352.89         CERONE JOHN M S & JOHANNA         2,510.20           CAPE ARUNDEL GOLF CLUB         1,352.80         CERONE JOHN M S & AGRAFAL         2,836.80           CAPE ARUNDEL GOLF CLUB         1,352.80         CERONE JOHN M S & AGRAFAL         2,810.20           CAPE ARUNDEL GOLF CLUB         1,352.26         CHAMBERIALIN LEWIS         5,				
CAMPBELL CLIFTON H & ELIZABETH         1,880.41         CAYO CAROL L         1,613.92           CAMPBELL DAVID         1,744.67         COMK LLC         109.34           CAMPBELL DAVID         1,744.67         COMK LLC         109.34           CAMPBELL DROERT 5 & KATHLEEN F         6,74.59         COMK KLC         1879.57           CAMPBELL TORDERT 5 & KATHLEEN F         6,74.59         COMK KLC         1879.57           CAMPBELL TORDERT 5 & KATHLEEN F         6,74.59         COMK KLC         1879.57           CAMPABEL TORDERT 5 & KATHLEEN F         6,74.59         COMK KLC         1879.57           CANTARA DATHENINE         6,81.4         CELI MARK E TRUSTEE         1,2443.30           CAPE ARUNDEL GOLF CLUB         2,157.81         CENTRAL MAINE POWER COMPANY         1,168.09           CAPE ARUNDEL GOLF CLUB         1,362.20         CERONE JOHN & S & A JOHANNA         2,510.20           CAPE ARUNDEL GOLF CLUB         1,352.89         CERONE JOHN & S & A JOHANNA         2,510.20           CAPE ARUNDEL GOLF CLUB         1,750.39         CHAMBERLAIN LEWIS         553.83           CAPE PORPOISE LOBSTER CO INC         1,155         CHAMBERLAIN LEWIS         554.52           CAPE PORPOISE LOBSTER CO INC         1,156         CHAMPAGNE LLUCEN L & MARILYN J         2,251.58				
CAMPBELL DANA & MARIE         1,893.43         CCAM LLC         5,553.24           CAMPBELL DAVID         1,748.67         CDMK LLC         109.34           CAMPBELL PRIN R         3,847.69         CDMK LLC         385.00           CAMPBELL FRIN A CASEY L         1,660.12         CELI MARK E TRUSTEE         1,104.18           CANTARA CATHERINE         58.14         CELI MARK E TRUSTEE         1,104.18           CAPE ARUNDEL GOLF CLUB         2,105.14         CENTRAL MAINE POWER COMPANY         1,162.60           CAPE ARUNDEL GOLF CLUB         2,105.42         CENTRAL MAINE POWER COMPANY         1,162.60           CAPE ARUNDEL GOLF CLUB         1,365.210         CERONE JOHN M & GAIL F         2,781.24           CAPE ARUNDEL GOLF CLUB         1,365.210         CERONE JOHN M & A JOHANNA         2,510.20           CAPE ARUNDEL GOLF CLUB         1,352.289         CERONE JOHN M & A GAIL F         2,824.30           CAPE ORPOISE LOBSTER CO INC         1,155         CHAMBERLAIN LEWIS         553.63           CAPE ORPOISE LOBSTER CO INC         1,155         CHAMPERLIAIN LEWIS         553.63           CAPE ORPOISE POINT THUST         1,750.39         CHAPP MARY ELLIA & GARDFALO WENDY F         4,549.59           CAPE ORPOISE POINT THUST         1,807.74         CHAPPELL CHRISTOPH R & MARTHA	CAMPBELL CLIFTON H & ELIZABETH	872.41	CAYFORD GREGORY R & SUSANNE M	2,956.80
CAMPBELL DAVID         1,748.67         COMK LLC         109.34           CAMPBELL PRIN R         3,847.69         CDMK LLC         1,775.57           CAMPBELL TERRIN A CASEY L         1,660.12         CELI MARK E TRUSTEE         1,104.18           CANTARA CATHERINE         58.14         CELI MARK E TRUSTEE         1,264.33           CANTARA CATHERINE         58.14         CELI MARK E TRUSTEE         1,28.43           CAPE ARUNDEL GOLF CLUB         2,105.18         CENTRAL MAINE POWER COMPANY         1,106.08           CAPE ARUNDEL GOLF CLUB         1,365.210         CERONE JOHN & KELLY         2,824.33           CAPE ARUNDEL GOLF CLUB         1,352.89         CERONE JOHN & KELLY         2,824.33           CAPE ARUNDEL GOLF CLUB         1,352.89         CERONE JOHN & KELLY         2,824.35           CAPE ARUNDEL GOLF COLB         1,552.89         CHAMBERJ JOHN & KELLY         2,824.35           CAPE ARUNDEL GOLF COINC         5,52         CHAMBERJ JOHN MS R & JOHANNA         2,510.20           CAPE ORPOISE LOBSTER CO INC         1,155         CHAMPAONE LUCIEN L & MARILYNJ         2,351.58           CAPE PORPOISE LOBSTER CO INC         1,456.47         CHAMER CHINTON W & KARINA M         2,363.60           CAPPS NOBLE F & NANCYH         2,817.47         CHAMPAONE LUCIEN L & MARITNJ         <	CAMPBELL CLIFTON H & ELIZABETH	1,858.01	CAYO CAROL L	1,613.92
CAMPBELL DAVID         1,748.67         CDMK LLC         108.34           CAMPBELL PRIN R         3,847.69         CDMK LLC         1,774.57           CAMPBELL TERNI A & CASEY L         1,660.12         CELI MARK E TRUSTEE         1,104.18           CANTARA CATHERINE         58.14         CELI MARK E TRUSTEE         1,24.33           CANTARA CATHERINE         58.14         CELI MARK E TRUSTEE         1,24.33           CAPE ARUNDEL GOLF CLUB         2,105.18         CENTRAL MAINE POWER COMPANY         1,108.09           CAPE ARUNDEL GOLF CLUB         1,362.10         CERORE JOHN W & GALF P         2,781.24           CAPE ARUNDEL GOLF CLUB         1,352.80         CERONE JOHN & KELLY         2,824.36           CAPE ARUNDEL GOLF CLUB         1,352.80         CERONE JOHN & KELLY         2,824.36           CAPE ARUNDEL GOLF CLUB         1,352.80         CERONE JOHN & KELLY         2,824.36           CAPE ARUNDEL GOLF CLUB         1,552.20         CHAMBERLANIL LEWIS         5,536.81           CAPE PORPOISE LOBSTER CO INC         1,155         CHAMERS JOHN & II & GEORGE P         3,106.18           CAPE ORPOISE LOBSTER CO INC         1,155         CHAMER SUNT MARY ELLNE & & ARAINA         2,235.58           CAPE ORPOISE LOBSTER CO INC         1,147.679         CHAPEL CHINISTOPHER & MARTHA	CAMPBELL DANA & MARIE	1,893.43	CCAM LLC	5,553.24
CAMPBELL ERIN R         3,847.69         CDMK LLC         385.00           CAMPBELL TERRI & & CASEYL         1,660.12         CELI MARK E TRUSTEE         1,104.18           CANTARA CATHERINE         58.14         CELI MARK E TRUSTEE         1,243.30           CANTARA CATHERINE         1,684.74         CENTRAL MAINE POWER COMPANY         1,168.09           CAPE ARUNDEL GOLF CLUB         2,157.84         CENTRAL MAINE POWER COMPANY         1,168.09           CAPE ARUNDEL GOLF CLUB         1,352.89         CERONE JOHN M SR & JOHANNA         2,510.20           CAPE ARUNDEL GOLF CLUB         1,352.89         CERONE JOHN M SR & JOHANNA         2,510.20           CAPE ARUNDEL GOLF CLUB         1,352.89         CERONE JOHN M SR & JOHANNA         2,510.20           CAPE ARUNDEL GOLF CLUB         1,352.89         CERONE JOHN M SR & JOHANNA         2,510.20           CAPE PORPOISE LOBSTER CO INC         1,155         CHAMBERLAIN LEWIS         533.83           CAPE PORPOISE LOBSTER CO INC         1,155         CHAPRAN KENTON W & KAIRNAM         2,831.58           CAPE PORPOISE LOBSTER CO INC         1,354.22         CHAPIN MARY ELLEN & GAROFALO WENDY F         4,594.59           CAPE ORPOISE POINT TRUST         1,760.98         CHAPIN MARY ELLEN & GAROFALO WENDY F         4,594.59           CAPTAIN LORD MANSION INC	CAMPBELL DAVID		CDMK LLC	
CAMPBELL ROBERT S & KATHLEEN F         6,745.97         CDMK LLC         1,879.57           CAMPBELL TERII A & CASEY L         1,660.12         CELI MARK E TRUSTEE         1,243.30           CANTARA CATHERINE         5.81.4         CELI MARK E TRUSTEE         1,243.30           CANTARA DAVID P & CATHERINE A         1,664.74         CENTRAL MAINE POWER COMPANY         1,162.60           CAPE ARUNDEL GOLF CLUB         2,157.84         CENTRAL MAINE POWER COMPANY         41,102.60           CAPE ARUNDEL GOLF CLUB         13,652.10         CERONE JOHN & KELLY         2,824.36           CAPE ARUNDEL GOLF CLUB         13,652.10         CERONE JOHN & SR JOHANNA         2,510.20           CAPE ARUNDEL GOLF CLUB         13,77.1         CHAFFE DONALD L & PHYLLIS A         3,106.18           CAPE PORPOISE LOBSTER CO INC         1,55         CHAMBERS JOHN & IR & GORALD WENDY F         4,594.59           CAPE PORPOISE LOBSTER CO INC         1,55         CHAPRINA KENTON W & KARINA M         2,833.60           CAPRIN DEF FA NANCY H         2,812.87         CHAPRINA KERTON W & KARINA M         2,833.60           CAPARIO DE ANSIGN INC         13,882.20         CHASE LYNN E         3,724           CAPTAIN LORD MANSION INC         13,882.20         CHASE LYNN E         3,724           CAPARIN LE A STRUPKY H         2,824.4				
CAMPBELL TERRI A& CASEY L         1,660.12         CELI MARK E TRUSTEE         1,104.18           CANTARA CATHERINE         58.14         CELI MARK E TRUSTEE         1,243.30           CAPE ARUNDEL GOLF CLUB         2,105.18         CENTRAL MAINE POWER COMPANY         1,168.09           CAPE ARUNDEL GOLF CLUB         2,578.42         CENTRAL MAINE POWER COMPANY         41,102.60           CAPE ARUNDEL GOLF CLUB         1,365.210         CERONE JOHN M & GAIL F         2,871.24           CAPE ARUNDEL GOLF CLUB         1,352.89         CERONE JOHN M SR J OHANNA         2,510.20           CAPE ARUNDEL GOLF CLUB         1,71         CHAFFEE DONALD & PHYLLIS A         3,106.18           CAPE ARUNDEL GOLF CLUB         1,71         CHAFFEE DONALD & PHYLLIS A         3,106.18           CAPE ARUNDEL GOLF CLUB         1,77         CHAFFEE DONALD & PHYLLIS A         3,316.18           CAPE ORPOISE LOBSTER CO INC         1,155         CHAMPEANE LUCH IS MARINA M         2,831.58           CAPE ORPOISE LOBSTER CO INC         1,52.52         CHAPIN MARY ELLEN & GAROFALO WENDY F         4,594.59           CAPE ORPOISE LOBSTER CO INC         1,52.41         CHASE LYNN E         5,363.63           CAPE ORPOISE LOBSTER CO INC         1,52.41         CHASE LYNN E         5,363.63           CAPE ORPOISE LOBSTER CO INC <td< td=""><td></td><td></td><td></td><td></td></td<>				
CANTARA CATHERINE         58.14         CELI MARK E TRUSTEE         12,543.30           CANTARA DAVID P & CATHERINE A         1,664.74         CENTRAL MAINE POWER COMPANY         1,168.09           CAPE ARUNDEL GOLF CLUB         2,105.18         CENTRAL MAINE POWER COMPANY         1,168.09           CAPE ARUNDEL GOLF CLUB         13,652.10         CENTRAL MAINE POWER COMPANY         2,842.36           CAPE ARUNDEL GOLF CLUB         13,652.80         CENTRAL MAINE POWER COMPANY         2,842.36           CAPE ARUNDEL GOLF CLUB         13,652.80         CERONE JOHN MS & JOHANNA         2,510.20           CAPE PORPOISE LOBSTER CO INC         55.52         CHAMBERA JOHN MS & JOHANNA         2,513.63           CAPE PORPOISE LOBSTER CO INC         1,750.98         CHAMPAGNE LUCIEN L& MARLYN J         2,831.58           CAPE PORPOISE DOBSTER CO INC         1,750.98         CHAMPAGNE LUCIEN L& MARLYN J         2,831.58           CAPE PORPOISE DOBSTER CO INC         11,85         CHAMPAGNE LUCIEN L& MARLYN J         2,831.58           CAPE PORPOISE DOBSTER CO INC         11,85.79.38         CHAPEL CHRISTOPHER & MARTHA         5,609.45           CAPE NORDE POINT TRUST         1,750.98         CHAPEL CHRISTOPHER & MARTHA         5,609.45           CAPTAIN LORD MANSION INC         13,541.22         CHASE LYNN E         2,729.72 <tr< td=""><td></td><td></td><td></td><td></td></tr<>				
CANTARA DAVID P & CATHERINE A         1,664.74         CENTRAL MAINE POWER COMPANY         1,168.09           CAPE ARUNDEL GOLF CLUB         2,105.18         CENTRAL MAINE POWER COMPANY         41,102.60           CAPE ARUNDEL GOLF CLUB         2,578.42         CENTRAL MAINE POWER COMPANY         42,102.60           CAPE ARUNDEL GOLF CLUB         1,362.80         CERONE JOHN & KELLY         2,824.36           CAPE ARUNDEL GOLF CLUB         1,362.80         CERONE JOHN SR & JOHANNA         2,510.20           CAPE ARUNDEL GOLF CLUB         1,771         CHAFFEE DONALD L & PHYLLIS A         3,106.18           CAPE PORPOISE LOBSTER CO INC         55.52         CHAMBERLAIN LEWIS         553.63           CAPE PORPOISE LOBSTER CO INC         1,155         CHAPPEANCHICIN LEWIS         4,594.59           CAPE PORPOISE LOBSTER CO INC         1,155         CHAPPEAN KENTON W& KARINA M         2,835.18           CAPE PORPOISE LOBSTER CO INC         1,750.98         CHAPIN MARY ELLEN & GAROFALO WENDY F         4,594.59           CAPE ORPOISE LOBSTER CO INC         1,837.74         CHAPMAN KENTON W& KARINA M         2,835.18           CAPE ORPOISE LOBSTER CO INC         1,483.78         CHAPENA KENTON W& KARINA M         2,836.0           CAPTAIN LORD MANSION INC         13,841.22         CHAPENA KENTON W& & KARINA M         2,851.98				
CAPE ARUNDEL GOLF CLUB         2,105.18         CENTRAL MAINE POWER COMPANY         41,102.60           CAPE ARUNDEL GOLF CLUB         2,578.42         CENTRELLA STEVEN & GALF         2,781.24           CAPE ARUNDEL GOLF CLUB         13,652.10         CERONE JOHN & KELLY         2,824.30           CAPE ARUNDEL GOLF CLUB         1,352.89         CERONE JOHN & SR & JOHANNA         2,510.20           CAPE ARUNDEL GOLF CLUB         1,55.22         CHAMBERLAIN LEWIS         553.63           CAPE PORPOISE LOBSTER CO INC         2,124.43         CHAMBERLAIN LEWIS         553.63           CAPE PORPOISE LOBSTER CO INC         1,750.98         CHAPENDARU LEWIS         5,53.63           CAPE PORPOISE DOBSTER CO INC         1,155         CHAMPAGNE LUCEN L& MARILYN J         2,351.36           CAPE PORPOISE DOBSTER CO INC         1,48,78         CHAPEN MARY ELEN & GAROFALO WENDY F         4,594.59           CAPPE NOBLE F& MANCY H         2,812.81         CHAPMIN MARY ELEN & GAROFALO WENDY F         4,569.45           CAPTAIN JEFFENDS INN LLC         11,48,78         CHAPEL CHRISTOPHER & MARTHA         5,609.45           CAPTAIN LORD MANSION INC         358.82         CHASE LYNN E         543.62           CAPUANO ROBERTA M TRUSTEE         2,524.06         CHASE LYNN E         543.62           CAPDIN INDR MANSION INC				,
CAPE ARUNDEL GOLF CLUB         2,578.42         CENTRELLA STEVEN M & GAIL F         2,781.24           CAPE ARUNDEL GOLF CLUB         13,652.10         CERONE JOHN & KELLY         2,824.35           CAPE ARUNDEL GOLF CLUB         1,352.89         CERONE JOHN & SR & JOHANNA         2,510.20           CAPE ARUNDEL GOLF CLUB         1,352.89         CERONE JOHN & SR & JOHANNA         2,510.20           CAPE ARUNDEL GOLF CLUB         167.71         CHAFFEE DONALD L & PHYLLIS A         3,106.18           CAPE PORPOISE LOBSTER CO INC         2,124.43         CHAMBERS JOHN G II & GEORGE P         3,716.79           CAPE PORPOISE LOBSTER CO INC         1,750.98         CHAPIN MARY ELLEX & GAROFALO WENDY F         4,594.59           CAPPS NOBLE F & NANCY H         2,812.81         CHAPMAN KENTON W & KARINA M         2,833.60           CAPRIO TERESA A & MULLIKEN SCOTT P         3,897.74         CHAPEL CHRISTOPHER & MARTHA         5,609.45           CAPTAIN JEFFERDS INN LLC         11,483.78         CHAPELIC CHRISTOPHER & MARTHA         5,609.45           CAPTAIN LORD MANSION INC         13,541.22         CHASE LYNN E         543.62           CAPTAIN LORD MANSION INC         368.62         CHASE LYNN E         512.97.72           CARDA MODEBERT L         9,098.32         CHASE LYNN E         515.99           CARDAND GEOFFRE				
CAPE ARUNDEL GOLF CLUB         13,652.10         CERONE JOHN & KELLY         2,824.36           CAPE ARUNDEL GOLF CLUB         1,352.89         CERONE JOHN M SR & JOHANNA         2,510.20           CAPE ARUNDEL GOLF CLUB         167.71         CHAFFEE DONALD L & PHYLLIS A         3,106.18           CAPE ARUNDEL GOLF CLUB         167.71         CHAFFEE DONALD L & PHYLLIS A         3,106.18           CAPE PORPOISE LOBSTER CO INC         2.124.43         CHAMBERS JOHN G II & GEORGE P         3,716.79           CAPE PORPOISE DOBSTER CO INC         11.55         CHAMPAGNE LUCIEN L & MARILYN J         2,851.58           CAPE PORPOISE DOINT TRUST         1,750.98         CHAPIN MARY LLEN & GAROFALO WENDY F         4,594.59           CAPPE NOBLE F & NANCY H         2,812.81         CHAPPIL CHRISTOPHER & MARTHA         5,609.45           CAPTAIN LERD MANSION INC         13,541.22         CHASE LYNN E         475.09           CAPTAIN LORD MANSION INC         13,541.22         CHASE LYNN E         543.62           CAPTAIN LORD MANSION INC         38.82         CHASE LYNN E         3,727.57           CARABOOLAD GEOFFREY S TRUSTEE         1,184.26         CHASE LYNN E         3,724.77           CARDIN RAYMOND J         2,544.08         CHASE LYNN E         3,716.39           CARDIN RAYMOND J         2,544.08				
CAPE ARUNDEL GOLF CLUB         1,352.89         CERONE JOHN M SR & JOHANNA         2,510.20           CAPE ARUNDEL GOLF CLUB         167.71         CHAFFEE DONALD & PHYLLIS A         3,106.18           CAPE PORPOISE LOBSTER CO INC         55.52         CHAMBERLAIN LEWIS         553.63           CAPE PORPOISE LOBSTER CO INC         2,124.43         CHAMBERLAIN LEWIS         553.63           CAPE PORPOISE LOBSTER CO INC         1,155         CHAMPAGNE LUCIEN & MARILYN J         2,351.58           CAPP FORPOISE LOBSTER CO INC         1,155         CHAPIN MAN KENTON W & KARIINA M         2,833.60           CAPPS NOBLE F & NANCY H         2,812.81         CHAPMAN KENTON W & KARIINA M         2,833.60           CAPPS NOBLE F & NANCY H         2,812.81         CHAPMAN KENTON W & KARIINA M         2,833.60           CAPTAIN JEFFERDS INN LLC         11,483.78         CHAPEL CHRISTOPHER & MARTHA         5,609.45           CAPTAIN LORD MANSION INC         13,541.22         CHASE LYNN E         475.09           CAPTAIN LORD MANSION INC         13,841.22         CHASE LYNN E         3,347.24           CARADOLAD GEOFFREY S TRUSTEE         1,842.60         CHASE LYNN E & TOMPKINS RICHARD P         3,043.04           CARD NADERT M TRUSTEE         2,633.40         CHEASE LYNN E & TOMPKINS RICHARD P         3,043.04           CARA				
CAPE ARUNDEL GOLF CLUB         167.71         CHAFFEE DONALD L & PHYLLIS A         3,106.18           CAPE PORPOISE LOBSTER CO INC         55.52         CHAMBERLAIN LEWIS         553.63           CAPE PORPOISE LOBSTER CO INC         2,124.43         CHAMBERS JOHN G II & GEORGE P         3,716.79           CAPE PORPOISE LOBSTER CO INC         1.15         CHAMPAGNE LUCIEN L & MARILYN J         2,351.58           CAPE PORPOISE FONT TRUST         1,700.98         CHAPPIAN MARY ELLEN & GAROFALO WENDY F         4,594.59           CAPPS NOBLE F & NANCY H         2,812.81         CHAPMAN KENTON W& KARINA M         2,833.60           CAPTAIN JEFFERDS INN LLC         11,483.78         CHAPEL LCHRISTOPHER & MARTHA         5,609.45           CAPTAIN LORD MANSION INC         13,541.22         CHASE LYNN E         475.09           CAPTAIN LORD MANSION INC         13,541.22         CHASE LYNN E         3,727.57           CARABOOLAD GEOFFREY S TRUSTEE         1,184.26         CHASE LYNN E         3,727.57           CARABOOLAD GEOFFREY S TRUSTEE         1,842.26         CHASE LYNN EDWARD         3,397.24           CARDIN CAROLYN JVC & RAYMOND J         2,544.08         CHASE LYNN EDWARD         3,397.24           CARDIN CAROLYN JVC & RAYMOND J         2,823.40         CHESMAN CLAIRE         2,715.57           CARABOLAR M				
CAPE PORPOISE LOBSTER CO INC         55.52         CHAMBERLAIN LEWIS         553.63           CAPE PORPOISE LOBSTER CO INC         2,124.43         CHAMBERS JOHN G II & GEORGE P         3,716.79           CAPE PORPOISE LOBSTER CO INC         1,155         CHAMPAGNE LUCIEN L & MARILYN J         2,351.58           CAPE PORPOISE POINT TRUST         1,750.98         CHAPIN MARY ELLEN & GAROFALO WENDY F         4,594.59           CAPPS NOBLE F & NANCY H         2,812.81         CHAPMAN KENTON W & KARINA M         2,833.60           CAPTAIN JEFFERDS INN LLC         11,483.78         CHAPELL CHRISTOPHER & MARTHA         5,609.45           CAPTAIN LORD MANSION INC         13,541.22         CHASE LYNN E         475.09           CAPTAIN LORD MANSION INC         358.82         CHASE LYNN E         3,727.57           CARABOLAD GEOFFREY S TRUSTEE         1,184.2         CHASE LYNN E & TOMPKINS RICHARD P         3,043.04           CARD ROBERT L         9,098.32         CHASE LYNN E & TOMPKINS RICHARD P         3,043.04           CARD ROBERT L         9,098.32         CHASE LYNN E DWARD         3,097.24           CARABOLAD J & CAROLYN J/C & RAYMOND J         2,154.08         CHASE LYNN E DWARD         3,097.24           CARDIN CARDLYN J/C & RAYMOND J         2,154.08         CHASE LYNN E DWARD         3,043.04           CARDIN	CAPE ARUNDEL GOLF CLUB	1,352.89	CERONE JOHN M SR & JOHANNA	2,510.20
CAPE PORPOISE LOBSTER CO INC         2,124.43         CHAMBERS JOHN G II & GEORGE P         3,716.79           CAPE PORPOISE LOBSTER CO INC         11.55         CHAMPAGNE LUCIN L & MARILYN J         2,351.58           CAPE PORPOISE POINT TRUST         1,750.98         CHAPIN MARY ELLEN & GAROFALO WENDY F         4,594.59           CAPR NOBLE F & NANCY H         2,812.81         CHAPIN MARY ELLEN & GAROFALO WENDY F         4,594.59           CAPRIO TERESA A & MULLIKEN SCOTT P         3,897.74         CHAPPELL CHRISTOPHER & MARTHA         5,609.45           CAPTAIN JEFFERDS INN LLC         11,483.78         CHARETTE LEO G& IRENE         25,129.72           CAPTAIN LORD MANSION INC         3354.22         CHASE LYNN E         543.62           CAPTAIN LORD MANSION INC         358.82         CHASE LYNN E         3,727.57           CARABOOLAD GEOFFREY S TRUSTEE         1,184.26         CHASE LYNN E & TOMPKINS RICHARD P         3,043.04           CARD ROBERT L         9,098.32         CHASE LYNN E BWARD         3,397.24           CARDIN RAYMOND J & CAROLYN J         2,182.18         CHASE LYNN E DWARD         3,397.24           CARDIN RAYMOND J & CAROLYN J         2,182.18         CHASE LYNN E DWARD         3,397.24           CARDIN RAYMOND J & CAROLYN J         2,182.18         CHESMAN CLAIRE         2,315.39 <t< td=""><td>CAPE ARUNDEL GOLF CLUB</td><td>167.71</td><td>CHAFFEE DONALD L &amp; PHYLLIS A</td><td>3,106.18</td></t<>	CAPE ARUNDEL GOLF CLUB	167.71	CHAFFEE DONALD L & PHYLLIS A	3,106.18
CAPE PORPOISE LOBSTER CO INC         11.55         CHAMPAGNE LUCIEN L & MARILYN J         2,351.58           CAPE PORPOISE POINT TRUST         1,750.98         CHAPIN MARY ELLEN & GAROFALO WENDY F         4,594.59           CAPPS NOBLE F & NANCY H         2,812.81         CHAPMAN KENTON W & KARINA M         2,833.60           CAPRIN DERESA A & MULLIKEN SCOTT P         3,897.74         CHAPPELL CHRISTOPHER & MARTHA         5,609.45           CAPTAIN LORD MANSION INC         13,541.22         CHASE LYNN E         475.09           CAPTAIN LORD MANSION INC         358.82         CHASE LYNN E         543.62           CAPUANO ROBERTA M TRUSTEE         2,524.06         CHASE LYNN E         3,727.57           CARABOOLAD GEOFFREY S TRUSTEE         1,184.26         CHASE LYNN E & TOMPKINS RICHARD P         3,043.04           CARD ROBERT L         9,098.32         CHASE LYNN E & TOMPKINS RICHARD P         3,043.04           CARDIN RAYMOND J         2,182.18         CHASE LYNN E & TOMPKINS RICHARD P         3,043.04           CARDIN RAYMOND J         2,182.18         CHASE LYNN E         5,771.15           CARDIN RAYMOND J         2,182.18         CHASE STEPHEN P TRUSTEE         5,771.15           CARLSON ELAINE M         763.07         CHENARD ALIRE TA         1,788.71           CARLSON ELAINE M & O'KEEFE NANCY L	CAPE PORPOISE LOBSTER CO INC	55.52	CHAMBERLAIN LEWIS	553.63
CAPE PORPOISE LOBSTER CO INC         11.55         CHAMPAGNE LUCIEN L & MARILYN J         2,351.58           CAPE PORPOISE POINT TRUST         1,750.98         CHAPIN MARY ELLEN & GAROFALO WENDY F         4,594.59           CAPPS NOBLE F & NANCY H         2,812.81         CHAPMAN KENTON W & KARINA M         2,833.60           CAPRIN DERESA A & MULLIKEN SCOTT P         3,897.74         CHAPPELL CHRISTOPHER & MARTHA         5,609.45           CAPTAIN LORD MANSION INC         13,541.22         CHASE LYNN E         475.09           CAPTAIN LORD MANSION INC         358.82         CHASE LYNN E         543.62           CAPUANO ROBERTA M TRUSTEE         2,524.06         CHASE LYNN E         3,727.57           CARABOOLAD GEOFFREY S TRUSTEE         1,184.26         CHASE LYNN E & TOMPKINS RICHARD P         3,043.04           CARD ROBERT L         9,098.32         CHASE LYNN E & TOMPKINS RICHARD P         3,043.04           CARDIN RAYMOND J         2,182.18         CHASE LYNN E & TOMPKINS RICHARD P         3,043.04           CARDIN RAYMOND J         2,182.18         CHASE LYNN E         5,771.15           CARDIN RAYMOND J         2,182.18         CHASE STEPHEN P TRUSTEE         5,771.15           CARLSON ELAINE M         763.07         CHENARD ALIRE TA         1,788.71           CARLSON ELAINE M & O'KEEFE NANCY L	CAPE PORPOISE LOBSTER CO INC	2.124.43	CHAMBERS JOHN G II & GEORGE P	3.716.79
CAPE PORPOISE POINT TRUST         1,750.98         CHAPIN MARY ELLEN & GAROFALO WENDY F         4,594.59           CAPPS NOBLE F & NANCY H         2,812.81         CHAPMAN KENTON W & KARINA M         2,833.60           CAPRIO TERESA A & MULLIKEN SCOTT P         3,897.74         CHAPMAN KENTON W & KARINA M         2,833.60           CAPTAIN JEFFERDS INN LLC         11,483.78         CHAPETTE LEO G & IRENE         25,129.72           CAPTAIN LORD MANSION INC         13,541.22         CHASE LYNN E         475.09           CAPTAIN LORD MANSION INC         358.82         CHASE LYNN E         543.62           CAPTAIN LORD MANSION INC         358.82         CHASE LYNN E         3,727.57           CARBOOLAD GEOFFREY S TRUSTEE         1,184.26         CHASE LYNN E         3,043.04           CARD ROBERT L         9,098.32         CHASE LYNN EDWARD         7,150.99           CARDIN CAROLYN JVC & RAYMOND J         2,544.08         CHASE STEPHEN P TRUSTEE         5,771.15           CARET ELIZABETH R         2,633.40         CHESMAN CLAIRE         2,315.39           CARLINE M         768.07         CHENARD ALFRED J & RHETA         1,788.71           CARD NO ROLARA A         1,965.81         CHICK CLAYTON B & PATRICIA J         3,710.63           CARLINE M         0XGSORGE E TRUSTES         5,160.54				
CAPPS NOBLE F & NANCY H         2,812.81         CHAPMAN KENTON W & KARINA M         2,833.60           CAPRIO TERESA A & MULLIKEN SCOTT P         3,897.74         CHAPPELL CHRISTOPHER & MARTHA         5,609.45           CAPTAIN JEFFERDS INN LLC         11,483.78         CHARETTE LEO G & IRENE         25,129.72           CAPTAIN LORD MANSION INC         13,541.22         CHASE LYNN E         475.09           CAPTAIN LORD MANSION INC         356.82         CHASE LYNN E         543.62           CAPADAN ORDBERTA M TRUSTEE         2,524.06         CHASE LYNN E & TOMPKINS RICHARD P         3,043.04           CARD ROBERT L         9,098.32         CHASE LYNN E & TOMPKINS RICHARD P         3,043.04           CARD ROBERT L         9,098.32         CHASE LYNN E WARD         7,150.99           CARDIN CAROLYN JVC & RAYMOND J         2,544.08         CHASE LYNN EDWARD         3,397.24           CARDIN CAROLYN JVC & RAYMOND J         2,182.18         CHASE STEPHEN P TRUSTEE         5,771.15           CARET ELIZABETH R         2,633.40         CHEESMAN CLAIRE         2,315.39           CARLSON ELAINE M & OKEEFE NANCY L         1,422.96         CHEW WILLIAM B & MARGARET D         2,726.57           CARLSON LARA A         1,965.81         CHICK CLAYTON B & PATRICIA J         3,710.63           CARNEY DONALD A         9,				
CAPRIO TERESA & MULLIKEN SCOTT P         3,897.74         CHAPPELL CHRISTOPHER & MARTHA         5,609.45           CAPTAIN JEFFERDS INN LLC         11,483.78         CHARETTE LG G & IRENE         25,129.72           CAPTAIN LORD MANSION INC         13,541.22         CHASE LYNN E         475.09           CAPTAIN LORD MANSION INC         358.82         CHASE LYNN E         543.62           CAPUANO ROBERTA M TRUSTEE         2,524.06         CHASE LYNN E         3,727.57           CARABOOLAD GEOFFREY S TRUSTEE         1,184.26         CHASE LYNN E & TOMPKINS RICHARD P         3,043.04           CAPUAN CROBERT L         9,099.32         CHASE LYNN EDWARD         7,150.99           CARD ROBERT L         9,099.32         CHASE LYNN EDWARD         3,397.24           CARDIN CAROLYN JVC & RAYMOND J         2,162.18         CHASE LYNN EDWARD         3,397.24           CARDIN CAROLYN JVC & RAYMOND J         2,182.18         CHASE LYNN EDWARD         3,397.24           CARDIN CAROLYN JVC & RAYMOND J         2,182.18         CHASE LYNN EDWARD         3,397.24           CARDIN CAROLYN JVC & RAYMOND J         2,182.18         CHASE LYNN EDWARD         2,315.39           CARDIN CANDIN & CAROLYN J         2,182.18         CHASE LYNN NE B         3,710.63           CARISON ELAINE M & O'KEEFE NANCY L         1,422.96				
CAPTAIN JEFFERDS INN LLC         11,483.78         CHARETTE LEO G & IRENE         25,129.72           CAPTAIN LORD MANSION INC         13,541.22         CHASE LYNN E         475.09           CAPTAIN LORD MANSION INC         358.82         CHASE LYNN E         543.62           CAPUANO ROBERTA M TRUSTEE         2,524.06         CHASE LYNN E         3,727.57           CARDA ROBERT L         9,098.32         CHASE LYNN E & TOMPKINS RICHARD P         3,043.04           CARD ROBERT L         9,098.32         CHASE LYNN E & TOMPKINS RICHARD P         3,043.04           CARDIN CAROLYN JVC & RAYMOND J         2,544.08         CHASE LYNN EDWARD         3,397.24           CARDIN CAROLYN JVC & RAYMOND J         2,633.40         CHEESMAN CLAIRE         2,315.39           CARLSON ELAINE M         763.07         CHENARD ALFRED J & RHETA         1,788.71           CARLSON ELAINE M & O'KEEFE NANCY L         1,422.96         CHEV WILLIAM B & MARGARET D         2,726.57           CARLSON LARA A         1,965.81         CHICK CLAYTON B & PATRICIA J         3,710.63           CARON RONALD A         9,437.12         CHICK CLAYTON B & PATRICIA J         3,710.63           CARDN RONALD G JR         303.38         CHICK PAUL         2,703.47           CARON RONALD G JR         3,372.69         CHICK PAUL W				
CAPTAIN LORD MANSION INC13,541.22CHASE LYNN E475.09CAPTAIN LORD MANSION INC358.82CHASE LYNN E543.62CAPUANO ROBERTA M TRUSTEE2,524.06CHASE LYNN E & TOMPKINS RICHARD P3,043.04CARD ROBERT L9,098.32CHASE LYNN E & TOMPKINS RICHARD P3,043.04CARD ROBERT L9,098.32CHASE LYNN E DWARD3,397.24CARDIN CAROLYN JVC & RAYMOND J2,544.08CHASE LYNN EDWARD3,397.24CARDIN RAYMOND J & CAROLYN J2,182.18CHASE STEPHEN P TRUSTEE5,771.15CARET ELIZABETH R2,633.40CHEESMAN CLAIRE2,315.39CARLSON ELAINE M & O'KEEFE NANCY L1,422.96CHEW WILLIAM B & MARGARET D2,726.57CARLSON LARA A1,965.81CHICK CLAYTON B & PATRICIA J3,110.63CARNEY DONALD A9,437.12CHICK CLAYTON B & PATRICIA J3,110.63CARON RONALD G JR303.38CHICK PAUL2,703.47CARON RONALD G JR303.38CHICK PAUL2,703.47CARDON RONALD G JR3,322.29CHILTON JANE E2,516.00CARREAU ROBERT W & JOHN C3,776.08CHILDRES ASHLEY1,653.19CARREAU ROBERT W & JOHN C1,479.17CHISHOLM MARGARET H20,316.45CARREAU ROBERT W & JOHN C1,479.17CHISHOLM PAUL D & EILEEN TRUSTEES <t< td=""><td></td><td></td><td></td><td></td></t<>				
CAPTAIN LORD MANSION INC358.82CHASE LYNN E543.62CAPUANO ROBERTA M TRUSTEE2,524.06CHASE LYNN E3,727.57CARABOOLAD GEOFFREY S TRUSTEE1,184.26CHASE LYNN E & TOMPKINS RICHARD P3,043.04CARD ROBERT L9,098.32CHASE LYNN EDWARD7,150.99CARDIN CAROLYN JVC & RAYMOND J2,544.08CHASE LYNN EDWARD3,397.24CARDIN RAYMOND J & CAROLYN J2,182.18CHASE LYNN EDWARD3,397.24CARDIN RAYMOND J & CAROLYN J2,182.18CHASE STEPHEN P TRUSTEE5,771.15CARLSON ELAINE M763.07CHENARD ALFRED J & RHETA1,788.71CARLSON ELAINE M763.07CHENARD ALFRED J & RHETA1,788.71CARLSON ELAINE M & O'KEEFE NANCY L1,422.96CHEW WILLIAM B & MARGARET D2,726.57CARLSON LARA A1,965.81CHICK CLAYTON B & PATRICIA J3,170.63CARNEY DONALD A9,437.12CHICK CLAYTON B & PATRICIA J3,187.03CARNON GERARD A & OLSON GEORGE E TRUSTEES3,689.84CHICK PAUL2,703.47CARON RONALD G JR303.38CHICK PAUL W3,010.70CARPENTER JOHN W & ELLEN S TRUSTEES5,160.54CHICKADEE ENTERPRISES LLC604.45CARPENTER JOHN W & ELLEN S TRUSTEES896.28CHILDRESS ASHLEY1,653.19CARREAU ROBERT W & JOHN C3,776.08CHISHOLM MARGARET H20,316.45CARREAU ROBERT W & JOHN C1,479.17CHISHOLM PAUL D & EILEEN TRUSTEES5,890.50CARREAU ROBERT W & JOHN C1,479.17CHISHOLM PAUL D & EILEEN TRUSTEES5,890.50 <td< td=""><td></td><td></td><td></td><td></td></td<>				
CAPUANO ROBERTA M TRUSTEE2,524.06CHASE LYNN E3,727.57CARABOOLAD GEOFFREY S TRUSTEE1,184.26CHASE LYNN E & TOMPKINS RICHARD P3,043.04CARD ROBERT L9,098.32CHASE LYNN EDWARD7,150.99CARDIN CAROLYN JVC & RAYMOND J2,544.08CHASE LYNN EDWARD3,397.24CARDIN RAYMOND J & CAROLYN J2,182.18CHASE STEPHEN P TRUSTEE5,771.15CARE ELIZABETH R2,633.40CHEESMAN CLAIRE2,315.39CARLSON ELAINE M763.07CHENARD ALFRED J & RHETA1,788.71CARLSON ELAINE M763.07CHENARD ALFRED J & RHETA2,726.57CARLSON LARA A1,965.81CHICK CLAYTON B & PATRICIA J3,171.063CARNEY DONALD A9,437.12CHICK CLAYTON B & PATRICIA J3,187.03CARON GERARD A & OLSON GEORGE E TRUSTEES3,689.84CHICK PAUL2,703.47CARON RONALD G JR303.38CHICK PAUL W3,010.70CARPENTER JOHN W & ELLEN S TRUSTEES5,160.54CHICK ADLE ENTERPRISES LLC604.45CARPENTER JOHN W & ELLEN S TRUSTEES896.28CHILDRESS ASHLEY1,653.19CARR PAUL D & LYNNE B3,832.29CHILTON JANE E2,156.00CARREAU ROBERT W & JOHN C1,479.17CHISHOLM MARGARET H20,316.45CARRAL ROBERT W & JOHN C1,479.17CHISHOLM MARGARET H20,316.45CARRAL ROBERT W & JOHN C1,479.17CHISHOLM MARGARET H20,316.45CARRIGE HOUSE INVESTMENTS LTD7,810.88CHISHOLM MARGARET H20,316.45CARRIGE HOUSE INVESTMENTS LTD7,804.77 <td></td> <td></td> <td></td> <td></td>				
CARABOOLAD GEOFFREY S TRUSTEE1,184.26CHASE LYNN E & TOMPKINS RICHARD P3,043.04CARD ROBERT L9,098.32CHASE LYNN EDWARD7,150.99CARDIN CAROLYN JVC & RAYMOND J2,544.08CHASE LYNN EDWARD3,397.24CARDIN RAYMOND J & CAROLYN J2,182.18CHASE STEPHEN P TRUSTEE5,771.15CARET ELIZABETH R2,633.40CHESMAN CLAIRE2,315.39CARLSON ELAINE M763.07CHENARD ALFRED J & RHETA1,788.71CARLSON ELAINE M & O'KEEFE NANCY L1,422.96CHEW WILLIAM B & MARGARET D2,726.57CARLSON LARA A1,965.81CHICK CLAYTON B & PATRICIA J3,1710.63CARNON GERARD A & OLSON GEORGE E TRUSTEES3,689.84CHICK PAUL2,703.47CARON RONALD G JR303.38CHICK PAUL3,010.70CARPENTER JOHN W & ELLEN S TRUSTEES5,160.54CHICKADEE ENTERPRISES LLC604.45CARR PAUL D & LYNNE B3,377.068CHILDRESS ASHLEY1,653.19CARR PAUL D & LYNNE B3,376.08CHILDRESS ASHLEY1,653.19CARREAU ROBERT W & JOHN C1,479.17CHISHOLM MARGARET H20,316.45CARREAU ROBERT W & JOHN C1,479.17CHISHOLM MARGARET H20,316.45CARRIAGE HOUSE INVESTMENTS LT				
CARD ROBERT L9,098.32CHASE LYNN EDWARD7,150.99CARDIN CAROLYN JVC & RAYMOND J2,544.08CHASE LYNN EDWARD3,397.24CARDIN RAYMOND J & CAROLYN J2,182.18CHASE STEPHEN P TRUSTEE5,771.15CARET ELIZABETH R2,633.40CHEESMAN CLAIRE2,315.39CARLSON ELAINE M763.07CHENARD ALFRED J & RHETA1,788.71CARLSON ELAINE M & O'KEEFE NANCY L1,422.96CHEW WILLIAM B & MARGARET D2,726.57CARLSON LARA A1,965.81CHICK CLAYTON B & PATRICIA J3,187.03CARON GERARD A & OLSON GEORGE E TRUSTEES3,689.84CHICK CLAYTON B & PATRICIA J3,187.03CARON RONALD G JR303.38CHICK PAUL W3,010.70CARPENTER JOHN W & ELLEN S TRUSTEES5,160.54CHICKADEE ENTERPRISES LLC604.45CARRPENTER JOHN W & ELLEN S TRUSTEES896.28CHILDRESS ASHLEY1,653.19CARR PAUL D & LYNNE B3,832.29CHILTON JANE E2,156.00CARREAU ROBERT W & JOHN C1,479.17CHISHOLM PAUL D & EILEEN TRUSTEES5,809.50CARREAU ROBERT W & JOHN C1,479.17CHISHOLM PAUL D & EILEEN TRUSTEES5,809.50CARRIAGE HOUSE INVESTMENTS LTD7,810.88CHRISTO JANICE TRUSTEES3,160.08CARRICK CHERYL E TRUSTEE12,582.57CHURCH BRUCE1,605.45CARRICK CHERYL E TRUSTEE12,582.57CHURCH BRUCE1,605.45CARRICK CHERYL E TRUSTEE1,258.257CHURCH BRUCE1,605.45CASE DARREN M491.26CHURCHILL NATALIE ABBOTT6,634.32CASE WENDY B & ED				
CARDIN CAROLYN JVC & RAYMOND J2,544.08CHASE LYNN EDWARD3,397.24CARDIN RAYMOND J & CAROLYN J2,182.18CHASE STEPHEN P TRUSTEE5,771.15CARET ELIZABETH R2,633.40CHEESMAN CLAIRE2,315.39CARLSON ELAINE M763.07CHENARD ALFRED J & RHETA1,788.71CARLSON ELAINE M & O'KEEFE NANCY L1,422.96CHEW WILLIAM B & MARGARET D2,726.57CARLSON LARA A1,965.81CHICK CLAYTON B & PATRICIA J3,710.63CARNEY DONALD A9,437.12CHICK CLAYTON B & PATRICIA J3,187.03CARON GERARD A & OLSON GEORGE E TRUSTEES3,689.84CHICK PAUL2,703.47CARON RONALD G JR303.38CHICK PAUL W3,010.70CARPENTER JOHN W & ELLEN S TRUSTEES5,160.54CHICKADEE ENTERPRISES LLC604.45CARPENTER JOHN W & ELLEN S TRUSTEES896.28CHILDRESS ASHLEY1,653.19CARR PAUL D & LYNNE B3,322.99CHILTON JANE E2,156.00CARREAU ROBERT W & JOHN C3,776.08CHISHOLM MARGARET H20,316.45CARREAU ROBERT W & JOHN C1,479.17CHISHOLM MARGARET H20,316.45CARRIAGE HOUSE INVESTMENTS LTD7,810.88CHRISTO JANICE TRUSTEES5,890.50CARRIAGE HOUSE INVESTMENTS LTD7,804.77CHURCH BRUCE1,605.45CARROLL MICHAEL P7,084.77CHURCH ON THE CAPE TRUSTEES1,959.65CASE DARREN M491.26CHURCHILL NATALIE ABBOTT6,634.32CASE WENDY B & EDMUND C TRUSTEES13,022.24CIARAMETARO PETER & JEAN5,885.88		,	CHASE LYNN E & TOMPKINS RICHARD P	
CARDIN RAYMOND J & CAROLYN J2,182.18CHASE STEPHEN P TRUSTEE5,771.15CARET ELIZABETH R2,633.40CHEESMAN CLAIRE2,315.39CARLSON ELAINE M763.07CHENARD ALFRED J & RHETA1,788.71CARLSON ELAINE M & O'KEEFE NANCY L1,422.96CHEW WILLIAM B & MARGARET D2,726.57CARLSON LARA A1,965.81CHICK CLAYTON B & PATRICIA J3,710.63CARNEY DONALD A9,437.12CHICK CLAYTON B & PATRICIA J3,187.03CARON GERARD A & OLSON GEORGE E TRUSTEES3,689.84CHICK PAUL2,703.47CARON RONALD G JR303.38CHICK PAUL W3,010.70CARPENTER JOHN W & ELLEN S TRUSTEES5,160.54CHICKADEE ENTERPRISES LLC604.45CARPENTER JOHN W & ELLEN S TRUSTEES896.28CHILDRESS ASHLEY1,653.19CARR PAUL D & LYNNE B3,832.29CHILTON JANE E2,156.00CARREAU ROBERT W & JOHN C3,776.08CHRISHOLM MARGARET H20,316.45CARREAU ROBERT W & JOHN C1,479.17CHISHOLM MARGARET H20,316.45CARREAU ROBERT W & JOHN C1,479.17CHISHOLM MARGARET H20,316.45CARRIAGE HOUSE INVESTMENTS LTD7,810.88CHRISTO JANICE TRUSTEES5,890.50CARRICK CHERYL E TRUSTEE12,582.57CHURCH BRUCE1,605.45CARROLL MICHAEL P7,084.77CHURCH ON THE CAPE TRUSTEES1,959.65CASE DARREN M491.26CHURCHILL NATALIE ABBOTT6,634.32CASE WENDY B & EDMUND C TRUSTEES13,022.24CIARAMETARO PETER & JEAN5,885.88		9,098.32	CHASE LYNN EDWARD	7,150.99
CARET ELIZABETH R2,633.40CHEESMAN CLAIRE2,315.39CARLSON ELAINE M763.07CHENARD ALFRED J & RHETA1,788.71CARLSON ELAINE M & O'KEEFE NANCY L1,422.96CHEW WILLIAM B & MARGARET D2,726.57CARLSON LARA A1,965.81CHICK CLAYTON B & PATRICIA J3,710.63CARNEY DONALD A9,437.12CHICK CLAYTON B & PATRICIA J3,187.03CARON GERARD A & OLSON GEORGE E TRUSTEES3,689.84CHICK PAUL2,703.47CARON RONALD G JR303.38CHICK PAUL W3,010.70CARPENTER JOHN W & ELLEN S TRUSTEES5,160.54CHICKADEE ENTERPRISES LLC604.45CARPENTER JOHN W & ELLEN S TRUSTEES896.28CHILDRESS ASHLEY1,653.19CARR PAUL D & LYNNE B3,832.29CHILTON JANE E2,156.00CARREAU ROBERT W & JOHN C1,479.17CHISHOLM MARGARET H20,316.45CARREAU ROBERT W & JOHN C1,479.17CHISHOLM MARGARET H20,316.45CARRIAGE HOUSE INVESTMENTS LTD7,810.88CHRISTO JANICE TRUSTEES5,890.50CARRICK CHERYL E TRUSTEE12,582.57CHURCH BRUCE1,605.45CARROLL MICHAEL P7,084.77CHURCH ON THE CAPE TRUSTEES1,959.65CASE DARREN M491.26CHURCHILL NATALIE ABBOTT6,634.32CASE WENDY B & EDMUND C TRUSTEES13,022.24CIARAMETARO PETER & JEAN5,885.88	CARDIN CAROLYN JVC & RAYMOND J	2,544.08	CHASE LYNN EDWARD	3,397.24
CARET ELIZABETH R2,633.40CHEESMAN CLAIRE2,315.39CARLSON ELAINE M763.07CHENARD ALFRED J & RHETA1,788.71CARLSON ELAINE M & O'KEEFE NANCY L1,422.96CHEW WILLIAM B & MARGARET D2,726.57CARLSON LARA A1,965.81CHICK CLAYTON B & PATRICIA J3,710.63CARNEY DONALD A9,437.12CHICK CLAYTON B & PATRICIA J3,187.03CARON GERARD A & OLSON GEORGE E TRUSTEES3,689.84CHICK PAUL2,703.47CARON RONALD G JR303.38CHICK PAUL W3,010.70CARPENTER JOHN W & ELLEN S TRUSTEES5,160.54CHICKADEE ENTERPRISES LLC604.45CARPENTER JOHN W & ELLEN S TRUSTEES896.28CHILDRESS ASHLEY1,653.19CARR PAUL D & LYNNE B3,832.29CHILTON JANE E2,156.00CARREAU ROBERT W & JOHN C1,479.17CHISHOLM MARGARET H20,316.45CARREAU ROBERT W & JOHN C1,479.17CHISHOLM MARGARET H20,316.45CARRIAGE HOUSE INVESTMENTS LTD7,810.88CHRISTO JANICE TRUSTEES5,890.50CARRICK CHERYL E TRUSTEE12,582.57CHURCH BRUCE1,605.45CARROLL MICHAEL P7,084.77CHURCH ON THE CAPE TRUSTEES1,959.65CASE DARREN M491.26CHURCHILL NATALIE ABBOTT6,634.32CASE WENDY B & EDMUND C TRUSTEES13,022.24CIARAMETARO PETER & JEAN5,885.88	CARDIN RAYMOND J & CAROLYN J	2,182.18	CHASE STEPHEN P TRUSTEE	5,771.15
CARLSON ELAINE M763.07CHENARD ALFRED J & RHETA1,788.71CARLSON ELAINE M & O'KEEFE NANCY L1,422.96CHEW WILLIAM B & MARGARET D2,726.57CARLSON LARA A1,965.81CHICK CLAYTON B & PATRICIA J3,710.63CARNEY DONALD A9,437.12CHICK CLAYTON B & PATRICIA J3,187.03CARON GERARD A & OLSON GEORGE E TRUSTEES3,689.84CHICK PAUL2,703.47CARON RONALD G JR303.38CHICK PAUL W3,010.70CARPENTER JOHN W & ELLEN S TRUSTEES5,160.54CHICKADEE ENTERPRISES LLC604.45CARPENTER JOHN W & ELLEN S TRUSTEES896.28CHILDRESS ASHLEY1,653.19CARR PAUL D & LYNNE B3,832.29CHILTON JANE E2,156.00CARREAU ROBERT W & JOHN C3,776.08CHISHOLM MARGARET H20,316.45CARREAU ROBERT W & JOHN C1,479.17CHISHOLM PAUL D & EILEEN TRUSTEES5,890.50CARRIAGE HOUSE INVESTMENTS LTD7,810.88CHRISTO JANICE TRUSTEE3,160.08CARRICK CHERYL E TRUSTEE12,582.57CHURCH BRUCE1,605.45CARROLL MICHAEL P7,084.77CHURCH ON THE CAPE TRUSTEES1,959.65CASE DARREN M491.26CHURCHILL NATALIE ABBOTT6,634.32CASE WENDY B & EDMUND C TRUSTEES13,022.24CIARAMETARO PETER & JEAN5,885.88	CARET ELIZABETH R		CHEESMAN CLAIRE	
CARLSON ELAINE M & O'KEEFE NANCY L1,422.96CHEW WILLIAM B & MARGARET D2,726.57CARLSON LARA A1,965.81CHICK CLAYTON B & PATRICIA J3,710.63CARNEY DONALD A9,437.12CHICK CLAYTON B & PATRICIA J3,187.03CARON GERARD A & OLSON GEORGE E TRUSTEES3,689.84CHICK PAUL2,703.47CARON RONALD G JR303.38CHICK PAUL W3,010.70CARPENTER JOHN W & ELLEN S TRUSTEES5,160.54CHICK ADEE ENTERPRISES LLC604.45CARPENTER JOHN W & ELLEN S TRUSTEES896.28CHILDRESS ASHLEY1,653.19CARR PAUL D & LYNNE B3,832.29CHILTON JANE E2,156.00CARREAU ROBERT W & JOHN C3,776.08CHISHOLM MARGARET H20,316.45CARREAU ROBERT W & JOHN C1,479.17CHISHOLM MARGARET H20,316.45CARRIAGE HOUSE INVESTMENTS LTD7,810.88CHRISTO JANICE TRUSTEES5,890.50CARRIAGE HOUSE INVESTMENTS LTD7,810.88CHRISTO JANICE TRUSTEES1,605.45CARROLL MICHAEL P7,084.77CHURCH BRUCE1,605.45CARROLL MICHAEL P7,084.77CHURCH ON THE CAPE TRUSTEES1,959.65CASE DARREN M491.26CHURCHILL NATALIE ABBOTT6,634.32CASE WENDY B & EDMUND C TRUSTEES13,022.24CIARAMETARO PETER & JEAN5,885.88				
CARLSON LARA A1,965.81CHICK CLAYTON B & PATRICIA J3,710.63CARNEY DONALD A9,437.12CHICK CLAYTON B & PATRICIA J3,187.03CARON GERARD A & OLSON GEORGE E TRUSTEES3,689.84CHICK PAUL2,703.47CARON RONALD G JR303.38CHICK PAUL W3,010.70CARPENTER JOHN W & ELLEN S TRUSTEES5,160.54CHICKADEE ENTERPRISES LLC604.45CARPENTER JOHN W & ELLEN S TRUSTEES896.28CHILDRESS ASHLEY1,653.19CARR PAUL D & LYNNE B3,832.29CHILTON JANE E2,156.00CARREAU ROBERT W & JOHN C3,776.08CHISHOLM MARGARET H20,316.45CARREAU ROBERT W & JOHN C1,479.17CHISHOLM PAUL D & EILEEN TRUSTEES5,890.50CARRIAGE HOUSE INVESTMENTS LTD7,810.88CHRISTO JANICE TRUSTEE3,160.08CARRICK CHERYL E TRUSTEE12,582.57CHURCH BRUCE1,605.45CARROLL MICHAEL P7,084.77CHURCH ON THE CAPE TRUSTEES1,959.65CASE DARREN M491.26CHURCHILL NATALIE ABBOTT6,634.32CASE WENDY B & EDMUND C TRUSTEES13,022.24CIARAMETARO PETER & JEAN5,885.88				
CARNEY DONALD A9,437.12CHICK CLAYTON B & PATRICIA J3,187.03CARON GERARD A & OLSON GEORGE E TRUSTEES3,689.84CHICK PAUL2,703.47CARON RONALD G JR303.38CHICK PAUL W3,010.70CARPENTER JOHN W & ELLEN S TRUSTEES5,160.54CHICKADEE ENTERPRISES LLC604.45CARPENTER JOHN W & ELLEN S TRUSTEES896.28CHILDRESS ASHLEY1,653.19CARR PAUL D & LYNNE B3,832.29CHILTON JANE E2,156.00CARREAU ROBERT W & JOHN C3,776.08CHISHOLM MARGARET H20,316.45CARREAU ROBERT W & JOHN C1,479.17CHISHOLM PAUL D & EILEEN TRUSTEES5,890.50CARRIAGE HOUSE INVESTMENTS LTD7,810.88CHRISTO JANICE TRUSTEE3,160.08CARRICK CHERYL E TRUSTEE12,582.57CHURCH BRUCE1,605.45CARROLL MICHAEL P7,084.77CHURCH ON THE CAPE TRUSTEES1,959.65CASE DARREN M491.26CHURCHILL NATALIE ABBOTT6,634.32CASE WENDY B & EDMUND C TRUSTEES13,022.24CIARAMETARO PETER & JEAN5,885.88				
CARON GERARD A & OLSON GEORGE E TRUSTEES3,689.84CHICK PAUL2,703.47CARON RONALD G JR303.38CHICK PAUL W3,010.70CARPENTER JOHN W & ELLEN S TRUSTEES5,160.54CHICKADEE ENTERPRISES LLC604.45CARPENTER JOHN W & ELLEN S TRUSTEES896.28CHILDRESS ASHLEY1,653.19CARR PAUL D & LYNNE B3,832.29CHILTON JANE E2,156.00CARREAU ROBERT W & JOHN C3,776.08CHISHOLM MARGARET H20,316.45CARREAU ROBERT W & JOHN C1,479.17CHISHOLM PAUL D & EILEEN TRUSTEES5,890.50CARRIAGE HOUSE INVESTMENTS LTD7,810.88CHRISTO JANICE TRUSTEE3,160.08CARRICK CHERYL E TRUSTEE12,582.57CHURCH BRUCE1,605.45CARROLL MICHAEL P7,084.77CHURCH ON THE CAPE TRUSTEES1,959.65CASE DARREN M491.26CHURCHILL NATALIE ABBOTT6,634.32CASE WENDY B & EDMUND C TRUSTEES13,022.24CIARAMETARO PETER & JEAN5,885.88				
CARON RONALD G JR303.38CHICK PAUL W3,010.70CARPENTER JOHN W & ELLEN S TRUSTEES5,160.54CHICKADEE ENTERPRISES LLC604.45CARPENTER JOHN W & ELLEN S TRUSTEES896.28CHILDRESS ASHLEY1,653.19CARR PAUL D & LYNNE B3,832.29CHILTON JANE E2,156.00CARREAU ROBERT W & JOHN C3,776.08CHISHOLM MARGARET H20,316.45CARREAU ROBERT W & JOHN C1,479.17CHISHOLM PAUL D & EILEEN TRUSTEES5,890.50CARRIAGE HOUSE INVESTMENTS LTD7,810.88CHRISTO JANICE TRUSTEE3,160.08CARRICK CHERYL E TRUSTEE12,582.57CHURCH BRUCE1,605.45CARROLL MICHAEL P7,084.77CHURCH ON THE CAPE TRUSTEES1,959.65CASE DARREN M491.26CHURCHILL NATALIE ABBOTT6,634.32CASE WENDY B & EDMUND C TRUSTEES13,022.24CIARAMETARO PETER & JEAN5,885.88				
CARPENTER JOHN W & ELLEN S TRUSTEES5,160.54CHICKADEE ENTERPRISES LLC604.45CARPENTER JOHN W & ELLEN S TRUSTEES896.28CHILDRESS ASHLEY1,653.19CARR PAUL D & LYNNE B3,832.29CHILTON JANE E2,156.00CARREAU ROBERT W & JOHN C3,776.08CHISHOLM MARGARET H20,316.45CARREAU ROBERT W & JOHN C1,479.17CHISHOLM PAUL D & EILEEN TRUSTEES5,890.50CARRIAGE HOUSE INVESTMENTS LTD7,810.88CHRISTO JANICE TRUSTEE3,160.08CARRICK CHERYL E TRUSTEE12,582.57CHURCH BRUCE1,605.45CARROLL MICHAEL P7,084.77CHURCH ON THE CAPE TRUSTEES1,959.65CASE DARREN M491.26CHURCHILL NATALIE ABBOTT6,634.32CASE WENDY B & EDMUND C TRUSTEES13,022.24CIARAMETARO PETER & JEAN5,885.88				,
CARPENTER JOHN W & ELLEN S TRUSTEES896.28CHILDRESS ASHLEY1,653.19CARR PAUL D & LYNNE B3,832.29CHILTON JANE E2,156.00CARREAU ROBERT W & JOHN C3,776.08CHISHOLM MARGARET H20,316.45CARREAU ROBERT W & JOHN C1,479.17CHISHOLM PAUL D & EILEEN TRUSTEES5,890.50CARRIAGE HOUSE INVESTMENTS LTD7,810.88CHRISTO JANICE TRUSTEE3,160.08CARRICK CHERYL E TRUSTEE12,582.57CHURCH BRUCE1,605.45CARROLL MICHAEL P7,084.77CHURCH ON THE CAPE TRUSTEES1,959.65CASE DARREN M491.26CHURCHILL NATALIE ABBOTT6,634.32CASE WENDY B & EDMUND C TRUSTEES13,022.24CIARAMETARO PETER & JEAN5,885.88				
CARR PAUL D & LYNNE B         3,832.29         CHILTON JANE E         2,156.00           CARREAU ROBERT W & JOHN C         3,776.08         CHISHOLM MARGARET H         20,316.45           CARREAU ROBERT W & JOHN C         1,479.17         CHISHOLM MARGARET H         20,316.45           CARRIAGE HOUSE INVESTMENTS LTD         7,810.88         CHRISTO JANICE TRUSTEE         3,160.08           CARRICK CHERYL E TRUSTEE         12,582.57         CHURCH BRUCE         1,605.45           CARROLL MICHAEL P         7,084.77         CHURCH ON THE CAPE TRUSTEES         1,959.65           CASE DARREN M         491.26         CHURCHILL NATALIE ABBOTT         6,634.32           CASE WENDY B & EDMUND C TRUSTEES         13,022.24         CIARAMETARO PETER & JEAN         5,885.88				
CARREAU ROBERT W & JOHN C3,776.08CHISHOLM MARGARET H20,316.45CARREAU ROBERT W & JOHN C1,479.17CHISHOLM PAUL D & EILEEN TRUSTEES5,890.50CARRIAGE HOUSE INVESTMENTS LTD7,810.88CHRISTO JANICE TRUSTEE3,160.08CARRICK CHERYL E TRUSTEE12,582.57CHURCH BRUCE1,605.45CARROLL MICHAEL P7,084.77CHURCH ON THE CAPE TRUSTEES1,959.65CASE DARREN M491.26CHURCHILL NATALIE ABBOTT6,634.32CASE WENDY B & EDMUND C TRUSTEES13,022.24CIARAMETARO PETER & JEAN5,885.88				
CARREAU ROBERT W & JOHN C1,479.17CHISHOLM PAUL D & EILEEN TRUSTEES5,890.50CARRIAGE HOUSE INVESTMENTS LTD7,810.88CHRISTO JANICE TRUSTEE3,160.08CARRICK CHERYL E TRUSTEE12,582.57CHURCH BRUCE1,605.45CARROLL MICHAEL P7,084.77CHURCH ON THE CAPE TRUSTEES1,959.65CASE DARREN M491.26CHURCHILL NATALIE ABBOTT6,634.32CASE WENDY B & EDMUND C TRUSTEES13,022.24CIARAMETARO PETER & JEAN5,885.88	CARR PAUL D & LYNNE B	3,832.29	CHILTON JANE E	2,156.00
CARREAU ROBERT W & JOHN C1,479.17CHISHOLM PAUL D & EILEEN TRUSTEES5,890.50CARRIAGE HOUSE INVESTMENTS LTD7,810.88CHRISTO JANICE TRUSTEE3,160.08CARRICK CHERYL E TRUSTEE12,582.57CHURCH BRUCE1,605.45CARROLL MICHAEL P7,084.77CHURCH ON THE CAPE TRUSTEES1,959.65CASE DARREN M491.26CHURCHILL NATALIE ABBOTT6,634.32CASE WENDY B & EDMUND C TRUSTEES13,022.24CIARAMETARO PETER & JEAN5,885.88	CARREAU ROBERT W & JOHN C	3,776.08	CHISHOLM MARGARET H	20,316.45
CARRIAGE HOUSE INVESTMENTS LTD7,810.88CHRISTO JANICE TRUSTEE3,160.08CARRICK CHERYL E TRUSTEE12,582.57CHURCH BRUCE1,605.45CARROLL MICHAEL P7,084.77CHURCH ON THE CAPE TRUSTEES1,959.65CASE DARREN M491.26CHURCHILL NATALIE ABBOTT6,634.32CASE WENDY B & EDMUND C TRUSTEES13,022.24CIARAMETARO PETER & JEAN5,885.88	CARREAU ROBERT W & JOHN C	1,479.17	CHISHOLM PAUL D & EILEEN TRUSTEES	
CARRICK CHERYL E TRUSTEE         12,582.57         CHURCH BRUCE         1,605.45           CARROLL MICHAEL P         7,084.77         CHURCH ON THE CAPE TRUSTEES         1,959.65           CASE DARREN M         491.26         CHURCHILL NATALIE ABBOTT         6,634.32           CASE WENDY B & EDMUND C TRUSTEES         13,022.24         CIARAMETARO PETER & JEAN         5,885.88				
CARROLL MICHAEL P7,084.77CHURCH ON THE CAPE TRUSTEES1,959.65CASE DARREN M491.26CHURCHILL NATALIE ABBOTT6,634.32CASE WENDY B & EDMUND C TRUSTEES13,022.24CIARAMETARO PETER & JEAN5,885.88				
CASE DARREN M491.26CHURCHILL NATALIE ABBOTT6,634.32CASE WENDY B & EDMUND C TRUSTEES13,022.24CIARAMETARO PETER & JEAN5,885.88				
CASE WENDY B & EDMUND C TRUSTEES 13,022.24 CIARAMETARO PETER & JEAN 5,885.88				
		5,201.00		0,200.00

			0 050 54
CIARDELLO JOANNE R	445.06	COLLINS SUSAN A	2,050.51
CICCONE PATRICE M	1,323.63	COLLINS THOMAS & THERESA A	4,525.29
CIDER MILL PRESS BOOK PUBLISHE	30.03	COLONIAL PHARMACY INC	34.11
CIPRIANO JOANNE TRUSTEE	10,709.16	COMEAU JOHN R & JENNIFER A TRUSTEES	1,110.34
CIRIELLO PETER W	7,221.83	COMEAU JOHN R & JENNIFER A TRUSTEES	3,531.99
CIT FINANCE LLC	36.34	COMEAU PAUL L & JERON L TRUSTEES	1,874.95
CLARK ALEXANDER S	1,558.48	COMERFORD CHARLES P & SHEILA F TRUSTEES	9,236.15
CLARK CALEB J	587.51	COMPAGNA TYLER N	860.86
CLARK EDWARD RUSSELL & SUSAN	1,984.29	CONATY HELEN M & JEAN A	5,017.32
CLARK ERIC A & MARIA BEAUDOIN	2,849.77	CONDON JAYNE R	2,027.41
CLARK JEANNE Y	2,866.71	CONDON MARIE C TRUSTEE	4,255.02
CLARK JEFFERY J TRUSTEE	3,776.08	CONDON MICHAEL J	2,363.90
C-LARK LLC	12,852.84	CONDON SUSAN	1,229.69
CLARK MARIEL	14,797.09	CONIARIS DEAN & ELLEN	1,775.62
CLARK MARLEEN E LIVING TRUST	4,848.69	CONKEY CHRISTOPHER TRUSTEE	1,251.25
CLARK ROBERT G JR & ELAINE B	1,083.39	CONLEY JOSEPH G	2,604.14
CLARK SUSAN S	6,040.65	CONLEY RONALD G & DEBORAH A	3,306.38
CLARKE DAVID & HACKETT GAIL S	7,402.01	CONNELLY THOMAS H & CYNTHIA M	4,557.63
CLASBY MIRIAM LIFE TENANCY	3,842.30	CONNOLLY EDWARD J	1,505.35
CLAUS WILLIAM C	348.04	CONNOLLY JAMES G	1,061.83
CLAUS WILLIAM C	4,081.00	CONNORS JAMES P & SANDRA A	4,651.57
CLAWSON JAMES E & LINDA L	3,986.29	CONNORS WILLIAM G & PAULA DROZDAL	3,104.64
CLEMENT CYNTHIA	4,456.76	CONROD BEVERLY E & SCOTT	4,688.53
CLINTON JOHN L & ROCHELLE A TRUSTEES	4,676.21	CONVERY ROBERT F	3,332.56
CLIVEDEN LLC	1,258.18	CONVERY TIMOTHY M	1,620.08
CLOUGH LEWIS B	1,628.55	CONWAY DAVID R & ALICE V	2,492.49
CLUFF ARNOLD & DOROTHY ANN	1,152.69	CONYERS SHERRI & MOORE DAVID	923.23
CLUFF ARNOLD R	73.92	COOK CAROL G	2,204.51
CLUFF ARNOLD R	654.50	COOK FRANK & BARBARA	1,566.18
CLUFF JAMES P	3,315.62	COOK JON P	1,926.54
CLUFF JOHN N	719.18	COOK NANCY L	1,744.05
CLUFF JOHN N & JANET L	1,550.78	COOK RICHARD F JR & STEPHINE K	4,820.20
CLUFF JOHN N JR & LINDA B	1,394.47	COOK TIMOTHY H	832.37
CLUFF MILDRED M	1,573.11	COOKE DANIEL N & RUTH E	2,822.05
CLUFF NAHUM JOHN & DARLENE	768.46	COOKE EUGENE L III	5,898.20
CLUFF TODD A & CHERILYNN L	1,634.71	COONEY SHIRLEY W	7,359.66
CLUFF WILBUR C	402.71	COOPER AARON & EMILY TRUSTEES	12,226.06
CLUFF WILBUR JR		COOPER EBAN	,
	2,453.22		9,091.39
CMAYLO MARK R & KATHRINE L	3,005.31	COOPER GREGORY E & CHRISTOPHER E	4,235.00
COATUE PARTNERS LP	2,272.27	COPPOLA FAMILY REALTY TRUST	12,014.31
COBURN DONALD W JR	5,081.23	COPPOLA FAMILY REALTY TRUST	12,623.38
COBURN PHILLIP C & KELLY A	6,449.52	COPPOLA JOHN FRANK SR & JOHN FRANK JR	1,292.06
COCA-COLA BOTTLING CO	79.85	COPPOLA JOHN JR	12,136.74
COCKFIELD ELINOR M	3,498.11	CORELLE RICHARD & LAUREL S TRUSTEES	9,706.62
COFFIN CHRISTOPHER J & GERALDINE HEALY	4,141.83	CORRADO ANTHONY A & BERNADETTE A	2,245.32
COHEN J SOLOMON & COFER DORCAS H	4,824.05	CORSIE HOLDINGS LLC	1,375.22
COHEN LEE S	3,790.71	CORSIE PAMELA & MICHAEL	2,383.92
COLBY JUDITH RICE	5,311.46	CORSIE STACY A & MICHAEL S	2,990.68
COLDRECK HARRY IV & JULIETTE	3,036.11	CORTI JOY A TRUSTEE	8,316.00
COLE DEBORAH M	1,439.90	COSTA ALLEGRA	8,651.72
COLE DIANE J TRUSTEE	3,175.48	COSTA COTTAGE LLC	2,883.65
COLINET CHRISTOPHE CC	2,276.12	COSTELLO NICHOLAS C	170.48
COLLINS JOHN C	645.26	COTE SALLY ANN	1,446.83
COLLINS KEVIN W & PAULA M	2,365.44	COTTER JOHN J & NORMA J TRUSTEES	4,124.89
COLLINS MONIQUE D	4,175.71	COTTER SHANNON M	1,660.89
COLLINS NEIL P & NANCY P	3,400.32	COTTMAN CLARENCE III & CARON F	13,863.08
COLLINS ROBERT A & ADAMS KATHLEEN M	2,037.42	COUTURE STEPHEN & VIOLETTE SUSAN	3,690.61
	,		

COVEL WILLIAM P	2,399.32	DANIS GEORGE C & MARILYN Y	2,381.61
COVERT JODY	5,707.24	DARDIA GARY & JANET L	2,825.90
COVESIDE RESORT	1,166.55	DASCOULIAS REVOCABLE LIVING TRUST	2,486.33
COVESIDE RESORT LLC	12,709.62	DAVIES BRIAN F & PATRICIA E TRUSTEES	8,220.52
COWLES HAROLD & BROWN KIM TRUSTEES	1,928.08	DAVIS BEVERLY& LITCHFIELD RICK	35.73
COWLES HAROLD & BROWN KIM TRUSTEES	2,079.77	DAVIS BLAKESLEE G	2,440.13
COWLEY WINIFRED E	1,921.15	DAVIS CHARLENE D	1,795.64
COX KATHLEEN A	2,162.93	DAVIS CHERYL B	2,296.14
COX KAY H	12,276.88	DAVIS CHRISTOPHER T & GAIL	2,399.32
COYLE LAWRENCE T & ROSE M	2,176.02	DAVIS DEBORAH D	4,007.85
COYNE JOHN E & ROBIN A	5,189.80	DAVIS JEFFREY S & PAMELA A	2,132.13
CRANDALL DAVID J & CONSTANCE M	3,132.36	DAVIS KIRK W & SHELLY D	623.70
CRAVINGS LLC	2,408.56	DAVIS KIRK W & SHELLY D	819.28
CRAWFORD CLARK A TRUSTEE	425.81	DAVIS RICHARD A & SHERYL D	5,331.48
CRAWFORD JOAN D & RALPH J	3,160.08	DAVIS ROBERT E	7,104.02
CRAWFORD LORI & BRIAN	2,493.26	DAVIS STEPHEN	736.12
CRELAN JOSEPHINE ELLEN	4,394.39	DAY ALAN & CARLENE	1,790.25
CRONE PENNY B & FORNEY MARK A	4,746.28	DAY MICHAEL M	1,446.83
CROW CHARLES E & ELAINE M ET AL		DAY MICHAEL M & PHILLIPS-DAY CHERYL A	932.47
	2,159.08		
CROW ELAINE MARY & DIANA ET AL	1,131.13	DAY RICHARD G & SANDRA E TRUSTEES	2,655.73
CROWE MARY ELLEN TRUSTEE	2,881.34	DAY SQUARE REALTY TRUST	6,377.91
CROWLEY ROBERT E	124.74	DAYDREAMER NOMINEE TRUST	2,176.79
CUCCHIARA VINCENT D & FRANCES L	27,253.38	DE LAGE LANDEN OPERATIONAL SER	43.97
CUDDY WILLIAM J & LEE	2,156.00	DEBENEDICTS LAURA	1,489.18
CULLEN DIANE B	9,206.12	DEBENEDICTS TERESA	6,073.76
CULOT LOUIS J JR & MACK CHELSEA M	4,713.17	DECHIAZZA JOSEPH P & VICKI F	2,658.04
CUMMINGS WILLIAM M	3,080.77	DEERE CREDIT INC	2,207.51
CUMMINGS WILLIAM M	886.27	DEFEUDIS GENE J	19,300.82
CUNNIFF J M JR & ELIZABETH E	2,026.64	DEFILIPP CHRISTINA ANN	1,754.83
CUNNIFF JOSEPH TRUSTEE	4,355.12	DELHOME ROBERT	9,896.81
CUP AND SAUCER LLC	10,181.71	DEMARCO DOUGLAS	2,936.78
CURATOLA JOHN M & KNOWLTON LESA C	2,316.93	DEMARRE JAMES P & CHERYL B	4,224.22
CURRAN KEVIN R & PRUDENCE M	5,150.53	DEMARRE KATHLEEN A	
			4,139.52
CURRY HELEN A	2,832.06	DEMEY FRANCOIS & LEPPENS YVONNE	3,826.13
CURTIS JOYCE E	4,849.46	DEMPSEY JANE ELIZABETH	3,107.72
CURTIS KYMARA M	5,973.66	DEMPSEY RICHARD P & PATRICIA M	3,321.01
CUTONE ROBERT & FORSMAN JENNIFER ANN	2,759.68	DENNIS ROBERT & MARJORIE TRUSTEES	7,051.66
CYR IRENE TRUSTEE	4,377.45	DENOIA MARC	2,390.85
CZARNOWSKI STEPHEN & VIRGINIA M	2,463.23	DEPREZ PETER G SR & PAMELA J	8,911.98
DAGGETT ALLEN A & WANDA L	3,192.42	DEROCHE ALICE B & JOHN W	2,307.69
DAGGETT ALLEN A & WANDA L	72.38	DERRAH SEAN A & MICHELLE T	1,061.83
DAGGETT JOHN R	1,154.23	DERSHAM CHARMAINE C & GEORGE H	1,380.61
DAGGETT JOHN R	846.23	DERVIS DONALD & CHARMOY STANLEY TRUSTEES	2,436.28
DAGGETT JOHN R	1,489.95	DESALVIO DONALD R & KRAMER JODI L	3,022.25
DAGGETT JOHN R	448.91	DESANTIS PATRICK L & MARGARET A	4,074.07
DAGGETT JOHN R & WANDA C	2,929.08	DESCHENES JANET D	11,798.71
	1,699.39	DESCHENES-MARLEY DENISE M	4,234.23
DAHER KENNETH E & MARY ELIZABETH	8,244.39	DESHAIES ERIC M	3,576.65
DAILY ROSE D & FRANCIS F	4,347.42	DESOUSA LEONARD ANTHONY	1,363.67
DAKERS DANA O & BELIK BARBARA I	2,941.40	DESROCHERS LEE P & DELPHINE R	2,015.09
DAKERS HUGH B JR & WOGAN KAREN L	3,051.51	DESROSIERS BRIAN J TRUSTEE	2,534.84
DAKIN MICHAEL N & MAKA ANNE E	9,839.06	DETESO PETER W	1,724.03
DALEY CYNTHIA C & LEO H	17,106.32	DEVAUL WILLIAM D	1,726.34
DAMADU USA LTD	2,717.33	DEVEAU JOSEPH E & RENDICH KATHLEEN	3,397.24
DAN VIEHMANN LANDSCAPING INC	2.70	DEVINE ANDREW T & DOROTHY F	3,127.74
DANCKERT GAIL E	5,951.33	DEVORONINE PHYLLIS J & BERNARD J	3,588.97
DANE STEPHEN T & PATRICIA W	1,714.79	DEXTER GEORGE O III & ELLEN	3,073.07
	, <b>.</b>		-,

	4 005 00		
DIBELLA CECILIA M	4,235.00	DOW MICHELLE A & GEORGE F	1,118.81
DICESARE HELENE F & MORGAN JOHN M	3,856.16	DOWD MICHAEL R & TRACI C	2,695.77
DICEY DOUGLAS E & JANET F TRUSTEES	1,660.12	DOWLING JESSE W & JENNIFER	4,253.48
DICKENS RUE F TRUSTEE	4,101.79	DOWNING MARK C & BLACK MARY C	4,781.70
DICKINSON JOANNE & JOHN CO TRUSTEES	994.07	DOWNS EVA M	3,888.50
DICKINSON JOANNE & JOHN CO TRUSTEES	820.82	DOYLE GREGORY & ANN MARIE	1,254.33
DICKINSON JOANNE & JOHN CO TRUSTEES	2,810.50	DOYON ERICA L	4,896.43
DICKINSON JOANNE & JOHN CO TRUSTEES	611.38	DRAGHETTI MATTHEW J & MICHELLE L	3,803.03
DICKSON DAVID M JR & AMELIA DEL RIO	13,514.27	DRAKE HILL COMPANY	842.38
DICOSTANZO JERANE	11,808.72	DRAKE JOHN D & DELIA R	4,007.85
DIDONATO TORRY J	2,695.77	DRALEAU STEVEN L & GILLIAN A	3,251.71
DIGESER NANCY J	5,822.74	DREW DIANE E	1,540.00
DIGREGORIO MICHAEL E & DIANNA L	2,296.14	DREW GIA ALEXANDRA	2,239.93
DILLON ROBERT E & JOANNA C	3,927.77	DREW LAWRENCE D & KATHLEEN	994.84
DIMOLA LOUIS J	2,853.62	DRIES LISA M H	58.52
DINARDO ANGELO & JEANNE	5,091.24	DRIES WILLIAM & LISA M H	4,740.12
DINARDO GREGG W & ALLISON A	4,536.07	DRINON DANIEL J & JUDITH	2,641.10
DINYARI SARA C	2,474.01	DRISCOLL SEAN S & FREDO GREGORY S	2,882.11
DIPIETRO PAUL & ELEANOR	2,550.24	DRIVER MARGARETE K M IRREVOCABLE MARITAL	4,906.44
DIRECTV INC	85.16	DROMGOOLE JOHN & CAROL ANN	2,387.77
DISALVO DOMINIC J & CYNTHIA A TRUSTEES	21,537.67	DSQ PROPERTIES LLC	3,063.06
DISH NETWORK	47.43	DUBAY ADAM & JENNIFER	4,129.51
DITTAMI LOUIS J & PATRICIA T	1,025.64	DUBEY ANNE M	1,265.88
DK VENTURES LLC	5,692.61	DUCHEMIN JEFFREY	3,190.11
DOBSON LAURIE	1,995.07	DUCHEMIN PAUL & JOANNE	1,190.42
DOCK SQUARE CLOTHIER	42.20	DUFFIELD JAMES E III & SUZANNE E	1,054.13
DOE STEPHEN G & ANN K	2,358.51	DUFFY FRANCIS JAMES & NOEL S	13,219.36
DOHERTY LEITH C & SCOTT C	518.21	DUFFY JAMES H TRUSTEE	4,655.42
DOLBEARE LORRAINE A	4,700.85	DUFFY TAYLOR & MEGAN	4,530.68
DOLBY SANDRA G & O'BRIEN CHRISTINA D	1,153.46	DUFOE APRIL	2,960.65
DOLINSKY GARY N & ANNE E	1,580.04	DUFOE APRIL R & MARK C	2,500.05 5,546.31
DOLLARD PETER A & WESTBROOK MERLE A	3,410.33	DUFOSSE RICHARD F & PATRICIA B	2,704.24
DOMBROWSKI SCOTT A & KAREN MK	3,718.33	DUGAN WILLIAM H TRUSTEE	4,625.39
DOMIJAN-BRINDLE NANCY C	5,510.12	DUKAKIS PATRICIA L TRUSTEE	3,167.01
DOMINE ROBERT M & CYNTHIA	7,375.06	DULEY BRIGITTE I	2,427.81
DOMINE ROBERT M & CYNTHIA HALL	110.88	DUNCAN BARBARA J	6,398.70
DONAGHY MICHAEL RS & VICTORIA L	4,770.92	DUNCAN GREGORY & LAURA	1,771.00
DONAHUE ROBERT E & GAYLE M	4,751.67	DUNCAN JANE E	1,914.99
DONESKI DAVID J & SANDRA D	2,834.37	DUNEGAN WILLIAM S	1,774.08
DONOVAN BRENDAN R & MARION L	8,279.81	DUNKLEY KAREN E	1,489.18
DONOVAN BRENDAN N & MARION L DONOVAN ELAINE M TRUSTEE	3,183.95	DUPRAS ARLENE STIRK TRUSTEE	4,956.49
DONOVAN ELAINE M TROSTEE DONOVAN HEATHER J & JONES RALPH E III	2,454.76	DURCAN TRACY L TRUSTEE	4,930.49 5,738.04
DONOVAN HEATHER J & JONES RALFT E III DONOVAN JOSEPH J & JENNIFER R	2,454.70	DURHEIMER DONALD K & REID SUSAN	660.66
DORAN PAUL R & DENISE R TRUSTEES	4,378.99	DURKIN WILLIAM & DONNA	
	,		1,533.07
DORAN WILLIAM M & SUSAN L	11,325.16 3,020.71	DURRELL PHILIP F & LOUISE A	1,602.37 2,423.96
DORMAN SHARON L & TURNER HERMAN E JR DORMAN SHARON L TRUSTEE	,	DUSSAULT JAMES R & CYNTHIA A	,
	2,383.92		3,795.33
	5,444.67	DWORKIN GERALD M & DONNA J	1,367.52
	1,776.39	DWYER ROBERT & SABADIE FRANCISCA A	5,419.26
	1,989.68	DWYER WALTER T & TERRI L	5,271.42
	2,251.48	DYER KERRY F & PATTI J	4,494.49
DOUBLEDAY ELLEN L	2,528.68	DYKEMAN CHRISTOPHER C & LINDA S	3,264.80
DOUGHTY JAY & LORI	1,084.16	EAGLESON JON	5,949.02
DOW ANGUS & PATRICIA J	1,139.60		21,979.65
	1,472.24	EASTWOOD FAMILY RESIDENCE TRUST	10,545.15
DOW GEORGE F DOW KIM	2,316.93 991.76	EATON DAVID L & SCULLY-EATON JENNIFER L	12,077.45
	331.70	EATON DEBORAH H	1,931.93

EATON FRED & HARRIETT S	3,034.57	EVEREST SUSAN	5,464.69
EATON GARY	843.15	FAESSLER WILLY A & JANICE M	1,941.94
EATON REBECCA C	3,894.66	FAIRBANKS ROBERT D & MARIE L	2,053.59
EATON SCOTT D & KATHLEENE O	2,654.96	FAIRCHILD ROBERT B & DIANA M	2,031.26
EATON SCOTT D & KATHLEENE O	66.99	FALCONER JANET E TRUSTEE	1,145.76
ECKFELDT JOHN M & NANCY P	2,015.86	FALLER MELISSA L	2,008.16
EDDLESTON GRAHAM & LAURA	7,272.65	FAMOLARE LEO H & ANNE P	8,390.69
EDMANDS PETER L ET AL	57.75	FANTON ROMA F	3,191.65
EDWARDS JOHN ALAN & MARGARET A	5,827.36	FARMER BRANDON E	1,785.63
EDWARDS MICHAEL & DOLORES A	8,586.27	FARMER COLLEEN A	1,645.49
EGLINTON DAVID G & METTE A	6,342.49	FARR CHRISTOPHER J	2,165.24
EISELEN THEODORE W & LOUISE	1,809.50	FARRELL ISLAND LLC	1,438.36
EISELEN THEODORE W & LOUISE	52.36	FARRELL NANCY	1,064.14
EISENBERG ROBERT B & LESLIE A TRUSTEES	15,453.13	FARRELL THOMAS J	4,630.78
EISING PETER A & SUSANNE	5,243.70	FAULKNER JAMES M	4,281.97
ELDRIDGE OLIVE C	2,453.22	FAULKNER JAMES M & NANCY	576.73
ELEVEN HALCYON WAY LLC	1,382.92	FAULKNER JAMES M & NANCY	6,394.85
ELEVEN HALCYON WAY LLC	17,146.36	FAULKNER JAMES M & NANCY J	6,170.01
ELICKER JOAN C TRUSTEE	11,432.96	FAULKNER JAMES M FAMILY EDUCATION TRUST	2,584.89
ELKINGTON CHRISTIAN M & CAROL-LEE	3,155.46	FEATHERMAN SANDRA	2,304.03 5,875.87
ELLIS ALEXANDER III & ROBIN R	1,018.71	FECKO JEFFREY M & STEPHANIE A	5,325.32
ELLIS ALEXANDER III & ROBIN R	2,830.52	FEDERAL HOME LOAN MORTAGE CORPORATION	2,305.38
ELLIS ALEXANDER III & ROBINSON DAVIS			
	6,611.22	FEDERMAN FRANK & LINDA	3,760.68
ELLIS G WILLIAM III & CAROL N TRUSTEES	9,648.10		98.56
ELLIS G WILLIAM III & CAROL N TRUSTEES	4,793.25	FEEHAN JOHN DAVID & KATHRYN	4,851.00
ELLIS NATHAN M & PATRICIA J	6,367.90	FELDMAN MARC D & KING MAUREEN	2,626.47
EMANOUIL JOHN T	2,734.27	FELLENZ PETER & CATHERINE	4,429.04
EMERO ROLAND F TRUSTEE	1,054.13	FERNANDEZ RUTH S	1,268.19
EMERSON CARL R JR & FLORENCE	4,609.99	FERNANDEZ RUTH S	4,976.51
EMERY DAVID J TRUSTEE	3,043.81	FERNANDEZ RUTH S	1,107.26
EMERY GEORGE W & PATRICIA K	3,834.60	FERRARA ROBERT V & DEENA A	1,076.46
EMMONS BARBARA A & TARR DONALD P	2,226.07	FERRARA THOMAS G & PHILOMENA R	3,300.99
EMMONS BETTY	1,766.38	FERRARA THOMAS G & PHILOMENA R	11,698.61
EMMONS ERIC & AMY L	2,070.53	FERRIANI JOHN P & DENISE M	1,550.01
EMMONS GEORGE H & MARY L TRUSTEES	1,060.29	FESSENDEN WENDELL WAYNE II	7,623.00
EMMONS GEORGE H & MARY L TRUSTEES	759.22	FESSENDEN WENDELL WAYNE II	4,559.94
EMMONS GEORGE H & MARY L TRUSTEES	5,824.28	FETZNER REVA S & CHARLES R TRUSTEES	217.91
EMMONS GEORGE H & MARY L TRUSTEES	844.69	FETZNER REVA S & CHARLES R TRUSTEES	3,905.44
EMMONS GEORGE H & MARY TRUSTEES	840.07	FICARRA JAMES & BOONE FICARRA VIRGINIA	3,353.35
EMMONS GROSVENOR B HEIRS	82.39	FICK SUSAN K	1,425.27
EMMONS MARY L TRUSTEE	1,011.78	FIELD JOSEPH T	1,851.08
EMMONS MICHAEL R	2,236.08	FIELD JOSEPH T	3,187.80
EMMONS PAUL & JOAN K	2,058.98	FIFIELD OLIVER & MARY ELLEN TRUSTEES	4,948.79
ENGBORG ALAN R	1,560.02	FILTEAU TIMOTHY J & SANDRA A	1,064.91
ENGEL BARRY V	12,203.73	FINDLAY JOSEPH S	1,882.65
ENGESSER STEWART A	3,023.79	FINE PHILIP E & BAZELMANS GENEVIEVE	1,630.09
EON-HARRIS SHARON A & HARRIS JOHN TRSTEE	5,751.90	FINEMAN STANLEY J	6,662.04
EPSTEIN BRUCE & REBECCA	7,546.00	FINKENBINDER DAVID O & MARY R	3,940.86
ERAKLIS KATHERINE L	16,668.96	FINNEGAN ALICE V	4,478.32
ERB RYAN A & AMANDA J	2,032.03	FINNEGAN JAMES W & JUDITH	4,901.05
ERICKSON PAUL M & JEANETTE R	3,400.32	FINNERAL CHRISTOPHER	14,771.68
ERLICH JASON & DEBORAH	3,014.55	FIORENTINO JACQUELINE	2,212.21
ESCH STEVEN & JULIE	2,645.72	FIRTH MARY E TRUSTEE	1,741.74
ESSER PAIGE	1,843.38	FIRTH ROBERT A TRUSTEE	1,429.12
EVANS CARTER S	10,434.27	FIRTH ROBERT A TRUSTEE	718.41
EVANS WILLIAM B & THERESE N	2,487.87	FISCHER ROBERT	95.87
EVEREST JOHN	1,139.60	FISHING POLE LANE LLC	22,393.91
	,		,

FISHING POLE LANE LLC	10,793.86	FRANCOEUR ROBERT E & DOLORES A	2,162.93
FISHING POLE LANE LLC	525.14	FRANCOEUR RONALD P & DAWN M	2,418.57
FISHING POLE LANE LLC	26,109.93	FRANCOEUR RONALD P JR	3,307.15
FITZEK CANDACE H TRUSTEE	877.80	FRANZ THOMAS A & DIANE T	2,685.76
FITZEK CANDACE H TRUSTEE	7,204.89		
		FRASER ELAINE B	1,361.36
FITZGERALD LAND TRUST	12,830.51	FRASER STUART P & DOROTHY S	4,637.71
FITZGERALD MICHAEL J III & MARILYN A	1,076.46	FRASER TIMOTHY P TRUSTEE	3,211.67
FITZGERALD MICHAEL J III & MARILYN A	6,721.33	FRAWLEY ANDREW & JULIANNE	16,611.21
FITZGERALD MICHAEL J IV	1,065.68	FRECHETTE CARL P & LOUISE	1,760.22
FITZPATRICK EDWARD F & JUNE	3,234.00	FREED TRACI & CORBETT MARK	2,081.31
FITZPATRICK JAMES L & ELIZABETH M	2,137.52	FREEMAN NORENE B TRUSTEE	3,193.19
FITZPATRICK JAN S	9,800.56	FRENI SANTI TRUSTEE	5,031.95
FITZPATRICK JOHN D TRUSTEE	348.81	FRICKER ANN & KENNEY JULIE	1,134.21
FITZPATRICK JOHN D TRUSTEE	736.89	FRIED JAMES W & OTIE ANN TRUSTEES	5,521.67
FITZPATRICK JOHN D TRUSTEE	421.96	FRIEDMAN RENEE TRUSTEE	2,752.75
FITZPATRICK JOHN D TRUSTEE	435.05	FRIESWICK KATHLEEN M	5,206.74
FITZPATRICK JOHN D TRUSTEE	579.04	FRIESWICK WILLIAM O	6,300.14
FITZPATRICK JOHN D TRUSTEE	350.35	FRINK JOHN A	1,617.77
FITZPATRICK MICHAEL G & JANICE A	1,070.30	FRINK PETER H	2,370.83
FITZPATRICK RUTH	4,440.59	FRIOT CHRISTOPHER & JANET	1,791.02
		FRISCHER HARRY & DEBRA KUPPER	,
FLAGG ALYSSA M & TRAVIS W	850.85		5,438.51
FLAHERTY PAUL	2,296.91	FROEHLICH DENISE	2,457.84
FLAVIN LIVING TRUST	2,749.67	FUHRMANN CALVIN & DENISE	3,800.72
FLAVIN-CASEY CATHERINE TRUSTEE	3,542.00	FURLONG CAROLE	1,090.32
FLEETWOOD BP TRUSTEE	4,109.49	FUSCO JOHN & ROBIN L	2,997.61
FLEMING DEIRDRE A	1,720.95	FUSCO LINDA	1,864.17
FLEMING JANICE M	4,526.06	GABLE CHRISTOPHER & JAMIE L	2,743.51
FLETCHER GEORGE P TRUSTEE	2,565.64	GABRIELE RICHARD P TRUSTEE	4,822.51
FLETCHER WARNER S & MARY F	21,298.20	GABRIELIAN KEVIN & MICHELLE	1,862.63
FLEURY PASCAL & KIRSTEN			
	1,060.29	GADBOIS ROGER U	1,831.83
FLINT LINDA C	2,510.20	GAFNER STEFAN & BERGERON CHANTAL	2,216.06
FLORENTINE CORPORATION	1,604.68	GAGNE HOWARD A & SUSAN R	1,934.24
FLYNN SEAN M & AMY S	5,988.29	GAGNON COREY B	2,598.75
FLYNN SEAN M & AMY S	7,643.79	GAGNON GEORGE A & DEBORAH B	2,474.78
FLYNN SIMON A JR ET AL	11,980.43	GAGNON JACQUES L & CAROL M CO-TRUSTEES	10,981.74
FOEHL C ALLEN & SARA H	3,780.70	GAGNON JACQUES L JR	2,343.88
FOGARTY CYNTHIA A	1,291.29	GAL GEORGE D & CINDY A	4,950.33
FOLEY MICHAEL D & ANNE H	5,658.73	GALEAZZI THOMAS J & LYNDA J	1,489.18
FOLEY MICHAEL D & ANNE H	4,276.58	GALLAGHER DAVID W	1,793.33
FOLEY THOMAS J & MARYELLEN	2,216.83	GALLAGHER MARK C & JENNIFER M	3,198.58
FORBES EDWARD K & MARTHA P	4,977.28	GALLAGHER MICHAEL & LINDA	6,707.47
FORD GERALD E & MARILYN B TRUSTEES	5,254.48	GALLAGHER SHEILA A & PATRICIA TRUSTEES	10,039.26
FORMAN FRED J & FORMAN CLARKE JERILYN A	1,386.77	GALLANT JOHN O	10,794.63
FORMAN FRED J & JERILYN CLARKE	1,981.21	GALLIGAN THOMAS J III & ANN C	5,531.68
FORREST WILLIAM D & JULIAN NANCIE M	12,912.90	GANNON STEPHEN D & BARBARA	2,519.44
FORRESTAL KATHLEEN J & LITOWICZ DOUGLAS	2,178.33	GANO RHETT W	5,205.97
FORSBERG ROBERT R & JANE R	5,632.55	GARDINIER NANCY J	1,857.24
FORTIN BLAINE & TRACY E	3,156.23	GARLAND SUZANNE TRUSTEE	5,667.97
FOSSETT BETH & TIMOTHY	5,182.10	GAROTTA CHRISTIAN	3,043.04
FOSTER JANIS M TRUSTEE	1,144.99	GARRETT BRUCE W & BONNIE	3,311.00
FOWLE WALTER C & DANA H	3,301.76	GARSOE PETER B	8,490.79
FOX FREDERICK L TRUST	1,470.70	GARVEY ROBERT J & JANE	6,076.07
FOXBERRY WOODS LLC	3,681.37	GARVEY ROBERT J & JANE C	2,681.91
FRANCIS STEPHEN D TRUSTEE	16,642.01	GASINK DONALD J	875.49
FRANCOEUR DOLORES	137.83	GASINK NANCY C	6,833.75
FRANCOEUR JUDY M	1,352.89	GATES JAMES A TRUSTEE	5,681.83
FRANCOEUR RICHARD L & OKEEMA L	1,958.11	GAUTHIER CHRISTOPHER P & KRISTEN L	4,571.49
	.,		.,0711-10

	0 470 00	00000 0U00NUV	750 44
GAYNOR WILLIAM J & AMY	3,479.63	GOGOS SUSAN V	756.14
GE CAPITAL INFORMATION	19.79	GOLDENFARB BARBARA J & HOWARD A	23,466.52
GEARY CHRISTINE & LIND RICHARD J	2,587.20	GOLDENFARB HOWARD A	4,863.32
GEARY JAMES J & JOYCE ELLEN	1,285.90	GOLINI DONALD J & KATHLEEN E	1,286.67
GELARDI ANTHONY L	104.72	GOMEZ JEANNE	2,631.09
GENEST CHRISTOPHER R & GWEN R	1,724.80	GOMEZ ROBERT & CYNTHIA	3,110.80
GENTSCH LUCILLE	2,090.55	GONNELLA LISA C & ANTHONY J	2,703.47
GEORGE CRAIG L & KATHLEEN F	3,722.18	GONNEVILLE MAURICE G & PRISCILLA J	2,457.07
GEORGITIS JAMES W	33.11	GOOD PATRICIA A	2,613.38
GEORGITIS JAMES W	4,462.15	GOOD TIMOTHY H & WENDY	684.53
GERACE MARK JUDE TRUSTEE	2,614.15	GOOD TIMOTHY TRUSTEE	2,668.82
GERBER NANCY P	1,894.20	GOODMAN MARY L & LAVOIE ROGER	1,569.26
GERE NICHOLAS D & TRACI L	4,410.56	GOODMAN MARY L & LAVOIE ROGER J	44.66
GERGES SAMIR B & MALAK M	9,593.43	GOODRICH CORINNE	2,692.69
GERRISH EVERETT H & JULE	12,099.78	GOODWIN KAREN A	2,099.79
GERRISH EVERETT H & JULE	344.19	GOODWIN WILSON S	8,891.19
GERVAIS STEPHEN L & ALISON L	2,902.90	GOON GREG	1,098.79
GESELL CHARLES J	4,248.09	GOOSE ROCKS AT KENNEBUNKPORT LLC	1,422.96
GESING RAND W & HEATHER H	2,731.96	GOOSE ROCKS AT KENNEBUNKPORT LLC	1,416.80
GESING RAND W & SUSAN D	3,377.99	GOOSE ROCKS AT KENNEBUNKPORT LLC	1,422.96
GEYERHAHN NANCY G & GEORGE R	5,534.76	GOOSE ROCKS AT KENNEBUNKPORT LLC	1,489.18
GHAFFARI NILOUFAR	1,088.78	GOOSE ROCKS AT KENNEBUNKPORT LLC	1,543.08
GHAYOUR BABAK & ANNE P	6,042.19	GOOSE ROCKS AT KENNEBUNKPORT LLC	1,543.08
GHAYOUR BABAK & ANNE P	25,711.84	GOOSE ROCKS AT KENNEBUNKPORT LLC	1,543.08
GHAYOUR BABAK & ANNE P	1,797.95	GOOSE ROCKS AT KENNEBUNKPORT LLC	1,489.18
GIBLIN BEVERLY R & GARDNER WESLEY TRSTEE	7,421.26	GOOSE ROCKS BEACH ASSOCIATION	3,634.40
GIBRAN BOUTIQUE	12.55	GOOSE ROCKS BEACH ASSOCIATION	287.21
GIFFORD ANISIA A & GEORGE H JR TRUSTEES	6,267.80	GOOSE ROCKS BEACH ASSOCIATION	73.15
GIFFORD ANISIA A & GEORGE H JR TRUSTEES	845.46	GOOSE ROCKS BEACH HOLDINGS LLC	10,656.03
GIFFORD ANISIA A & GEORGE H JR TRUSTEES	8,080.38	GOOSE ROCKS BEACH HOLDINGS LLC	6,049.89
GIFFORD JOYCE & GEORGE	4,897.20	GOOSE ROCKS BEACH HOLDINGS LLC	13,267.87
GIKNIS MARY L	1,342.88	GOOSE ROCKS BEACH HOLDINGS LLC	14,108.71
GILDAY ROBERT F X	6,940.78	GOOSE ROCKS BEACH HOLDINGS LLC	6,614.30
GILES ANDREW	2,037.42	GOOSE ROCKS CAPITAL PARTNERS LLC	7,344.26
GILES STUART C	74.69	GORDON ELIZABETH P	1,695.54
GILLMORE ALAN H & MAUREEN L	2,601.83	GORDON FAMILY HOME PLACE LLC	5,528.60
GILMAN DAVID D & GAIL E TRUSTEES	25,977.49	GORDON ROBERT A & CATHY M	4,750.90
GILMAN JUDITH	4,941.86	GORNY ERIC	12,603.36
GILMARTIN SHERRELL WILKINS	18,520.04	GOSNELL BEVERLY C	733.81
GILPATRIC ROBERT L	12,151.37	GOSNELL BEVERLY C	10,150.14
GILPATRIC SALLY H	445.06	GOSNELL BEVERLY C	1,548.47
GIMBEL KENNETH J & JUDY C	3,513.51	GOSSELIN REBECCA A & RAYMOND L JR	2,363.90
GIMBEL KENNETH J & JUDY C	5,667.20	GOTT JAKE E & SARA B	4,308.15
GIOBBIE ALBERT E	783.09	GOTT JAMES C & HARRIET A W	2,198.35
GLASSER WILLIAM A & LAURA J	123.51	GOTTESMAN LISA T TRUSTEE	14,529.90
GLASSER WILLIAM A & LAURA J	1,909.6	GOTTESMAN LISA T TRUSTEE	67.76
GLAUZ-TODRANK STEPHEN	130.90	GOULD CHARLES E JR	2,769.69
GLAUZ-TODRANK STEPHEN	9,068.29	GRADY E RUSSELL JR & JULIE	2,833.60
GLAVIN FRANCIS J & MARY	6,896.89	GRAHAM DAVID J & DEBRA B	2,033.00
GLAVIN FRANCIS J TRUSTEE	2,877.49	GRAHAM JAY R & GALLAGHER MAUREEN	2,901.36
GLICKMAN THEO & SNYDER STEVEN	2,877.49 2,524.06	GRAHAM PETER D & GRETCHEN R	2,901.30
GLIDDEN TANYA N & DAVID R	2,524.00	GRANA JAMES & KAWADLER M JOHN TRUSTEES	2,708.09
GLOVSKY JOHN E TRUSTEE	6,488.02	GRANETZ MARC D & KRISTINE K	32,483.22
GOEDECKE WILLIAM S & JANET	0,400.02 7,611.45	GRANT ELIZABETH & MONTGOMERY KINGSLEY V	32,403.22 3,923.92
GOEDECKE WILLIAM S & JANET GOEDECKE WILLIAM S & JANET C	1.54	GRANT JUSTIN & ERIKA	3,923.92 2,135.21
GOEDECKE WILLIAM S & JANET C GOFFSTEIN SCOTT A TRUSTEE	1,426.81	GRASSETTI ROBERT J & CHERYLE A	2,135.21 8,384.53
GOGOS SUSAN V	1,420.81 3,582.81	GRASSETTEROBERT J& CHERTLE A GRASSI DAVID J P & MEGAN R	8,384.53 2,430.12
	0,002.01		2,400.12

GRAY CAROL RUTH	66.99	GUTHRIE WILLIAM A TRUSTEE	3,240.16
GRAY CAROL RUTH	1,357.51	HAGENS ELIZABETH A	2,018.17
GRAY DONALD K TRUSTEE	2,587.20	HALE BARBARA J	2,666.51
GRAY EUGENE R	988.68	HALEY TIMOTHY M & LYNANNE N	5,399.24
GRAY EUGENE R	3,550.47	HALL ANTHONY J & TRACY L	1,945.79
GRAY EUGENE R	452.76	HALL DAVID S & SUZANNE B	3,277.89
GRAY EUGENE R TRUSTEE	12,504.80	HALL EDWARD R & ANNELIESE Z	3,717.56
GRAY PETER L	1,004.08	HALL JEFFREY H	4,322.78
GRAY ROBERT E JR & MAUREEN R	4,024.79	HALL JOHN P & AMY L	7,240.31
GRAYDON REGINA S	5,530.14	HALL JONATHAN S	3,080.00
GRAYHAWK LEASING LLC	174.64	HALL KAREN E	2,709.63
GRAYLING LLC	17,952.55	HALL THOMAS A & KRISTINE C	1,489.18
GRAYLING LLC	6,905.36	HALLIWELL DENIS P & JEANNE	2,306.15
GRB LLC	12,226.06	HAMEL SEAN & DEBRA A	3,590.51
GREAT HILL DEVELOPMENT LLC	2,427.04	HAMILTON DANIEL W & BOGDAN GERALD J	1,957.34
GRECO CAROL ANNE & DOUGLAS ALAN	1,414.49	HAMMEL CLIFFORD P & BETSY	1,078.77
GREEN DAVID & FRENCH JEAN TRUSTEES	6,501.88	HAND ANN R & JEFFREY	1,175.79
GREEN FRANK T	4,450.60	HAND JEFFREY M & ANN R	2,950.64
GREEN MARINE CORP/LANGSFORD RO	20.71	HANDLEN FRANK W & CUMMINS SHARON L	5,317.62
GREEN MARINE CORPORATION	822.36	HANDLER LAUREN TEEL	16,460.29
GREEN ROGER & THELMA	1,154.23	HANIFY ELIZABETH H	3,143.14
GREEN SANDRA ANN & ROBERT LIBBY TRSTEE	2,615.69	HANIFY JOHN D	7,605.29
GREENBERG FAMILY TRUST	3,530.45	HANIFY KATHERINE & DAVIS JOHN T	1,714.79
GREENE DAVID E	22,591.03	HANNA LINDA B & STEVEN R	5,960.57
GREENE PATRICIA L	4,857.16	HANNAFORD GRAZYNA Z & ELSPETH H	2,564.87
GREENE RICHARD F TRUSTEE	1,788.71	HANNON PATRICIA A & WALTER J LIFE ESTATE	3,530.45
GREGOIRE NORMAN H	720.72	HANSCOM VINCENT P	125.51
GREGORIO JOHN J & TARA M	1,459.15	HANSEN VANESSA & LEVEILLE RYAN	1,084.16
GREGORY LIVING TRUST	11,688.60	HANSON CAROL A	1,044.12
GREID MANOR LLC	3,014.55	HANSON DANA & AUDREY	1,136.52
GREKIN GABY L	2,637.25	HANSON GALE M	1,784.09
GRENIER DANA R & LORI A	4,739.35	HANSON HARRY L	100.87
GRIFFIN MARTHA M	2,664.97	HANSON STEPHEN M	237.93
GRIMALDI JOHN & CATHERINE C	6,846.84	HANSON THEODORA B & STEPHEN M	5,989.83
GRIMMER MARY	1,987.37	HARBOR CAPITAL LLC	2,550.24
GRINDLE ALDEN R & DONNA M	43.12	HARCOURT JOHN JR & SUE ELLEN T	6,240.85
GRINDLE ALDEN R & DONNA M	1,335.18	HARDING ROBERT	1,196.58
GRISWOLD LEE F & COOKE ROSANNE S	2,705.78	HARDING WARREN A & CASEY LINDA A	1,278.97
GROLEAU JAMES & DEVERE	1,700.16	HARDING WARREN A & CASEY LINDA A	70.07
GROMAN ELIZABETH L		HARGREAVES KIP	
	2,604.14		1,211.21
GRONBERG KATHERINE & KEVIN	2,647.26	HARKE LANCE A & ALISON C	2,164.47
GUAY KATHRYN ANN	4,181.87	HARLOW MICHAEL & BUELL KATHRYN	1,332.10
GULDBERG ALEXANDRA B TRUSTEE	12,410.09	HARMON MARCIA S	3,924.69
GULF COAST COMMERCIAL CORP	4,384.38	HARMON NEIL L & GERALDINE M	1,074.92
GULF COAST COMMERCIAL CORPORATION	1,457.61	HARMON WILLIAM E & SCHWEITZER DIANE	3,713.71
GULF COAST COMMERCIAL CORPORATION	1,441.44	HARMS MARK T & LUCAS KAREN L	2,652.65
GULF COAST COMMERCIAL CORPORATION	1,450.68	HARRIMAN SHIRLEY M & MATTHEWS TARI LEE	2,003.54
GUNDLING BARBARA R & GERARD & PETER	1,455.30	HARRINGTON TIMOTHY	1,556.94
GUNTHER LISA C	1,931.93	HARRINGTON TIMOTHY	1,470.70
GUPTILL LAUREN	143.53	HARRINGTON TIMOTHY	1,131.90
GURSKI KIMBERLY A & JOHN E	3,318.70	HARRINGTON TIMOTHY	12,614.14
GUSTIN JOANNE K	4,355.12	HARRINGTON TIMOTHY	2,621.85
GUSTIN JOANNE K	397.32	HARRINGTON TIMOTHY	7,652.26
GUSTIN JOANNE K GUSTIN JOANNE K & MICHAEL M TRUSTEES	14,311.99	HARRINGTON WARD	7,052.20
	348.81	HARRIS ROBERT F & CECILE A TRUSTEES	4,178.02
	355.74	HARRISON LISA ROGERS	1,798.72
GUTERMANN PETER & CYNTHIA	5,765.76	HARTWIG ADAM T & DIANE	1,446.06

HASS LLC	2,890.58	HIOS HOSPITALITY LLC	16,655.10
HASS MICHAEL & RONNI	3,224.76	HIOS HOSPITALITY LLC	100.10
HASTINGS EDWINA D TRUSTEE	12,007.38	HIOS HOSPITALITY LLC	21,099.54
HATCH PAULA	2,557.94	HIRSCHHORN MARK K	5,103.56
HATHAWAY W JOHN & SUE-ELLEN	3,953.95	HIRSCHY MICHAEL J & ROSANE P	5,462.38
HATHAWAY W JOHN & SUE-ELLEN	1,571.57	HIRSHON STEPHEN B & NANCY E	1,057.21
HAVER JUDY & WALTER	146.92	HIRST DEREK & SALLYANNA	679.91
HAY DAVID W & BROWN SHEILA I	4,499.88	HIRST DONALD J & SALLYANNA	2,501.73
HAYES FRANCES L TRUSTEE	81.62	HIRST JOHN R & KATHERINE	2,056.67
HAYES FRANCES L TRUSTEE	2,306.92	HIRST JOLENE & LEACH GAIL	1,155.00
HAYES JOHN T & CYNTHIA E	2,762.76	HIRST SHAYNE	1,140.37
HAYES PATRICIA A & RONALD J	2,928.31	HIRST ZACHARY C	1,957.34
HAYES SHARON K & PAUL J TRUSTEES	12,811.26	HISSONG READY MIX & AGGREGATES LLC	4,368.21
HAYES TIMOTHY F & VALORIE R TRUSTEES	23,987.04	HISSONG READY-MIX & AGGREGATES	1,098.79
HAYES VALORIE R TRUSTEE	1,680.14	HISSONG READY-MIX & AGGREGATES	16.86
HAYES WILLIAM	1,060.29	HITZ JOHN S & BARNES JUDITH	7,221.06
HAYNES FREDERICK & JAMES A	156.31	HOBSON HAROLD F JR & BARBARA ANN	2,284.59
HAYS JAMES M & LOUISE H	3,838.45	HOCKMAN SCOTT & JACOBS CHERYL TRUSTEES	4,339.72
HEADY KEVIN T & MARYANNE	5,485.48	HODGDON ELIZABETH & THOMAS	2,951.41
HEAPHY LOIS	6,180.02	HODGKINS SCOTT A & CAROL J	3,915.45
HEARTZ JOAN TRUSTEE	4,138.75	HOGAN GRADY & GWYNNE	3,373.37
HEARTZ JOAN TRUSTEE	234.85	HOGAN PAUL J & FITZGERALD GERALYN	6,312.46
HEATON ROBERT C & ALICE M TRUSTEES	3,458.84	HOLBROOK DAVID H & JANICE	1,890.35
HEAVEN MARSHALL H & MARYANN	7,774.69	HOLDEN DAVID J JR	4,361.28
HEFFERNAN TIMOTHY PATRICK	811.58	HOLDSWORTH ARTHUR C III	5,028.87
HELGA POZNANSKI TRUST	2,506.35	HOLLAN MAINE LLC	14,291.97
HELLSTROM DOUGLAS F	3,289.44	HOLLAND LEE G & HEIDI V	4,976.51
HELMS SUSAN & MALE DEBORAH ET AL	2,905.21	HOLLAND SCOTT W	1,714.79
HEMINWAY ELIZABETH R	4,908.75	HOLLINGSWORTH MARGARET T	2,679.60
HENDERSON PAUL F & LISA A	6,209.28	HOLLINGSWORTH MARGARET T	544.39
HENDRICK JAMES R	7,963.34	HOLLINGSWORTH MARGARET T	59.29
HENKE LUCY L	3,843.84	HOLMES ROBERT & JOY E	4,943.40
HENNESSEY VINCENT E & MARY A TRUSTEES	2,747.36	HOLOGIC LP	65.45
HENRIKSEN MARIE BIRKEMOSE	1,091.09	HOLTHAM MEGAN E	1,101.87
HENRY JANET & MOORE VERNON L	2,933.70	HOLTZ HERBERT L TRUSTEE	3,510.43
HENRY JOHN G & AOIFE C	6,293.21	HOMA DENNIS P & NANCY S	14,173.39
HESELTON LAURIE L & DANIEL R	2,894.43	HOMER CHESTER E III & SHIRLEY B	7,449.75
HETZ EDWIN DAVID & ELIZABETH JC TRUSTEES	34,406.68	HOPKINS PAUL G	1,790.25
HETZ EDWIN DAVID & ELIZABETH JC TRUSTEES	8,664.81	HOPKINS RAYMOND E & JUDITH L TRUSTEES	3,867.71
HICKEY MATTHEW J & KATHLEEN F	820.05	HOPKINS WILLIAM HOLDEN	2,851.31
HIDELL WILLIS J & BURNETT-HIDELL ANNE E			
	1,509.97	HOUSMAN HOLLY & CURTIS NEIL TRUSTEES	4,368.21
HIGGINS SHAWN & D SARAH	2,266.11	HOUTZ HARRY JAMES & NANCY	1,775.62
HIGHBARGER MOREY A & JENNIFER E	2,958.34	HOVIVIAN TOROS F & MARIANNE C	7,833.98
HIKADE MARY ELLEN	1,654.73	HOWARD J NIXON FAMILY IRREVOCABLE TRUST	5,660.27
HILDRETH RUSSELL	2,782.01	HOWARTH CHARLES S & CHRISTINE M	1,804.88
HILL BARBARA A & POLLARD LAUREL L	3,418.03	HOWARTH JEANNE	3,765.30
HILL LAURENCE R	1,928.08	HOWELL ERIK M	2,879.80
HILL PATRICK E	5,137.44	HOWES JAMES E & FREDERICK & SALLY-ANN	2,783.55
HILL WILLIAM & BARBARA	2,550.24	HSIEH SHENG-JU	1,163.47
HIMMELMAN HAROLD & BURKE BONNIE	10,656.03	HSU CHIA FU & CHEN XIAOLAN	6,204.66
HINDS JOYCE & SWIFT TERRALYNN TRUSTEES	2,615.69	HUBER DONALD K & SALLY H	3,268.65
HINDS JOYCE & SWIFT TERRALYNN TRUSTEES	4,846.38	HUDSON ANDREA K & EVAN W	1,589.28
HIOS HOSPITALITY	216.99	HUFF DONALD E & JOYCE E	2,118.27
HIOS HOSPITALITY LLC	267.42	HUGHES DAVID	1,862.63
HIOS HOSPITALITY LLC	380.61	HUGHES DAVID & TRACY	2,075.15
HIOS HOSPITALITY LLC	27,089.37	HUGHES DAVID & THACT HUGHES DAVID L J & TRACY L A	2,073.13
HIOS HOSPITALITY LLC	456.84	HUGHES DAVID L J & TRACT L A	1,923.46
	400.04		1,320.40

HUGHES DORSEY F JR	4,110.26	JANE HANNA & PARRA SALVADORE J III	1,839.53
HULTGREN JOAN M	2,745.05	JANELLE NORMA JEAN	1,566.95
HULTGREN KENNETH J & CAROL A	3,285.59	JDMSK INC	3,365.67
HUNT RALPH M & DIANNE C	2,122.12	JDMSK INC	72.92
HUSSEY KATHRYN A	4,068.68	JELLISON JOHN L	1,269.73
HUTCHINS DEXTER & DANA & MARY R HUTCHINS	722.26	JENKINS DAVID & DIANE	3,472.70
HUTCHINS DIANE S	484.33	JENKINS DAVID W	3,903.13
HUTCHINS DIANE S	2,381.61	JENKINS DAVID W & DIANE	77.00
HUTCHINS DIANE SUSAN TRUSTEE	44.66	JENKINS DAVID W & DIANE	1,074.15
HUTCHINS EDWARD W & CHRISTINA M			
	1,513.82	JENKINS DAVID W & DIANE	368.06
HUTCHINS EDWARD W II & CHRISTINA	2,041.27	JENKINS DAVID W & DIANE	851.62
HUTCHINS HERBERT H & CLARA MAY	1,606.99	JENKINS DAVID W & DIANE	3,128.51
HUTCHINS JON E & KATHERINE A	1,990.45	JENKINS DAVID W & DIANE	2,671.13
HUTCHINS JOYCE H TRUSTEE	3,899.28	JENKINS DAVID W & DIANE	4,912.60
HUTCHINS KENNETH	241.55	JENKINS DAVID W & DIANE J	3,324.86
HUTCHINS KENNETH E	98.56	JENKINS DIANE W	1,434.51
HUTCHINS KENNETH N & JANICE M	2,172.94	JENKINS JESSICA & WEST ANDREW	29.65
HUTCHINS LORETTA M & TIMOTHY L	3,164.70	JENKINS JESSICA & WEST ANDY	183.80
HUTCHINS MAURICE B & PATRICIA	465.08	JENKINS JESSICA D & WEST ANDREW M	2,487.10
HUTCHINS MAURICE B & PATRICIA	479.71	JJCN PROPERTIES LLC	1,034.88
HUTCHINS MAURICE B & PATRICIA	2,532.53	JJW HAUER LLC	11,160.38
HUTCHINS MICHAEL A & ANN	2,312.31	JJWZ LLC	980.21
HUTCHINS NICOLE T & MICHAEL W	1,405.25	JJWZ LLC	2,380.07
HUTCHINS VICTOR W & JENNIE & KENNETH	308.00	JJWZ LLC	935.55
HUTCHINS VICTOR W & PAMELA	1,690.92	JK REVOCABLE TRUST OF 2011	13,077.68
HUTCHINS VICTOR W & PAMELA G	836.99	JOB ROBERT IV & AMY G TRUSTEES	2,779.70
HYMAN STEVEN J & DIANE J	4,027.10	JOB ROBERT IV & AMY G TRUSTEES	10,368.05
IANNACCI JOHN J & PATRICIA R	3,091.55	JODOIN RICHARD W & JANET S	2,758.91
INGLESI MARIA A	6,230.07	JOEL WILLIAM L II	11,095.70
INGLESI RAYMOND	1,805.65	JOERGENSEN TORGRIM & INGUNN M	4,278.12
INGLIS MARILYN M TRUSTEE	2,189.88	JOHN BOURNE HOUSE LLC	6,802.95
INNISS MELISSA H	4,493.72	JOHN F RINALDI LLC	5,130.51
INNISS MICHAEL	26.95	JOHN NAGLE COMPANY	478.94
INOUE KALE & JESSICA LEW	887.04	JOHNSEN BRUCE G	4,173.40
INOUE NAOTO	456.61	JOHNSON DAVID L & AMY B	2,915.22
INOUE NAOTO	1,483.02	JOHNSON DEAN & HOLLY B	2,571.80
INOUE NAOTO & SUSAN R	4,846.38	JOHNSON DEAN C & DENYSE D	1,787.17
ISAKSEN ROBERT J	1,942.71	JOHNSON DONALD J	4,082.54
ISRAEL MARK & SUSAN TRUSTEES	2,788.17	JOHNSON DOUGLAS R & BARBARA M	7,836.29
IVANCEVIC KIRSTEN M TRUSTEE	6,336.33	JOHNSON ELIZABETH	6,230.84
IVES BARBARA C TRUSTEE	2,260.72	JOHNSON EVELYN	3,582.04
IVES CORDELIA I	2,161.39	JOHNSON KATHERINE R	3,702.93
IVY ONE LLC	5,004.00	JOHNSON PATRICIA C & CURTIS C	601.37
IVY ONE LLC	3,878.49	JOHNSON RICHARD A & CHRISTINE A	3,683.68
IVY ONE LLC	14,174.93	JOHNSON STEPHEN	1,737.12
IVY THREE LLC		JOHNSON STEVEN G & ROSELL F	
	1,685.53		8,172.01
IZBICKI JENIFER	2,164.47	JOHNSON WALTER C & PATRICIA	2,267.65
JACK BIAGIONI	56.13	JOHNSTON ARTHUR R JR & JANET R	4,258.10
JACKSON BRUCE R	2,186.03	JOHNSTON DOUGLAS & CORNELIA N PERKINS	4,048.66
JACKSON VALERIE P TRUSTEE	2,649.57	JOHNSTON HEATHER M	1,102.64
JACOB GABRIELE K	2,500.19	JONES DAVID B & MARY ELIZABETH TRUSTEES	2,047.43
JAKMAR REAL ESTATE INC	4,217.29	JONES KATHERINE E TRUSTEE	7,077.84
JAMES LISANNE A & DAVID E		JONES KATHERINE E TRUSTEE	
	7,062.44		5,735.73
JANDL MARGARET M	1,231.23	JONES ROBERT & DEBORAH	4,040.96
JANDL MARGARET M	13,334.86	JONES SABRA R	2,953.72
JANDL MARGARET M	1,299.76	JONES SABRA ROWELL	4,041.73
JANE HANNA	381.15	JORDAN BRUCE N JR & KATHI P TRUSTEES	5,568.64

	17 00 1 5 1		4 000 05
JORDAN THOMAS G & GATTO CARL V	17,634.54	KENNEALLY JAMES & OTTS MARY E	4,038.65
JOSHI ANNE C	5,252.17	KENNEBUNK RIVER CLUB	1,526.14
JOSSELYN-ROSE LESLIE A	7,909.44	KENNEBUNK RIVER CLUB	7,358.12
JOSSELYN-ROSE LESLIE A TRUSTEE	13,164.69	KENNEBUNK RIVER CLUB	58.14
JOURDAN DAVID W & LYNN R	5,955.95	KENNEBUNK RIVER CLUB	3,834.60
JOYCE CYNTHIA	2,391.62	KENNEBUNK RIVER CLUB	10,845.45
JOYCE WILLIAM D & LINDA A	4,663.12	KENNEBUNK RIVER CLUB	37.65
JRD LLC	477.40	KENNEBUNKPORT CRUICKSHANK REAL ESTATE TR	1,105.72
JUDGE STEPHEN D	3,500.42	KENNEBUNKPORT INN	8,714.78
JUHLIN JOHN & JOAN	1,061.83	KENNEBUNKPORT REALTY TRUST	1,244.32
JULIAN CLAIRE A	2,456.30	KENNEDY CHARLES & SUHRHOFF KAREN	3,445.75
JULIAN NANCIE M	12,066.67	KENNEDY MICHAEL C	1,653.19
JULIEN ISABELLE	6,756.75	KENNEDY MICHAEL P & KATHY N	3,570.49
JUNKER JOAN T & WILLIAM A JR	6,942.32	KENNEWAY SETH C & ALISON Z	1,977.36
JUNKER WILLIAM A & MARIA	6,052.20	KENNYBECK TRUST	5,727.26
JURESSEN ADELE H	1,531.53	KEOUGH EDWARD T & BEVERLY A	2,259.95
JURGA CAROL E	1,888.04	KERN BARBARA H	2,289.98
JURGA STANLEY M & CAROL E	4,606.14	KEZAR LYNN M	4,039.42
K AND S DEVELOPMENT INC	3,636.71	KEZAR THOMAS J	
			1,005.62
KAEMMER FREDERICK C REVOCABLE TRUST	3,458.84		2,495.57
	3,327.94	KILCOYNE BRENDAN J ET AL TRUSTEES	3,217.06
KANE ROBERT M & CHERYL	2,288.44	KILLYBEGS LLC	6,872.25
KARAKHANIAN ALEXANDER & RENA	2,998.38	KIMBALL JED K	2,162.16
KARALUS RONALD R & JO-ANN	6,671.28	KING BRUCE A	11,071.06
KASPRZAK STEPHEN M & PAULA J	10,587.50	KING BRUCE A & JUDITH S	13,407.24
KASSIRER JEROME P & SHERIDAN L	4,039.42	KING BRUCE E	2,222.22
KAST ELIZABETH R TRUSTEE	5,677.98	KING CHRISTOPHER	12,220.67
KATSIMPAS CHARLES & DIANE	2,631.09	KING DOROTHY J	1,714.02
KATZ ERIC S & JOANNE R TRUSTEES	10,637.55	KING FREDRICK P JR	4,239.62
KATZ JOANNE R	39,745.09	KING JENNIFER C & FREDEL TIMOTHY C	20,022.31
KATZ MARLA J	29,016.68	KING JOHN G TRUSTEE	4,074.07
KAUFMAN JACOB A & CIOVACCO WENDY	6,478.78	KING KAREN A	1,583.89
KEATING SALLY R	4,240.39	KING ROBERT E & DOROTHY TRUSTEES	6,601.21
KEATING SALLY R	4,971.12	KING-GUFFEY TRUST	7,454.37
KEAVENY DANIEL L	2,283.05	KINGS COTTAGE LLC	5,888.19
KEEFE JOYCE E	2,006.62	KINGS WHARF LTD	23.72
KEEFE ROBERT & CYNTHIA	6,776.00	KINGSBURY NICHOLAS N	1,319.01
KEITHLEY JAMES H SR & LINDA	771.54	KINGSLEY DANA W & MARGARET J TRUSTEES	4,440.59
KELLAR DORIS E	4,141.83	KINGSTON J STEVEN & JENIFER	1,326.71
KELLER LARRY L & PATRICIA N	12,767.37	KINGSTON JOHN S & JENIFER	5,966.73
KELLER PATRICIA N	15,865.08	KINGSTON LINDA R	3,607.45
KELLER SHANTA B	2,144.45	KINGSTON THOMAS P & LANA S	13,288.66
KELLETT ALICIA N	1,384.46	KIRBY MARGARET A	5,866.63
KELLEY EUNICE M & CARLETON SHARON E	7,465.92	KIRSCH JAMES H & BETSEY G TRUSTEES	2,386.23
KELLEY KEVIN J & DALY ANNE T	1,076.46	KLEIN REALTY TRUST	5,687.99
KELLEY MARTHA & MICHAEL	684.53	KLEMER BENJAMIN P & SUE A	1,041.81
		KLH EXPORTS/IMPORTS LLC	
KELLEY MARTHA A & MICHAEL W	1,740.97		2,183.72
KELLEY RICHARD M TRUSTEE	8,832.67	KLING DAVID R & NANCY P	4,229.61
KELLEY RICHARD S TRUSTEE	4,256.56	KNAPP MARK F & SALLY CARGILL	1,352.89
KELLY ANN M	1,041.81	KNOWLES ROBERT	29.72
	7,252.63	KNOWLES ROBERT W	1,850.31
KELLY MICHAEL L & DONNA G	13,269.41	KNOX ELIZABETH H & FRANCIS V JR	2,345.42
KELLY RICHARD & SHARON A	2,938.32	KNOX FRANCIS V & ELIZABETH H	8,329.09
KELLY VINCENT K & ANNE H	6,119.19	KNOX JANIS B	2,721.95
KEMBER ROBERT F	3,301.76	KNOX THOMAS V & HELEN B	1,344.42
KEMPINSKI HEIDI M	574.42	KNUDSEN JAY M	7,302.68
KEMPINSKI HEIDI M & MATT	2,000.46	KNZ PROPERTIES LLC	5,205.20

KOCH GARY A TRUSTEE	36,183.84	LACKNER JOHN T & KATRINA M	3,360.28
KOEHLER ANN R TRUSTEE	9,639.63	LADD EDWARD H & HANSEN WILLIAM E TRUSTEE	4,288.90
KOEHLER HOLGER & KRISTEN E	1,546.93	LAFLAMME DONALD N & JANICE	1,068.76
KOESTER DAVID M & GRANT MARYJANE	2,263.80	LAFLAMME MARC	1,440.67
KOFFS RICHARD L & KATHLEEN ANN	4,785.55	LAFLAMME MICHAEL	1,477.63
KOHL HELMUT & JANET	2,216.06	LAFORTUNE ANN	2,477.09
KONRAD RICHARD N	2,331.56	LAKE BROOK CO	3,126.97
KOROBKIN STEVEN M & ELLEN M	4,946.48	LAKE BROOK CO	558.25
KOSHIS THOMAS P & SUSANNE C	668.36	LAKEMAN ERIKA	781.55
K-PORT NATURAL SPRING WATER	60.06	LAKIN AUDREY F	6,321.70
KPT MARINE LLC	2,021.25	LALANDE MICHEL	6,003.69
KPT MARINE LLC	15,107.40	LAMARRE GILBERT O & RUTH H	4,491.41
KRACHT TOBBY G & ISABELLE	1,423.73	LAMARRE MARK C TRUSTEE	8,890.42
KRAEUTER JOHN N	5,746.51	LAMB NORMA J & ALLYN L	3,488.87
KRAMER BERRI	6,138.44	LAMB STEPHEN A	919.38
KRAMER BERRI	3,768.38	LAMB STEPHEN A & SUSAN E	2,069.76
KRANC LISA RACHEL	16,354.03	LAMEY CORNELIUS C	4,836.37
	1,426.04	LAMONTAGNE ELLIOTT LIFE ESTATE	3,090.78
KRAVETZ GARY J & AUDREY LAHTI	5,629.47	LAMONTAGNE FRANCES	107.03
KRE ASSOCIATES ONE LLC	2,135.21	LAMONTAGNE JAMIE LYNN & CORY	643.72
KRE ASSOCIATES ONE LLC	760.76	LAMSON HOWARD J TRUSTEE	3,297.91
KRE ASSOCIATES THREE LLC	12,517.12	LANE CAROL ANN	1,837.99
KRE ASSOCIATES THREE LLC	724.57	LANE CAROL J & CASTNER MILDA	9,782.08
KRE ASSOCIATES THREE LLC	3,497.34	LANG EILEEN	2,534.84
KRE ASSOCIATES TWO LLC	1,081.85	LANGSFORD PROPERTIES LLC	1,278.20
KRE ASSOCIATES TWO LLC	1,411.41	LANGSHAW DEBORAH & SIMON RANDAL E	4,922.61
KREISER ELIZABETH H & SIEGLER HANSJOERG	7,123.27	LANZETTA THOMAS M & DONOVAN JOAN L	5,098.94
KRETZ LISA & DEROCHE JANICE	1,520.75	LAPALME STEPHEN & JOANN	5,592.51
KRIEG JULIA & TODD TRUSTEES	5,705.70	LAPP ROBERT WILLIAM JR	2,484.79
	2,324.63		3,245.55
KRUSZENSKI DAVID J & TERI L	1,095.71		4,583.04
KUBIAK KATHERINE & FAITH	4,844.07	LARRABEE JONATHAN F & HEATHER A	5,011.16
KUDAROSKI JANE & TAYLOR LISA	4,356.66	LATCHFORD MICHAEL & DONNELLY RYAN	5,149.76
KUDAROSKI MARY C TRUSTEE	5,149.76	LAVALLEE WILLIAM S JR & ANDREA M	1,840.30
KUDAS HOTEL COMPANY LLC	238.78	LAVERRIERE JAMES M & SUSAN J	3,088.47
KUDAS HOTEL COMPANY LLC	6,441.82	LAVERY BRIAN & JULIE A	4,154.92
KUDAS JACEK & SHARRY	7,374.29	LAVOIE DAVID J	2,040.50
KUDAS JACEK & SHARRY ANN	2,809.73	LAWRENCE STEWART D & BETSY I	2,387.77
KUDAS MAREK	8,303.68	LEACH HARTLEY HEIRS	1,555.40
KUDAS WOJCIECH & IWONA	2,443.98	LEACH RAYMOND D & LINDA	1,556.17
KUDRIKOW JASON & SARAH	1,549.24	LEAHY CHARLES F & MARY SUSAN LIFE ESTATE	3,503.50
KUEHNLE JOHN K & KRISTEN	7,023.94	LEASE CORPORATION OF AMERICA	470.24
KUEHNLE KRISTEN J	1,907.29	LEBLANC JAMES A & PAMELA J TRUSTEES	2,481.71
KUGLER KELLEY L	6,772.15	LEBRUN ERICK S & KATHERINE W	2,469.39
KUGLER L KELLEY	2,914.45	LEDGES AT OCEAN AVENUE LLC	2,839.76
KULLAWAY LIVING TRUST	2,724.26	LEDGES AT OCEAN AVENUE LLC	2,866.71
KUSHNER HAROLD MD TRUSTEE	6,659.73	LEDGES AT OCEAN AVENUE LLC	2,836.68
KVAKA MARY BETH	2,539.46	LEDGES AT OCEAN AVENUE LLC	2,889.81
KVAKA MARY BETH	8.39	LEDGES AT OCEAN AVENUE LLC	2,880.57
KYNE JOHN M & DEBORAH A	1,746.36	LEDGES AT OCEAN AVENUE LLC	2,860.55
LABOISSONNIERE CAROL A	2,824.36	LEDGES AT OCEAN AVENUE LLC	2,836.68
LABOUVE PAUL V & JULIE ANN	3,032.26	LEDGES AT OCEAN AVENUE LLC	7,486.71
LABRIE HENRY G III	4,315.85	LEE ERIN E	1,419.11
LABRIE HENRY G III & MARTINE R	28,601.65	LEE GEORGE C & PAMELA A	4,230.38
LACASSE KENNETH R & BEVERLY A	3,667.51	LEE W SCOTT & BRIDGET B	1,442.21
LACHANCE SARAH K & PAUL G	5,461.61	LEEMAN JOHN R TRUSTEE	5,879.72
LACHIATTO JUDITH A & ALEXANDER M	5,480.09	LEFFLER WILLIAM J II & KATHRYN TRUSTEES	5,192.11

	0 000 00		0.070.04
LEHANE JOHN J & AGNES A	3,639.02	LOCKARD RAY E & ALLISON	6,678.21
LEIDENFROST MICHAEL D & GINA L	1,933.47	LOCKHART STEPHEN E & MARY F	2,819.74
LEIGHTON DEBORAH S	3,983.98	LOCONTE FRANK	6,141.52
LEINOFF ANDREW M & ELLEN	21,395.22	LOIKA ALEXANDER & BARDAGLIO GEO TRUSTEES	3,234.77
LEMAY ARTHUR P & MARY ELLEN	4,490.64	LOIKA FAMILY TRUST	4,635.40
LENCKI DONNA K TRUSTEE	1,065.68	LOMBARD DAVID F & SUSAN D	464.31
LENCKI DONNA K TRUSTEE	5,784.24	LOMBARD DAVID F ET AL	3,138.52
LENCZYK ANDREW J & ULLMANN KAREN A	2,149.07	LOMBARD JANET H TRUSTEE	4,809.42
LENET DAVID	1,536.15	LOMBARD JOHN C TRUSTEE	4,299.68
LENNON DEBRA A & NILL THOMAS J	4,155.69	LOMBARD KAREN & GLASSHEIM EAGLE TRUSTEES	14,687.75
LENNON JAMES E & JOAN A	2,350.04	LONGSTRETH GEORGE B & BETSY B	6,730.57
LENZEN BRYCE MILLS	6,508.81	LONGWORTH JAMES M & LYNNE L	7,840.14
LEONARD DANIEL F ET AL	4,016.32	LONSBERG JOHN V	6,846.07
LEONARDI JOHN J & LYNDA L	4,687.76	LORD KEVIN M & KELLY M	2,397.78
LEPROHON LINDA	58.52	LORD KEVIN M & KELLY M	7,414.33
LEPROHON RENE	2,954.49	LORD WILLIAM E	4,117.96
LEROY GARY L & SHERI A	2,304.61	LORDEN KENNETH & WITHAM SUSAN	1,034.88
LESCURE JOHN M III TRUSTEE	2,524.06	LORING ROBERT S & ANNETTE S	8,576.26
LESKO LLC	107.03	LOSARDO DONNA M & WENTRUP HEIDELORE K	2,005.85
LETOURNEAU MARSHA VIGUE	5,089.70	LOUCKS BRENDA C	2,003.83 3,617.46
LEVIN ARTHUR L	4,239.62	LOUGEE HAROLD & CAROL	2,632.63
LEVIN JANN B TRUSTEE	4,734.73	LOUJOHN SHEEHAN FAMILY TRUST	1,914.22
	3,679.83	LOUJOHN SHEEHAN FAMILY TRUST	2,271.50
LEVIS S JAMES JR	1,473.01		284.13
LEVY ROBERT & LISA	4,429.04	LOVEJOY KEITH W SR & JANE	1,991.22
	804.65	LOVEJOY KENNETH R	900.90
	3,634.40	LOVEJOY KENNETH R	1,610.84
	1,116.50	LOVEJOY MICHAEL J & CHISHOLM KERRI H	2,664.97
LEWAND HELENE MARIE	932.47	LOVEJOY RICHARD J	896.28
LEWAND HELENE MARIE & KOCH DANA J	873.18	LOVEJOY RICHARD J & ROBIN C	726.11
LEWIA BRUCE & JENNIFER	2,533.30	LOVEJOY RICHARD J & ROBIN J	2,380.07
LEWIA NICHOLAS E & AMY L	1,757.91	LOVEJOY W ALAN & MAEGHAN F	3,274.81
LEWIS FAMILY REALTY TRUST	6,727.49	LOW DARLENE	1,564.64
LEWIS GORDON S & ELIZABETH W	4,214.21	LOWN BRADLEY & ELIZABETH	8,272.11
LEWIS SCOTT	78.08	LOWN ROBERT G & ELIZABETH D TRUSTEES	4,050.20
LEWIS SCOTT G & HSIEH CHIA-JU	2,929.08	LOWN SARAH V TRUSTEE	3,107.72
L'HEUREUX ROLAND M JR	718.41	LUBY JOHN E & AGNES	5,443.13
LICHTE GEORGE L	4,004.77	LUBY JOHN E & AGNES M	574.42
LIEBEL JAMES & MARYANN P	2,723.49	LUCERO JOHN	8,721.02
LIFESAVING RESOURCES LLC	49.28	LUCEY WILLIAM S & JEANNINE A	4,745.51
LIGHTHOUSE PROPERTIES LLC	1,745.59	LUCIANO JOSEPH S & MARY R	2,046.66
LINCOLN BRIAN C	5,390.77	LUDWIG PHILLIP & JOAN	10,910.13
LINDBLOM ERIK & SARAH	3,263.26	LUKAS MALTE & MARCIA J	6,183.10
LINDBLOM SARAH	98.41	LUKAS MALTE & MARCIA J	5,479.32
LINDSEY JANE M	4,226.53	LUNDE JEFFREY S & CATHERINE J TRUSTEES	5,367.67
LINDSEY JANE M	88.40	LURO BRIAN D & ANGELIQUE M	1,258.18
LINNEMANN PATRICIA M & ROGER E JR	9,507.19	LUSH ERNEST L & VAN NESS M	1,441.44
LINNEMANN ROGER E & PATRICIA M	0.00	LUSH JOHN & FAITH	65.45
LINT ERIC B	2,749.67	LUSH JOHN & FAITH	308.00
LIPKIN ROBERT L & MARY LOU	1,703.24	LUSH JOHN & FAITH	83.93
LITCHFIELD DUANE	3,641.33	LUSH JOHN & FAITH	88.55
LITTELL L LINDA TRUSTEE	3,906.21	LUSH JOHN & FAITH	118.58
LITTELL PAMELA A	13,092.31	LUSH JOHN & FAITH	77.77
LITTLE NORMA E & CLYDE G	2,350.81	LUSH JOHN K & FAITH A	2,743.51
LITWILLER JOANNE F & LONNIE S	2,215.29	LUSH PAULINE E & EARL R	503.58
LIVINGSTON-HUGHES SURVEYORS	49.20	LUSSIER GERALD J	6,308.61
LOBELLO JOSEPH & KAREN TRUSTEES	2,458.61	LUTHERN WILLIAM R & JOAN B	5,596.36
	,		

			704 57
LUTJEN PAUL M & DONNA A	993.30	MARCOTTE RAYMOND R & GAYLE M	724.57
LYLE ROBERT A & KATHERINE B	1,727.11	MARCUCCI UMBERTO & JEAN	4,492.95
LYMAN ERNESTINE	3,390.31	MARCUS PETER & EMILIE	4,788.63
LYMAN GEORGE F	2,692.69	MAREK JOSEPH A	2,129.82
LYNA PATRICIA G	5,985.98	MARELLA MICHAEL P TRUSTEE	73.15
LYNCH LESLIE TRUSTEE	5,518.59	MARIANO RICHARD M & SUSAN L	4,656.19
LYNNFIELD WOODS HOMEOWNERS ASSOCIATION	121.66	MARIE DEE ANNE	1,254.33
LYONS MICHAEL & JACQUELINE	1,073.38	MARITIME COTTAGES LLC	2,855.16
M3300790 CANADA INC - MOLSON ERIC	30,764.58	MARITIME COTTAGES LLC	2,727.34
MABEE CARLETON H & ANDREA	4,285.05	MARITIME COTTAGES LLC	2,727.34
MACCACHRAN ROBERT F & SUSAN H TRUSTEES	3,823.05	MARITIME COTTAGES LLC	2,726.57
MACDONALD BRIAN & SUSAN	4,959.57	MARKOWITZ DAVID	5,438.51
MACDONALD BROOK & LUANNE	145.07	MARLIN LEASING	10.93
MACDONALD GRAHAM W	4,772.46	MARON MICHAEL B & DAWN W	3,719.10
MACDONALD GRAHAM W	4,214.98	MARR RODNEY C & WHITE ROSALIE	997.92
MACDONALD RODERICK D	3,031.49	MARR RODNEY COLIN	2,641.87
MACDONALD RODERICK D & LAFAVE ERNESTINE	4,543.00	MARROCCO SUZANNE TRUSTEE	2,702.70
MACE CLAIRE M	4,967.27	MARSTERS PATRICIA W	2,341.57
MAC-GRAY SERVICES INC	16.02	MARTIN ANDREA	4,462.92
MACGREGOR KAREN	6.93	MARTIN GARY E	3,156.23
MACGREGOR KAREN L	1,935.78	MARTIN GARY E & TAMMY M	1,066.45
MACLEOD CAROL H & ROBERT B JR	2,473.24	MARTIN JAMES & ANNE MARIE TRUSTEES	11,898.81
MACLEOD CAROL H & ROBERT B JR	82.39	MARTIN JAMES R TRUSTEE	5,230.61
MACLEOD DOUGLAS A & REGINA E	2,015.09	MARTIN LEO & PRISCILLA B	2,997.61
MACLEOD EDWARD & ROSALIND	4,330.48	MARTIN LISA P	116.81
MACLURE KENNETH & DONNA M	2,641.87	MARTIN PETER M & KRISTYN R TRUSTEES	29,594.18
MACMARTIN J ALEXANDER JR	4,101.02	MARTIN PETER M TRUSTEE	19,472.53
MADDEN KATHERINE L	395.01	MARTIN SUSAN L	2,976.05
MADDEN ROBERT A & CAROLE P	3,799.95	MARTUCCELLI PETER J & DIANE L	4,686.99
MADDEN RUTH C	2,082.85	MASON JANICE M	1,654.73
MADEIRA MARCIA T TRUSTEE	5,394.62	MASON JOSEPH W L & GLORIA	98.56
MADGE RANDALL H & KATHLEEN J	5,473.16	MASON JOSEPH W L & GLORIA L	144.76
MADORE MARILYN A D	1,228.15	MATHER LINDA S & SIMPSON NORMAN R	4,950.33
MAHER CELESTE	217.91	MATHER THELMA S TRUSTEE	4,674.67
MAHER JULIA & CELESTE TRUSTEES	10,956.33	MATSON ANITA E & LACOUR RAYMOND M	3,478.09
MAHONEY CHRISTOPHER D & LINDA L	7,322.70	MATTHEWS JOHN R & HEATHER L ET AL	5,560.17
MAHONEY DONALD R	2,972.20	MATTHEWS JUSTIN & JILL	6,693.61
MAHONEY PAUL & PATSY	7,381.22	MATTHEWS KASSANDRA A & MITCHELL F	5,042.73
MAHONEY SCOTT D & CHERYL L	8,596.28	MATTHEWS PHILLIP H & WILLIAM R	640.64
MAHONEY WILLIAM & CAROLE	2,221.45	MATTHEWS ROBERT R & TARA LYN	2,959.88
MAINE RSA #1 INC	59.14	MATTHEWS ROBERT R & TARA LYN	5,071.22
MAIONA JOHN & JUSTIN	5,113.57	MATTHEWS SHEILA	396.40
MAIUCCORO CATHIANN	37,890.93	MATTHEWS SHEILA	223.30
MAIUCCORO CATHIANN	7,920.22	MATTHEWS SHEILA	5,147.45
MAKA MICHAEL & JANELLE	5,953.64	MATTHEWS STEPHEN J	3,489.64
MALCONIAN RICHARD G	6,595.82	MATTHEWS STEPHEN J	34.96
MALONE DEBRA S & JOHN F JR	4,898.74	MATTHEWS WILLIAM R JR & MARCIA H	530.53
MALONE JOHN F JR & DEBRA S	66.22	MATTHEWS WILLIAM R JR & MARCIA H	9,155.30
MALONEY BETH	2,945.25	MATTHEWS WILLIAM R JR & MARCIA H	122.43
MALONEY RICHARD A & ALICE	4,352.04	MATTUCHIO RICHARD F & LINDA	2,648.80
MANECHE HOUCHIDAR C TRUSTEE	3,970.89	MAUCIERI NICHOLAS R & ANN TRUSTEES	2,962.19
MANIKIAN REBECCA D TRUSTEE	2,317.70	MAUCIERI NICHOLAS R JR & DEBORAH	5,732.65
MANNING JOSEPH W & LORA L	4,094.86	MAULE FAMILY GOOSE ROCKS BEACH TRUST	6,163.85
MANSCHRECK THEO C & JUDY L	4,004.00 5,467.77	MAUSHART BRADFORD S & DONNA M	3,699.08
MANSFIELD THOMAS R & ALLYSON M	2,308.46	MAXWELL JEFFERY P & ANGELA	5,158.23
MAPLEWOOD AT GOOSEROCKS BEACH LLC	2,000.40 5,572.49	MAYES TIMOTHY KEVIN & KAREN DEAN TRUSTEE	3,920.84
MARCOTTE CHRISTINE L	2,622.62	MAYNARD HEIDI B & JOSEPH D	1,633.94
	2,022.02		1,000.04

MAYNARD JOSEPH D & HEIDI B	371.14	MCELWEE NEAL D & JOAN M	3,016.09
MAYNARD JOSEPH D & HEIDI B	126.28	MCEVOY JOHN J JR TRUSTEE	4,610.76
MAYNARD JOSEPH D & HEIDI B	2,926.00	MCGANNON MARTHA E & HOLWAY JAMIESON E	2,259.95
MAYNARD JOSEPH D & HEIDI B	558.25	MCGOVERN KEVIN M & TRACY G	4,469.08
MAYNARD LEE A & GREGORY R	3,109.26	MCGRATH BRIAN J	4,703.93
MAYNARD LEE TRUSTEE	2,824.36	MCGRATH LORA TRUSTEE	3,461.15
MAZEIKA BARBARA N & DAVID P	5,272.19	MCGRATH LORA TRUSTEE	7,854.77
MB HOLDINGS LLC	14,522.20	MCGRATH MICHAEL D & KELLI A	2,460.15
MB HOLDINGS LLC	459.15	MCGUIRE JANE B & ROBERT R	1,827.98
MCALEER EDWARD J	9,250.01	MCGUIRE ROBERT & JANE	73.92
MCALPINE PAULETTE HOLDEN	1,499.19	MCHUGH ALFRED T	2,452.45
MCALPINE WILLIAM	62.37	MCINNIS CRAIG W	745.36
MCAULEY DANIEL G JR & JACQUELINE M	2,277.66	MCINNIS CRAIG W & HEATHER J	2,528.68
MCBRINE RICHARD L & SUSAN M	1,057.21	MCINNIS HEATHER J	740.74
MCCABE BAIT CO INC	2,700.39	MCKAY LAWRENCE A & GLORIA A	3,272.50
MCCABE F RICHARD	250.25	MCKAY SALLY M	1,429.12
MCCABE FRANCIS R	6,122.27	MCKELLAR HEATHER & MICHAEL	1,017.17
MCCABE PHILIP J TRUSTEE	34,418.23	MCKELVY KEVIN W	1,838.76
MCCABE PHILIP J TRUSTEE	4,944.17	MCKENNEY RAYMOND E & LEACH LINDA	1,543.85
		MCKENNEY RAYMOND E & LEACH LINDA	
MCCABE PHILIP J TRUSTEE	1,663.97		2,416.26
MCCABE PHILIP J TRUSTEE	1,735.58	MCKINNON ROBERT C & GAIL P	2,002.77
MCCABE SHARON R	1,805.65	MCLAUGHLIN ALFRED L & MARY T	2,285.36
MCCAFFERY WILLIAM & CATHERINE B	2,219.91	MCLAUGHLIN CHARLES H IV & SUSAN E	1,680.91
MCCALL LEWIS W JR & JUDY M	3,341.03	MCLAUGHLIN GEORGE S JR	4,442.13
MCCALL ROBERT J & RITA F	4,123.35	MCLAUGHLIN O'REGAN	1,662.43
MCCANN JAMES E & HELEN I	1,972.74	MCLAUGHLIN ROBERT A & TRIPLETT OLETA	4,122.58
MCCANN JAMES E & HELEN I	598.29	MCLEAN GLADYS H	1,939.63
MCCANN RYAN P & ALYSSE N	1,687.84	MCLEAN GLADYS H	1,909.60
MCCARTHY GEOFFREY D & STACEY A	3,095.40	MCLEAN GLADYS H & HARRISON G	1,837.22
MCCARTHY JORDANA M & PATRICK R	2,528.68	MCLUSKEY PETER K	4,666.20
MCCARTHY RUTH F YORK & RONALD J	713.79	MCMAHON JAMES T & SUSAN W	4,000.20 5,419.26
MCCARTHY SEAN P & TERRENCE J TRUSTEES	3,892.35		
		MCMAHON SUSAN W	1,583.12
MCCARTHY STEPHEN E & CHERI M	2,751.98	MCMANN JAMES A & COLLEEN P	2,977.59
MCCARTHY SUSAN TRUSTEE	16,420.25	MCMANUS LAWRENCE & REYNOLDS ANNE	5,191.34
MCCARTHY THOMAS F TRUSTEE	12,215.28	MCNALLY ELIZABETH A & ROBERT J	4,247.32
MCCARTHY VIRGINIA	2,766.61	MCNAMARA CAROLYN K & JOHN F	3,736.04
MCCLAIN THOMAS W TRUSTEE	4,881.03	MCNAMEE AGNES C	2,259.95
MCCLAIN THOMAS W TRUSTEE	1,355.20	MCNERNEY MICHAEL J	3,622.08
MCCLELLAN BRUCE & LINDA	2,835.91	MCNICHOLAS SUZANNE E & REGIS	1,960.42
MCCLELLAND MARY LOUISE	1,885.73	MCPHEETERS PETER	1,716.33
MCCONNELL HELEN GLEN TRUSTEE	7,292.67	MCSWEENEY DENIS P & CELESTE M	2,387.77
MCCRAE DOUGLAS M & VIRGINIA B	4,382.84	MCWILLIAMS CAROL J	4,529.91
MCCRAE JOHN D & DEIRDRE E	1,076.46	MEAD J MARTIN	2,249.94
MCCRILLIS ROBERT A	120.12	MEADOW GLEN LLC	3,939.32
MCCRILLIS ROBERT A	895.51		3,939.32 29.72
		MEADOW GLEN LLC	
MCCRILLIS ROBERT A	67.76	MEAGHER MICHAEL J & LOIS	4,338.95
MCCRILLIS ROBERT A	5,142.06	MEAGHER MICHAEL J & LOIS	5,907.44
MCCRILLIS ROBERT A	538.23	MEDEIROS ROSS & KATHRYN	1,854.16
MCCRILLIS ROBERT A	1,014.86	MEEHAN MAINE REALTY TRUST	2,401.63
MCCRILLIS ROBERT A & SUZANNE M	82.39	MEHLHORN RALPH E & EILEEN L TRUSTEES	1,817.20
MCCRILLIS ROBERT A & SUZANNE M	895.51	MEIER KENNETH E & ROSE J TRUSTEES	2,556.40
MCDEVITT SUSAN	1,682.45	MEIROWITZ ELIZABETH B TRUSTEE	1,374.45
MCDONALD PETER H & LINDA D TRUSTEES	3,819.20	MELLEY JOHN J & NEAL F TRUSTEES	4,793.25
MCDONALD SUSAN	8.32	MELNIKOFF DEBORAH KINGSBURY	3,846.92
MCDONNELL KEVIN B & MARY LORETA	3,794.56	MENARD RAYMOND I & CLAIRE	1,263.57
MCDOUGALD FRANK A	7,844.76	MENARD RAYMOND I & CLAIRE D	65.45
MCDOUGALD FRANK A JR & MARTHA L	8,613.22	MERCER GERTRUDE M	2,457.84
	0,010.22		2,707.04

MERCHANT WILLIAM	8,526.21	MOLLOY JOHN W & KATHLEEN S	5,466.23
MERRILL GEORGE H HEIRS	84.70	MOLSON ANDREW T ET AL	7,604.52
MERRILL KAREN L	2,194.50	MOLSON ANDREW T ET AL	1,412.95
MERRILL NORMAN P & JUDITH A TRUSTEES	5,570.95	MONSAERT LENORE A & RICHARD	2,497.11
MERRILL REBECCA A & RICHARD K	1,134.98	MONTAGNER MARC & LAROSE MARY KAE	29,916.04
MERRILL TERRY C & CAROLINE	5,284.51	MONTELLO MICHAEL R & ELIZABETH J	1,489.18
MERRITT GEORGE W & MARTHA	3,175.48	MONTEMERLO KEVIN R	4,774.77
MERROW WESCOTT R & ELIZABETH B	450.45	MOODY KAVIN W & VIRGINIA C	3,748.36
MERROW WESCOTT ROSSMAN & ELIZABETH B	2,904.44	MOODY KAVIN W & VIRGINIA C	1,276.66
MERRY JOHN C III	1,821.05	MOON MARCIE M & CURTIS CAROLYN C	3,565.87
MERZIGIAN JAKE & VARTI TRUSTEES	5,262.95	MOON ROBERT & BARBARA TRUSTEES	2,877.49
MESERVE ALBERT W & BEVERLY J	2,506.35	MOONEY LOUISE J	309.54
MESERVE LANE REALTY TRUST	1,354.43	MOONEY LOUISE J	779.24
MESERVE STANLEY F & BARBARA S	3,218.60	MOONROSE LLC	80.70
MESSER MARK W & CARLSON ELIZABETH A	2,684.22	MOORE JEFFREY G & YOURINE S A	6,056.82
METCALFE MICHAEL S & JENNIFER L	1,902.67	MOORE JOHN & ANN MARIE TRUSTEES	3,001.46
MEYER ELAINE A	2,004.31	MOORE-RENFROM SHERRY & PAUL W	6,775.23
MEYER FAMILY REALTY TRUST	8,230.53	MORAN JOHN T & BEDELIA A	4,311.23
MEYER PRUDENCE S & BUTASH SUSANNAH R	9,136.82	MORANG JAMES B	2,349.27
MEYER RICHARD T & JANIS M	5,535.53	MORELLI MICHAEL J & KERRY H	3,280.97
MEYER ROBERT B TRUSTEE	1,302.84	MORGAN CAROLYN M	2,134.44
MEYER ROGER F & JOAN S TRUSTEES	408.10	MORGAN PAMELA A	954.03
MIDDLETON MARJORIE D & JOHN L JR	3,179.33	MORGENSTERN SAUL P & ROTHENSTEIN JULIE	7,398.93
MIDGLEY FAMILY REVOCABLE TRUST	6,715.94	MORISON MARY PARK	2,601.83
MIGDELANY KAREN E & HERRON DONNA TRUSTEE	3,929.31	MORRIS CYNTHIA P & STEPHEN A	4,583.81
MILBURN JAMES R & NANCY H	2,453.99	MORRISSEY MARY ANN & JOHN	3,924.69
MILES DANIEL F	1,670.90	MORROW DAVID & DENISE	5,169.78
MILLARD FAMILY TRUST	4,839.45	MORSE ALBERT H & PRISCILLA G	1,996.61
MILLER ALEXANDRA MACFARLAND	3,854.62	MORSE DAWN J	2,035.11
MILLER DOUGLAS & SUSANNE	5,286.05	MORSE PHILIP A	2,865.17
MILLER DOUGLAS T & SUSANNE ELIN	11,063.36	MORTON ALISON J	1,060.29
MILLER EILEEN M	3,595.90	MORTON DANA R	833.91
MILLER G CHRISTOPHER & D KIMBERLEY	2,316.93	MORTON DAVID C & CARLENE R	1,065.68
MILLER JO & BOSHOLD RAYMOND	3,657.50	MORTON MICHAEL S & SUSAN M	4,467.54
MILLER JUDITH L	3,835.37	MORTON WENDY	1,084.16
MILLER KAREN A	6,081.46	MOSER STEPHEN J & DENISE A	3,090.78
MILLER LOUIS F & JILL A TRUSTEES	4,535.30	MOSHER LIONEL W	1,175.79
MILLIAN NANCY L	2,737.35	MOSHER RAYMOND E SR & DOROTHY M	910.14
MILLIGAN ELIZABETH P	752.29	MOTES HEATHER	12.32
MILLS ROAD ASSOCIATES LLC	4,743.20	MOTES HEATHER	1,516.90
MILTON KATHLEEN M	1,473.78	MOULTON CHRISTOPHER H & MAIRIN E	622.16
MINCHELLO JAMES B & LINDA J	20,394.22	MOULTON JEAN C	2,425.50
MINIHANE PETER & PATRICIA	4,336.64	MOUNTAIN TOPS INC	60.60
MINNIHAN BRIAN & PRUDENCE LIVING TRUST	3,867.71	MOUNTAIN TOPS INC	3,587.43
MISELIS RANDALL W TRUSTEE	1,551.55	MRS J J INC	3,208.59
MISTRETTA DAVID A & RITA H	1,473.01	MULLARKY KEVIN H & TERRY L TRUSTEES	2,879.03
MITCHELL ELIZABETH A TRUSTEE	2,282.28	MULLEN SEAN P & MARY LOU J	2,380.84
MITCHELL JON A & SUSAN I	6,217.75	MULLER HELEN	2,860.55
MITCHELL JOSEPH	2,098.25	MULLIGAN JAMES L JR & GWEN L	2,237.62
MITCHELL ROBERT J & DANA DEBORAH A	3,501.19	MULLIN JEROME L	2,333.87
MITCHELL STEPHEN L	2,209.13	MULVIHILL KRISTEN ANDREA	12,089.00
MM AT WILDES LLC	496.65	MULVIHILL MARY JANE & JASON D	14,261.94
MOBLEY ALICE BURR	3,827.67	MUNITZ HENRY A & ANGELA J	3,488.87
MOIR ALLAN K & DONNA L	1,677.06	MUNSON STUART C & JAMES H	4,087.93
MOLINARI DEBORAH E	2,306.15	MURPHY ANGELA C & THOMAS W	5,202.89
MOLINE GLORIA J & ERIK G	415.03	MURPHY CHARLES M	7,523.67
MOLLER WILLIAM W C & DAVIS MARION M	12,607.98	MURPHY EDMUND J & ELAINE	2,514.05

MURPHY JOSEPH P & DONNA M1,446.83NICKERSON WILLIAM M2,749.MURPHY PAUL P3,521.98NICKERSON WILLIAM M4,376.MURPHY PAUL P & GOLDMAN MEGAN M1,057.98NICKERSON-SMITH MARJORIE4,477.MURPHY PETE TRUSTEE5,485.48NIEUWKERK WILLEM & DEBORAH3,068.MURPHY PETER TRUSTEE5,489.33NIEUWKERK WILLEM F & MARIA N6,127.MURPHY ROBERT & ANN H IRREVOCABLE TRUST5,114.34NINE OLD FORT LLC7,287.MURPHY ROBERT T & ELIZABETH A20,230.21NISSAN MOTOR ACCEPTANCE CORP102.MURPHY SHARON E3,194.73NIXON WILLIAM A & KATHERINE O14,213.MURPHY TIMOTHY J & WENDY2,340.03NOBLE KENT J & KIMBERLY A3,792.MURRAY DEAN L & AMANDA D4,580.73NOBLE SANDRA E2,874.MURRAY EARL B3,762.99NOMPLEGGI S JOHN & PAULA1,543.MURRAY JAMES M SR TRUSTEE4,951.87NONIS GREGORY & E H728.MUSE CHRISTOPHER P & MINDY MILLER3,209.36NORBY DORSET1,925.MUSE ELIZABETH A1,037.96NORMANDIN KELLY G1,064.MUSE THOMAS W887.04NORTHERN NE TEL OPERATION10.MUSE THOMAS W & SUE ELLEN4,698.54NORTHERN NEW ENGLAND TELEPHONE2,288.	.25 .67 .68 .55 .45 .66 .28 .49 .43 .25 .41 .85 .42 .00 .91 .01 .44 .00 .12
MURPHY JOSEPH P & DONNA M1,446.83NICKERSON WILLIAM M2,749.MURPHY PAUL P3,521.98NICKERSON WILLIAM M4,376.MURPHY PAUL P & GOLDMAN MEGAN M1,057.98NICKERSON-SMITH MARJORIE4,477.MURPHY PETE TRUSTEE5,485.48NIEUWKERK WILLEM & DEBORAH3,068.MURPHY PETER TRUSTEE5,489.33NIEUWKERK WILLEM F & MARIA N6,127.MURPHY ROBERT & ANN H IRREVOCABLE TRUST5,114.34NINE OLD FORT LLC7,287.MURPHY ROBERT T & ELIZABETH A20,230.21NISSAN MOTOR ACCEPTANCE CORP102.MURPHY SHARON E3,194.73NIXON WILLIAM A & KATHERINE O14,213.MURPHY TIMOTHY J & WENDY2,340.03NOBLE KENT J & KIMBERLY A3,792.MURRAY DEAN L & AMANDA D4,580.73NOBLE SANDRA E2,874.MURRAY EARL B3,762.99NOMPLEGGI S JOHN & PAULA1,543.MURRAY JAMES M SR TRUSTEE4,951.87NONIS GREGORY & E H728.MUSE CHRISTOPHER P & MINDY MILLER3,209.36NORBY DORSET1,925.MUSE ELIZABETH A1,037.96NORMANDIN KELLY G1,064.MUSE THOMAS W887.04NORTHERN NE TEL OPERATION10.MUSE THOMAS W & SUE ELLEN4,698.54NORTHERN NEW ENGLAND TELEPHONE2,288.	.67 .68 .55 .45 .66 .28 .49 .43 .25 .41 .85 .42 .00 .91 .01 .44 .00 .12
MURPHY PAUL P3,521.98NICKERSON WILLIAM M4,376.MURPHY PAUL P & GOLDMAN MEGAN M1,057.98NICKERSON-SMITH MARJORIE4,477.MURPHY PETE TRUSTEE5,485.48NIEUWKERK WILLEM & DEBORAH3,068.MURPHY PETER TRUSTEE5,489.33NIEUWKERK WILLEM F & MARIA N6,127.MURPHY ROBERT & ANN H IRREVOCABLE TRUST5,114.34NINE OLD FORT LLC7,287.MURPHY ROBERT T & ELIZABETH A20,230.21NISSAN MOTOR ACCEPTANCE CORP102.MURPHY SHARON E3,194.73NIXON WILLIAM A & KATHERINE O14,213.MURPHY TIMOTHY J & WENDY2,340.03NOBLE KENT J & KIMBERLY A3,792.MURRAY DEAN L & AMANDA D4,580.73NOBLE SANDRA E2,874.MURRAY EARL B3,762.99NOMPLEGGI S JOHN & PAULA1,543.MURRAY JAMES M SR TRUSTEE4,951.87NONIS GREGORY & E H728.MUSE CHRISTOPHER P & MINDY MILLER3,209.36NORBY DORSET1,925.MUSE THOMAS W887.04NORTHERN NE TEL OPERATION10.MUSE THOMAS W & SUE ELLEN4,698.54NORTHERN NEW ENGLAND TELEPHONE2,288.	.68 .55 .45 .66 .28 .49 .43 .25 .41 .85 .42 .00 .91 .01 .44 .00 .12
MURPHY PAUL P & GOLDMAN MEGAN M1,057.98NICKERSON-SMITH MARJORIE4,477.MURPHY PETE TRUSTEE5,485.48NIEUWKERK WILLEM & DEBORAH3,068.MURPHY PETER TRUSTEE5,489.33NIEUWKERK WILLEM F & MARIA N6,127.MURPHY ROBERT & ANN H IRREVOCABLE TRUST5,114.34NINE OLD FORT LLC7,287.MURPHY ROBERT T & ELIZABETH A20,230.21NISSAN MOTOR ACCEPTANCE CORP102.MURPHY SHARON E3,194.73NIXON WILLIAM A & KATHERINE O14,213.MURPHY TIMOTHY J & WENDY2,340.03NOBLE KENT J & KIMBERLY A3,792.MURRAY DEAN L & AMANDA D4,580.73NOBLE SANDRA E2,874.MURRAY EARL B3,762.99NOMPLEGGI S JOHN & PAULA1,543.MUSE CHRISTOPHER P & MINDY MILLER3,209.36NORBY DORSET1,925.MUSE ELIZABETH A1,037.96NORMANDIN KELLY G1,064.MUSE THOMAS W887.04NORTHERN NE TEL OPERATION10.MUSE THOMAS W & SUE ELLEN4,698.54NORTHERN NEW ENGLAND TELEPHONE2,288.	.55 .45 .66 .28 .49 .43 .25 .41 .85 .41 .85 .42 .00 .91 .01 .44 .00 .12
MURPHY PETE TRUSTEE5,485.48NIEUWKERK WILLEM & DEBORAH3,068.MURPHY PETER TRUSTEE5,489.33NIEUWKERK WILLEM F & MARIA N6,127.MURPHY ROBERT & ANN H IRREVOCABLE TRUST5,114.34NINE OLD FORT LLC7,287.MURPHY ROBERT T & ELIZABETH A20,230.21NISSAN MOTOR ACCEPTANCE CORP102.MURPHY SHARON E3,194.73NIXON WILLIAM A & KATHERINE O14,213.MURPHY TIMOTHY J & WENDY2,340.03NOBLE KENT J & KIMBERLY A3,792.MURRAY DEAN L & AMANDA D4,580.73NOBLE SANDRA E2,874.MURRAY EARL B3,762.99NOMPLEGGI S JOHN & PAULA1,543.MUSE CHRISTOPHER P & MINDY MILLER3,209.36NORBY DORSET1,925.MUSE ELIZABETH A1,037.96NORMANDIN KELLY G1,064.MUSE THOMAS W887.04NORTHERN NE TEL OPERATION10.MUSE THOMAS W & SUE ELLEN4,698.54NORTHERN NEW ENGLAND TELEPHONE2,288.	.45 .66 .28 .49 .43 .25 .41 .85 .42 .00 .91 .01 .44 .00 .12
MURPHY PETER TRUSTEE5,489.33NIEUWKERK WILLEM F & MARIA N6,127.MURPHY ROBERT & ANN H IRREVOCABLE TRUST5,114.34NINE OLD FORT LLC7,287.MURPHY ROBERT T & ELIZABETH A20,230.21NISSAN MOTOR ACCEPTANCE CORP102.MURPHY SHARON E3,194.73NIXON WILLIAM A & KATHERINE O14,213.MURPHY TIMOTHY J & WENDY2,340.03NOBLE KENT J & KIMBERLY A3,792.MURRAY DEAN L & AMANDA D4,580.73NOBLE SANDRA E2,874.MURRAY EARL B3,762.99NOMPLEGGI S JOHN & PAULA1,543.MUSE CHRISTOPHER P & MINDY MILLER3,209.36NORBY DORSET1,925.MUSE ELIZABETH A1,037.96NORMANDIN KELLY G1,064.MUSE THOMAS W887.04NORTHERN NE TEL OPERATION10.MUSE THOMAS W & SUE ELLEN4,698.54NORTHERN NEW ENGLAND TELEPHONE2,288.	.66 .28 .49 .43 .25 .41 .85 .42 .00 .91 .01 .44 .00 .12
MURPHY ROBERT & ANN H IRREVOCABLE TRUST5,114.34NINE OLD FORT LLC7,287.MURPHY ROBERT T & ELIZABETH A20,230.21NISSAN MOTOR ACCEPTANCE CORP102.MURPHY SHARON E3,194.73NIXON WILLIAM A & KATHERINE O14,213.MURPHY TIMOTHY J & WENDY2,340.03NOBLE KENT J & KIMBERLY A3,792.MURRAY DEAN L & AMANDA D4,580.73NOBLE SANDRA E2,874.MURRAY EARL B3,762.99NOMPLEGGI S JOHN & PAULA1,543.MURRAY JAMES M SR TRUSTEE4,951.87NONIS GREGORY & E H728.MUSE CHRISTOPHER P & MINDY MILLER3,209.36NORBY DORSET1,925.MUSE THOMAS W887.04NORTHERN NE TEL OPERATION10.MUSE THOMAS W & SUE ELLEN4,698.54NORTHERN NEW ENGLAND TELEPHONE2,288.	.28 .49 .43 .25 .41 .85 .42 .00 .91 .01 .01 .00 .12
MURPHY ROBERT T & ELIZABETH A20,230.21NISSAN MOTOR ACCEPTANCE CORP102.MURPHY SHARON E3,194.73NIXON WILLIAM A & KATHERINE O14,213.MURPHY TIMOTHY J & WENDY2,340.03NOBLE KENT J & KIMBERLY A3,792.MURRAY DEAN L & AMANDA D4,580.73NOBLE SANDRA E2,874.MURRAY EARL B3,762.99NOMPLEGGI S JOHN & PAULA1,543.MURRAY JAMES M SR TRUSTEE4,951.87NONIS GREGORY & E H728.MUSE CHRISTOPHER P & MINDY MILLER3,209.36NORBY DORSET1,925.MUSE ELIZABETH A1,037.96NORMANDIN KELLY G1,064.MUSE THOMAS W887.04NORTHERN NE TEL OPERATION10.MUSE THOMAS W & SUE ELLEN4,698.54NORTHERN NEW ENGLAND TELEPHONE2,288.	.49 .43 .25 .41 .85 .42 .00 .91 .01 .01 .44 .00 .12
MURPHY SHARON E3,194.73NIXON WILLIAM A & KATHERINE O14,213.MURPHY TIMOTHY J & WENDY2,340.03NOBLE KENT J & KIMBERLY A3,792.MURRAY DEAN L & AMANDA D4,580.73NOBLE SANDRA E2,874.MURRAY EARL B3,762.99NOMPLEGGI S JOHN & PAULA1,543.MURRAY JAMES M SR TRUSTEE4,951.87NONIS GREGORY & E H728.MUSE CHRISTOPHER P & MINDY MILLER3,209.36NORBY DORSET1,925.MUSE ELIZABETH A1,037.96NORMANDIN KELLY G1,064.MUSE THOMAS W887.04NORTHERN NE TEL OPERATION10.MUSE THOMAS W & SUE ELLEN4,698.54NORTHERN NEW ENGLAND TELEPHONE2,288.	.43 .25 .41 .85 .42 .00 .91 .01 .44 .00 .12
MURPHY TIMOTHY J & WENDY2,340.03NOBLE KENT J & KIMBERLY A3,792.MURRAY DEAN L & AMANDA D4,580.73NOBLE SANDRA E2,874.MURRAY EARL B3,762.99NOMPLEGGI S JOHN & PAULA1,543.MURRAY JAMES M SR TRUSTEE4,951.87NONIS GREGORY & E H728.MUSE CHRISTOPHER P & MINDY MILLER3,209.36NORBY DORSET1,925.MUSE ELIZABETH A1,037.96NORMANDIN KELLY G1,064.MUSE THOMAS W887.04NORTHERN NE TEL OPERATION10.MUSE THOMAS W & SUE ELLEN4,698.54NORTHERN NEW ENGLAND TELEPHONE2,288.	.25 .41 .85 .42 .00 .91 .01 .44 .00 .12
MURRAY DEAN L & AMANDA D4,580.73NOBLE SANDRA E2,874MURRAY EARL B3,762.99NOMPLEGGI S JOHN & PAULA1,543MURRAY JAMES M SR TRUSTEE4,951.87NONIS GREGORY & E H728MUSE CHRISTOPHER P & MINDY MILLER3,209.36NORBY DORSET1,925MUSE ELIZABETH A1,037.96NORMANDIN KELLY G1,064MUSE THOMAS W887.04NORTHERN NE TEL OPERATION10MUSE THOMAS W & SUE ELLEN4,698.54NORTHERN NEW ENGLAND TELEPHONE2,288	.41 .85 .00 .91 .01 .44 .00 .12
MURRAY EARL B3,762.99NOMPLEGGI S JOHN & PAULA1,543.MURRAY JAMES M SR TRUSTEE4,951.87NONIS GREGORY & E H728.MUSE CHRISTOPHER P & MINDY MILLER3,209.36NORBY DORSET1,925.MUSE ELIZABETH A1,037.96NORMANDIN KELLY G1,064.MUSE THOMAS W887.04NORTHERN NE TEL OPERATION10.MUSE THOMAS W & SUE ELLEN4,698.54NORTHERN NEW ENGLAND TELEPHONE2,288.	.85 .42 .00 .91 .01 .44 .00 .12
MURRAY JAMES M SR TRUSTEE4,951.87NONIS GREGORY & E H728.MUSE CHRISTOPHER P & MINDY MILLER3,209.36NORBY DORSET1,925.MUSE ELIZABETH A1,037.96NORMANDIN KELLY G1,064.MUSE THOMAS W887.04NORTHERN NE TEL OPERATION10.MUSE THOMAS W & SUE ELLEN4,698.54NORTHERN NEW ENGLAND TELEPHONE2,288.	.42 .00 .91 .01 .44 .00 .12
MUSE CHRISTOPHER P & MINDY MILLER3,209.36NORBY DORSET1,925.MUSE ELIZABETH A1,037.96NORMANDIN KELLY G1,064.MUSE THOMAS W887.04NORTHERN NE TEL OPERATION10.MUSE THOMAS W & SUE ELLEN4,698.54NORTHERN NEW ENGLAND TELEPHONE2,288.	.00 .91 .01 .44 .00 .12
MUSE ELIZABETH A1,037.96NORMANDIN KELLY G1,064.MUSE THOMAS W887.04NORTHERN NE TEL OPERATION10.MUSE THOMAS W & SUE ELLEN4,698.54NORTHERN NEW ENGLAND TELEPHONE2,288.	.91 .01 .44 .00 .12
MUSE THOMAS W887.04NORTHERN NE TEL OPERATION10.MUSE THOMAS W & SUE ELLEN4,698.54NORTHERN NEW ENGLAND TELEPHONE2,288.	.01 .44 .00 .12
MUSE THOMAS W & SUE ELLEN 4,698.54 NORTHERN NEW ENGLAND TELEPHONE 2,288.	.44 .00 .12
	.00 .12
	.12
MYERS FRED G & MACCARTHY MARY C 2,792.79 NORTON MARY LOUISE 3,311.	
NABISCO 3 LLC 5,808.88 NORWOOD ROAD REALTY TRUST 3,277.	04
NABOR TRUST 1,114.96 NOTMAN DONALD D JR & PAMELA B 6,946.	.94
NADEAU BENJAMIN M & EMILY A 2,487.87 NOTMAN GERTRUDE L M 9,410.	
NADEAU MARK E & CHRISTINA B 8,908.90 NOVOTNY JAMES F 2,467	.85
NAGLE JOHN CO 1,134.98 NOYES JONATHAN E & MONICA B L 4,184.	
NAMIOTKA MICHAEL J & KAREN 3,029.18 NOYES MONICA B L & SARVER JILL I L 4,221.	
NAPLES ELIZABETH TRUSTEE 5,498.57 NOYES MONICA BETTINA LEACH 1,082	
NAPOLITANO FAMILY TRUST 9,357.04 NOYES MONICA CUSTODIAN 1,134.	
NARDI CHARLES L & MARIE J TRUSTEES 22,265.32 NUNAN CHRISTOPHER J 2,436.	
NASSAU TOWER REALTY LLC 4,104.10 NUNAN ELEANOR 1,850.	
NATIONAL BANK & TRUST CO 11,064.13 NUNAN ELEANOR 855.	
	.76
NAZZARO PAUL & GIULIA TRUSTEES 7,958.72 NUNAN KEITH B & RICHARD C 2,643.	
NC & MM MANAGEMENT LLC 6,135.36 NUNAN KEITH B & RICHARD C 2,524	
NEATHERY ELIZABETH 1,043.35 NUNAN NORMAN H & SHIRLEY C 1,911.	
NEATHERY ELIZABETH M 4,368.98 NUNAN RICHARD C & TERRI L 1,627.	
NEFF KIMBERLY 1,911.91 NUTTER FAMILY RESIDENCE TRUST 2,332.	
NELLIGAN JAMES P & KATHRYN A 3,018.40 NYPE RUSSELL H TRUSTEE 4,399.	
NELSON B KINLOCH JR 8,977.43 NYPE RUSSELL L 3,413.	
NELSON CLARENCE T & SARAH 15,751.12 OAKLEY GLEN C & JANE M 5,602.	
NELSON CLIFTON A JR & DANIELS ALYSON 3,968.58 OAKLEY JOSEPH C TRUSTEE 2,108.	
NELSON EDWARD J & JOYCE G 2,050.51 OBERT RICHARD J & SANDRA A TRUSTEES 1,421.	
NELSON ELLEN 1,452.22 O'BRIEN ANDREW L & LISA A 4,085.	
NELSON ELLEN 43.89 O'BRIEN ARNOLD & JOAN 2,745.	
NELSON ROBERT A & JOANNE C 2,730.42 O'BRIEN CHARLES J & MARY L LIFE ESTATE 4,592.	
NELSON VIRGINIA L TRUST 1,736.35 O'BRIEN CORNELIUS L & ELEANOR G 3,531.	
NESBIT CATHERINE A 3,663.66 O'BRIEN JEFFREY M & JAMIE M 5,003.	
NESHER JILL & ROBERT 2,327.71 O'BRIEN PATRICK G & GERALDINE 9,757.	
NESHER ROBERT A & JILL C 9,894.50 O'CALLAGHAN HUGH B & MARY K 1,064.	
NEST BENJAMIN F & SARA M 3,437.28 OCEAN AVENUE REALTY TRUST 3,891.	
NEUTELD THOMAS 3,143.91 OCEAN AVENUE REALT THOST 3,691.	
NEWCOMB CHARLES & DUFFY CATHERINE 5,596.36 OCEAN VIEW TRUST 4,660.	
NEY BARBARA G 6,186.95 OCEAN VIEW THOST 4,000.	
NICHOLS RAYMOND S & ELLEN L 4,688.53 O'CONNOR ALEXEI L 1,041.	
NICHOLS RATINIOND 3 & ELLEN L 4,000.55 O CONNOR ALEXEL 1 1,041. NICHOLS ROSEMARY D 1,457.61 O'CONNOR JAY JR & MICHAEL 7,981.	
NICHOLS ROSEMARY D 1,457.61 O CONNOR JAY JR & MICHAEL 7,961. NICHOLS ROSEMARY DICKINSON 908.60 O'CONNOR JO-ANNE F 2,801.	
NICKERSON CHARLES L TRUSTEE 14,123.34 O'CONNOR TERRENCE G & LEAHEY JOAN M 14,270.	
NICKERSON CHARLES L TRUSTEE 14, 123.34 O CONNOR TERRENCE & & LEARET JOAN M 14, 270. NICKERSON CHARLES L TRUSTEE 70.84 ODDY JOHN G III & DIANE M 2,999.	
	.10

O'DONNELL JOHN M & FERREIRO ROXANA M	17,870.16	PAQUETTE MARK R & CYNTHIA S	3,123.89
OGDEN JENNIFER	98.56	PARENT KAREN J & GILMAN B	1,923.46
O'HARA JOHN & BARBARA	4,809.42	PARENT NICHOLAS	629.09
O'HARA KARL J & BARBARA	3,644.41	PARISEN MARGARET A & RICHARD	2,778.16
OLD SALT PANTRY & GIFTS	24.26	PARKER JOHN & JEANETTE	17,970.26
OLDE SCHOOL LLC	2,566.41	PAROLIN JAMES & NANCY TRUSTEES	5,388.46
O'LEARY RICHARD D TRUSTEE	4,063.29	PARRISH WILLIAM D & SHARON S	3,001.46
OLSEN ERIC & SALLY	3,116.96	PATTEN DAWN D & DONALD D	1,930.39
OLSON KARIN M	1,676.29	PATTEN DON & DAWN	28.41
OLVER WILLIAM M & MANDY H	4,679.29	PATTEN DONALD D & DAWN D	2,457.07
O'NEILL EDWARD J JR	6,587.35	PATTILLO LINDA L	8,021.86
O'NEILL EUGENE F JR	4,958.03	PATTISON TIMOTHY & SOLOMON HARRIET	3,267.11
O'NEILL GARY MICHAEL & FRAZEE CYNTHIA HO	475.09	PAUL CINDY R	639.10
O'NEILL LINDA D	1,573.11	PAVLIC JOHN C & JESSIKA G	2,314.62
O'NEILL LINDA D	13,923.91	PAYNE LEO R & SUZANNE M	2,963.73
O'NEILL LINDA D	8,285.97	PEARCE ROBERT H	5,611.76
O'NEILL NANCY R TRUSTEE	3,445.75	PEARCE ROBERT H	1,426.04
O'NEILL TIMOTHY J	76,611.15	PEARLMUTTER NINA & FRINK ORRIN	6,464.15
O'NEILL TIMOTHY J & LINDA D	5,379.99	PEARSE DEBORAH M & DONATH BRUCE	7,546.00
ORAHAM STEVEN K & SAMSON JAMES I	3,954.72	PEARSE DEBORAH M & DONATH BRUCE R	4,103.33
ORANSKY LORI L	2,650.34	PEARSON JACQUELINE W	1,134.21
ORCIANI JANE A	1,157.31	PELLETIER DAVID G & SARRETTE SUSAN M	3,334.87
O'REILLY ROBERT J	619.85	PELLETIER GREGORY J & SANDRA B	3,241.70
O'REILLY ROBERT J & SEIFRIDSBERGER WALTR	1,908.06	PELLETIER SANDRA J	5,472.39
ORMSBY CHARLES C	833.14	PENDERGAST CHERYLL	5,240.62
ORY ANDREW D & SAXE EDWARD A TRUSTEES	17,560.62	PENDERGAST CRAIG	3,346.42
ORY ANDREW DAVID & HAMMETT LINDA GAIL	13,396.46	PENDERGAST CRAIG A	2,976.82
ORY ANDREW DAVID & HAMMETT LINDA GAIL	339.57	PENDERGAST CRAIG A	143.99
ORZECH THEODORE R	425.04	PENSCO TRUST COMPANY	719.18
O'SHEA KELLY O	2,280.74	PEOPLES UNITED BANK	475.63
OSTER CAROL L & OLSON ROBERT L TRUSTEES	3,130.82	PEPIN KARL A	1,932.70
OSTHUES ROBERT H & DAVIS BETH A	4,831.75	PERKINS CARLA	14.86
OTIS FAMILY LIMITED PARTNERSHIP	3,175.48	PERKINS CARLA L	3,006.85
OTIS KAREN L & JAMES C	231.77	PERKINS CONSTANCE L	3,515.82
OTTMAN MARK S	2,226.84	PERKINS DONALD F & JEAN M	5,000.38
OWEN ANDREW P	4,183.41	PERKINS DONALD F & JEAN M	2,826.67
OWEN CHRISTOPHER JOHN & MARY HELEN	3,842.30	PERKINS HENRY S & SUZANNE C TRUSTEES	3,566.64
OWR LLC	966.35	PERKINS LEE S & ANN G	3,729.11
OWR LLC	13,484.24	PERKINS WILLIAM R & KATHLEEN M TRUSTEES	4,752.44
OWR LLC	414.65	PERLMUTTER RICHARD M & MAUREEN	8,654.03
OWR LLC	984.83	PERLOFF DAVID S & SANDRA L TRUSTEES	18,419.94
OXBRIDGE CORPORATION	4,239.62	PERRY CHRISTOPHER L & ANN MARIE	3,602.06
OZALIS SHEILA A & SMITH MARK A	5,396.93	PERRY JANET	3,424.19
PAGE LYMAN A	9,102.17	PERRY JILL	2,504.04
PAINE W ROBERT & EVELYN	2,605.68	PERRY RICHARD & CARLSON ELAINE	4,965.73
PAINTER STEPHEN H III & CORBEY ANN K	5,570.95	PERRY RICHARD J & CARLSON ELAINE M	1,275.12
PALAIMA ALPHONSE J & LEONORA	5,962.11	PERSSON RUTH C	2,767.38
PALERMO STEPHEN & GRETE	2,902.90	PETERS SUSAN BABCOCK	107.80
PALEY FAMILY HOMES	15,433.11	PETERSON ANNE	10,407.32
PALMER GRETCHEN E	3,069.99	PETERSON ANNE M TRUSTEE	34,678.49
PALMISANO SAMUEL & GAIER N	18,410.70	PETERSON DONNA M	1,076.46
PANAGIOTU MATTHEW W	15,009.61	PETERSON LAURIE E	3,516.59
PAPAZ G MICHAEL & JANE	4,141.83	PETERSON MARK A & ANNE M	20,197.87
PAPPALARDO WILMA A TRUSTEE	2,530.99	PETROS JAMES G & SUSANNE S TRUSTEES	6,357.89
PAPPAS RICHARD	845.46	PETROS JAMES G & SUSANNE S TRUSTEES	3,071.53
PAPPAS ROBERT A	2,364.67	PETTEGROVE LOIS M & GARRY G	9,883.72
PAPPAS ROBERT A & KATHLEEN A	1,111.11	PETTEGROW BRENT A	2,869.79
			,

PETTEGROW MARK DALE & WITEK JAMES	4,307.38	POWERS JULIA A	4,099.48
PHEBES LLC	5,975.20	PRASKAVICH CRAIG S	2,177.56
PHILBRICK CATHY A	1,129.59	PREBLE GAIL G	4,540.69
	817.74	PREBLE LUVERNE C	3,521.98
PHILBRICK DANIEL L & MARY	2,768.15	PREBLE ROBERT J & LUVERNE CLOUGH TRUSTEE	711.48
PHILBRICK DANIEL L JR & SHARON J	2,069.76	PRENDERGAST MARY ELAINE	7,498.26
PHILBRICK KEVIN L	2,324.63	PRENDERGAST MICHAEL D	1,044.89
PHILBRICK TERRY	1,936.55	PRENDERGAST MICHAEL D JR & KATHRYN L	2,648.03
PHILLIPS JOHN S	3,439.59	PRESTON RICHARD M & LILLY LORI	5,358.43
PHILLIPS LELAND A	2,176.02	PREVET JAMES & PATRICIA	2,996.84
PHILLIPS ROBIN	2,639.56	PRICHARD LINDSEY C	2,735.04
PHILLIPS WESLEY H & ELIZABETH A	5,741.89	PROCTOR HIRAM HEIRS	301.84
PHINNEY ALLISON W	11,779.46	PROCTOR PAMELA K	916.30
PIASECKI JOHN J JR	2,687.30	PROCTOR PAMELA K & TRAKIMAS WAYNE A	2,949.87
PICHETTE LINDA	3,300.22	PROG LEASING LLC	15.86
PIERCE GLORIA F	1,590.05	PULSIFER DAPHNE & BATES DANIEL W	2,940.63
PIERCE JAMES L & CATHERINE TRUSTEES	3,247.09	PURE CENTER FOR INTEGRATED HEA	72.69
PIERCE MARY T	13,595.89	PUTNAM JOSEPHINE F	1,573.88
PIMLEY SCOTT M & LANNING LORRI L	3,378.76	PUTNAM JOSEPHINE F & ARNOLD	1,631.63
PINCKNEY FAMILY LIVING TRUST	3,528.91	PUTNAM THOMAS J	85.47
PINCKNEY FAMILY LVNG TRUST & ELLIS JEAN	4,740.89	QUEEN GRACE EST	4,730.11
PINEL HELEN	6,143.06	QUEZADA ANNETTE P	5,416.95
PIRYLIS TRACY	1,458.38	QUIGLEY LESLIE CARGILL & WILLIAM F	5,388.46
PITNEY BOWES GLOBAL FINANCE	37.81	QUIGLEY STEVEN F & KAREN I	2,693.46
PLAISTED SCOTT L	2,080.54	QUILTER JOANNA BELL	1,899.59
PLAMONDON CHRISTOPHER J	1,308.23	QUINN REALTY TRUST	2,585.66
PLOURDE PAUL A & WESTCOTT LANA M	1,958.11	R & B HEINEMANN LLC	1,144.99
PLUNKETT ROBERT E & CATHERINE	3,202.43	RADFORD JOEY D & MEREDITH C	2,704.24
PMC REALTY	12,873.63	RADHAM PARK PROPERTIES LIMITED	1,923.46
POCHEBIT STEPHEN M & CELINE M	14,713.16	RAHIM JOYCE L	572.88
PODOLSKY ERIC W & ARENA ANGELA L TRSTEES	1,548.47	RAINES KRISTEN B	13,029.17
POIRIER DANIEL W & JANET L TRUSTEES	4,304.30	RAINES MERILEE	1,583.89
POLI JO ANN	2,390.85	RAINES MERILEE	6,610.45
POLI JOHN C TRUSTEE	1,495.34	RAINES MERILEE	153.23
POLI JOHN C TRUSTEE	1,273.58	RAMSEY DAVID L & TRACY A	8,260.56
POLI RITA	580.58	RAMSEY DAVID L & TRACY A	74.69
POLO JANET	1,075.69	RAMSEY ROBERT J TRUSTEE	7,224.91
POLO JANET M	1,074.15	RAMSEY ROBERT J TRUSTEE	4,801.72
POLO WILLIAM	1,076.46	RAMSEY THOMAS M ET AL	13,167.77
POLUBINSKI EDMUND JR TRUSTEE	2,509.43	RAND GEORGE C JR TRUSTEE	2,739.66
POND VIEW PROPERTIES LLC	3,001.46	RANDALL DEBORAH	1,901.90
POOLE CHRISTOPHER A TRUSTEE	16,337.86	RANDALL KENNETH W & BEVERLY	1,921.15
POORE NATHAN & JENNIFER	2,291.52	RANDALL LINDA A	1,644.72
POPE SHELDON P & HAMMOND MELANIE R	2,226.07	RAUM MARLENE TRUSTEE	3,205.51
PORPOISE PLACE PROPERTIES LLC	1,975.82	RAUSHER M MARY TRUSTEE	2,322.32
PORPOISE PLACE PROPERTIES LLC	4,864.86	RAVANELLO RENATO TRUSTEE	2,016.63
PORPOISE PLACE PROPERTIES LLC	930.93	RAYMOND BRYAN	1,802.57
PORT BUILDING TRUST	3,562.79	RAYMOND MARTINE B	2,594.13
PORT BUILDING TRUST	3,501.96	RAYMOND PETER W	1,295.91
PORT ENTERPRISES	37.88	RAYNOR KENNETH C & ANNE F TRUSTEES	1,904.21
PORT LOBSTER CO INC	3,177.79	RAYNOR KENNETH C & ANNE F TRUSTEES	3,036.88
POTENZA DANIEL P & JANET L	1,525.37	RAYWORTH DOUGLAS W & LINDA L	1,826.44
POWELL DAVID GOULD & ELAINE CATHERINE	3,671.36	READ REBECCA & JAMES	2,112.11
POWELL ROBERT M JR & JOANNE M	5,445.44	READ SARA M TRUSTEE	111.65
POWELL STEPHEN W & JANET S TRUSTEES	1,915.76	READ SARA M TRUSTEE	73.92
POWER MAURICE E & JANET L	1,076.46	READ SARA M TRUSTEE	87.01
POWER ROBERT A & ANN E	4,121.04	REAGAN MARIAN A & CHRISTOPHER	1,903.44
	,		,

REALE NANCY M & THEODORE J	9,086.77	RITCHIE JOHN CHARLES	4,341.26
REARDON PAUL J	4,838.68	RITCHIE SONDRA K	1,710.94
REDDEN MICHAELA A TRUSTEE	3,004.54	RIVERSIDE COTTAGE LLC	2,480.94
REDMOND JOHN J & STEPHANIE	1,620.85	RIVERVIEW LLC	6,951.56
REDMOND JOHN J & STEPHANIE THAYER	3,868.48	RIZZIERI GERALD A & MELISSA	6,894.58
REDMOND MICHAEL P & KAREN E	1,964.27	RIZZO BRENDA L ET AL	1,297.45
REES SUSAN J TRUSTEE	6,109.95	RIZZO MICHAEL J	1,059.52
REGAN CAROL TRUSTEE	3,035.34	RIZZOTTI DANA J & MCCAFFREY ERIKA M	1,968.12
REGAN KEVIN J TRUSTEE	4,526.06	ROACH WILLIAM N	1,975.05
REGAN MARY T TRUSTEE	3,447.29	ROBERGE RICHARD J & ELAINE J	4,598.44
REGAN PATRICK J TRUSTEE	5,345.34	ROBERGE SCOTT D & DIANE L	2,133.67
REGAN ROBERT F & SUSAN E	2,317.70	ROBERTS EVERETT L	1,034.88
REGAN THOMAS M TRUSTEE	2,328.48	ROBERTS EVERETT L	5,296.83
REID CHARLES E SR & CAROL	4,471.39	ROBERTS FREDERICK N	431.97
REID ENTERPRISES	54.29	ROBERTS MICHAEL P & SANDRA C	3,441.90
REID ENTERPRISES LLC	4,012.47	ROBERTS SUSAN B	2,816.66
REID GREGORY W & LYNN I	3,136.21	ROBERTSON JOHN F & TREUBIG ELLEN JANE	396.55
REID JANICE	1,119.58	<b>ROBINSON DAVIS R &amp; SUZANNE W</b>	3,136.98
REID ROBERT W & JANICE M	3,486.56	ROBINSON DAVIS R & SUZANNE W	5,467.00
REID VIRGINIA F TRUSTEE	1,837.99	ROBINSON PETER D & ELIZABETH	3,230.15
REIGELUTH JOHN B JR	1,986.60	ROCHE MATHEW R & KELLY M	2,896.74
REMINGER RICHARD T & BILLE G TRUSTEES	11,396.77	ROCK LEDGE LLC	17,659.95
RENSEL JOHN R & WIGLE CHRISTOPHER C	2,913.68	ROCKY COAST REALTY LLC	575.19
RENY MARTIN A	4,275.04	RODGERS ALLAN G	3,987.06
REYNOLDS ANNE	14,133.35	RODIGER W GREGORY III	7,287.28
REYNOLDS LEIGH	1,932.70	RODIGER WALTER G JR 2008 REV TRUST	5,058.90
REYNOLDS LEIGH L	4,418.26	RODRICK LAURENCE A & MARY JEAN	1,727.88
REYNOLDS PAMELA T	5,252.17	ROGERS DENNIS A & GRAY SUSAN S	2,245.32
RHUDICK JOANNA OLIVER & HUGHES KIMBERLY	1,650.11	ROGERS DOUGLAS & EGGENBERGER SUSAN	1,112.65
RHUMB LINE MOTOR LODGE INN	20,350.33	ROLLER MARK A & GAIL L	2,176.79
RICCARDI RENE G & HUSTON EDNA M	2,680.37	ROLLERI ANDREA & VAN SICKLE DENNIS E	7,821.66
RICE LINDA	9,815.19	ROMA PIZZA	7.70
RICE LINDA M	9,922.22	ROMINE DONALD J & RHODA M	2,271.50
RICE LOUISE S	1,105.72	ROMINE DONALD J & RHODA M	6,609.68
RICE ROBERT	11,708.62	RONAN CHRISTOPHER J & JANET M	2,062.83
	,	ROONEY LINDA M	
RICE STEPHEN & LOUISE	48.51		4,699.31
RICE STEPHEN H & LOUISE S	2,435.51	ROPER MATTHEW A & KRISTIN	3,411.10
RICHARD CATHERINE A	1,204.28	ROSE ALICE L TRUSTEE	1,987.37
RICHARD CATHERINE A & GERALD M	4,774.77	ROSE HIPS LLC	5,828.90
RICHARDS SUSAN H	3,390.31	ROSE JOYCE L TRUSTEE	4,482.17
RICHARDSON JUDITH	5,434.66	ROSENFELD R CRAIG REVOCABLE TRUST	2,468.62
RICHARDSON TODD A	1,015.63	ROSNER FAMILY LIVING TRUST	1,060.29
RICHARDSON TODD A & MORGAN PAMELA	3,625.16	ROSS FREDERICK S & MILLIGAN ELIZABETH B	2,867.48
RICHTER ALEXANDER G	4,510.66	ROSS GERALD & LAURA J	3,040.73
RICKER ROBERT & MARY	2,068.99	ROSS LAURA J & GERARD	5,576.34
RIDINGS ROSEANN M & MACHADO ROBERT B	1,727.11	ROSS MARY E	3,438.05
RIDLON GARY & MARJORY	2,168.32	ROSS MICHAEL B & JANE E	3,845.38
RIELLY KATHERINE A	4,006.31	ROSS STEPHEN J & HOLLY C	1,813.35
RIGGIERI ALBERT A JR & JUDITH F	5,188.26	ROSSICS DAVID J & NICOLE J	2,201.43
RIGNEY BRIAN F & FITZPATRICK RICHARD	12,402.39	ROTE ESTHER LOUISE	846.23
	13,898.50		5,916.68
RINALDI JOHN F & POWELL BRIAN	3,700.62	ROTHROCK EILEEN & STEVEN H	1,815.66
RINALDI JOHN F REVOCABLE TRUST	4,986.52	ROUSSEAU LAURIE C & SHAWN D	3,009.93
RINALDI JOHN F REVOCABLE TRUST	9,227.68	ROWE KENNETH E TRUSTEE	15,079.68
RIPTON JOHN & BARBARA	2,409.33	ROWE ROBERT P & LYNDA A	3,217.83
RISIGO LAWRENCE J & SUSAN P	4,806.34	ROWELL-VERALLO VERMEN	3,774.54
RITCHIE CHERYL	2,847.46	ROWELL-VERALLO VERMEN	11,817.96

ROWELL-VERALLO VERMEN	80.85	SCHAUB DILLON JANET S & SCHAUB THOMAS F	1,042.58
RUBERO JOHN & DEBORAH	1,833.37	SCHAUB DILLON JANET S & SCHAUB THOMAS F	180.18
RUEL JENNIFER A & RICHARD R	2,862.09	SCHAUB DILLON JANET S & SCHAUB THOMAS F	1,100.33
RUFF HAROLD C JR & CATHERINE A	2,344.65	SCHERER ELIZABETH A & STEVICK GLEN R	6,338.64
RUGGLES ANN D & REBECCA L TRUSTEES	441.21	SCHERWIN RONALD J	3,130.05
RUGGLES THOMAS M & JEANNE P	2,450.14	SCHICIANO EDWARD S & LYNDA S	4,216.52
RUSCONI MARK & BRIDGE MARY	2,469.39	SCHIFF MARK & ERICK	837.76
RUSKOSKI LINDA M	5,356.89	SCHLEGEL KAREN A	1,258.18
RUSSELL BARBARA H	12,658.80	SCHLEGEL RITA A	2,143.68
RUSSELL ELIZABETH S TRUSTEE	5,426.19	SCHLEIF KELVIN O & STACY L	4,264.26
RUSSO MARK J & NANCY A	4,292.75	SCHMALZ CARL N JR & DOLORES T	3,883.88
RYAN STEPHEN D & PATRICIA M			
	1,493.03	SCHMID PETER & FARRELL MARGARET	19,997.67
RYAN TRACY M & JOSEPH	3,592.05	SCHMIDT ANTON A & MARILYN L	5,602.52
RYAN WINSTON C & CHRISTINE B TRUSTEES	5,505.50	SCHMIDT BRUCE W & JILL	2,465.54
RYBCZYK STEPHEN M & CAROLE A	6,104.56	SCHMIDT BRUCE W & JILL K	546.70
SABOSKI ELEANOR	640.64	SCHMIDT STEPHEN R & ELIZABETH	2,221.45
SABOSKI ELEANOR MARGARET	1,557.71	SCHMITT WENDY J	126.28
SADLER STEVEN M & MACDONALD MELISSA A	3,636.71	SCHMITT WENDY J	40.04
SAHIN KENAN	237.93	SCHMITT WENDY J	36.19
SAHIN KENAN	1,550.78	SCHMITT WENDY J	81.62
SAHIN KENAN	237.16	SCHMITT WENDY J	11,761.75
SAHIN KENAN E	9,966.88	SCHOENER CAROL L	2,597.98
SAHIN KENT E	11,058.74	SCHOFIELD BETTE	5,460.07
SAHRMANN THOMAS R TRUSTEE	2,229.15	SCHOLDER DAVID M & TARA E	2,987.60
SALINARO LIVING TRUST	3,830.75	SCHRIESHEIM CHESTER A & LINDA M	3,086.93
SALO JOHN E & KRISTINE E	3,026.10	SCHUDROFF MICHAEL	16,715.16
SALT AND HONEY	213.44	SCHULER ROBERT & LINDA	3,875.41
SALTER BARRY M & MORRIS CAROL R	2,089.01	SCHURIAN NANCY C & HERBERT G TRUSTEES	6,430.27
SALVAS DENIS & ROXANNE	10.32	SCHWARTZ ELISSA	5,574.03
SALVAS DENIS & ROXANNE	58.37	SCHWARTZ HAROLD E	3,675.21
SAMPSON COLL REVOCABLE TRUST	5,310.69	SCIBELLI CAROLYN V	2,981.44
SAMSON JAMES M & DANA	2,288.44	SCIENTIFIC GAMES INTERNATIONAL	17.94
SAMUELS LOIS A	585.97	SCIERA KARI L	3,035.34
SAMUELS WILLIAM P & LOIS ANN	7,854.00	SCIPIO REAL ESTATE INVESTMENTS LP	13,437.27
SANBORN ROBERTA A	1,796.41	SCOLLINS JOHN R JR & JEAN M	4,666.20
SAND DOLLAR HOLDINGS LLC	3,988.60	SCOLLINS JOHN R JR & JEAN M	3,468.85
SANDERS ANN C & COURNOYER KATHLEEN	1,643.95	SCONTSAS GEORGE P & DONNA L	3,115.42
SANDERS NEAL D TRUSTEE	3,169.32	SCOTT DENIS & PATRICIA	2,032.80
SANDERS ROBERT W & ANN C M	2,344.65	SCOTT WILLIAM W & NINA SAVIN	2,924.46
	,		
SANDERSON ELEONORE P	2,939.86	SCOTTS WOODS LLC	1,198.89
SANDIFER MICHAEL & ALICE B TRUSTEES	16,501.87	SCOWCROFT BRENT TRUSTEE	3,069.99
SANDLER JAMES	3,806.88	SCRIBNER ROBERT	2,358.51
SANDPIPER CAPITAL MANAGEMENT II LLC	7,902.51	SEA ROSE FAMILY LIMITED PARTNERSHIP	6,532.68
SARBACKER MICHAEL R & DEBORAH S	1,900.36	SEABURY JOHN D & CAROL L	5,517.82
SARGENT PAMELA E	1,304.38	SEACOAST HOLDINGS LLC	8,099.63
SAUNDERS DANIEL J & PATRICIA L	2,095.94	SEAPORT DEVELOPMENT GROUP LLC	396.55
SAVASTANO ANDREA G FAMILY TRUST	2,313.85	SEAPORT DEVELOPMENT GROUP LLC	6,025.25
SAVONA JACK & ANNE	2,593.36	SEASIDE HOTEL ASSOCIATES LIMIT	2,620.23
SAWYER CHRISTINE M ET AL TRUSTEES	2,196.04	SEASIDE HOTEL ASSOCIATES LIMITED	17,034.71
SAXONY IMPORTS	10.09	SEASIDE HOTEL ASSOCIATES LIMITED	4,517.59
SCANDARIATO PETER J & SUSAN M	2,825.90	SEASIDE HOTEL ASSOCIATES LIMITED	37,950.22
SCANLON JANE ETHERINGTON & JAMES	1,783.32	SEAVER RAYMOND K & SUSAN E	1,935.78
SCANNELL MARY M & MARK E	3,335.64	SEAVEY ANN	1,909.60
SCARBOROUGH WILLIAM B JR	3,769.92	SEAVEY DAVID LUNT	222.53
SCARBOROUGH WILLIAM JR	1,734.81	SEAVEY H STEDMAN & ELIZABETH P	3,592.05
SCHARFF PETER B & SCHARFF JANET R	3,949.33	SEAVEY ROGER A & LUCILLE D	2,302.30
SCHAUB DILLON JANET S & SCHAUB THOMAS F	3,439.59	SEAWARD CLAIRE & RANSONE JANE S	2,510.20
	-,		_,0.0.20

SECKINGER DANIEL L & PATRICIA M	26,749.80	SHUSTER ALBERT E & G VIRGINIA	4,112.57
SEELEY MARK E	1,262.80	SIDARI JOSEPH N & KAREN O	5,201.35
SEIBEL KELLY & PETER	2,253.79	SIDERIDES ELLIOT J TRUSTEE	29,293.88
SEITZ BRADLEY J & HEIDI E	3,804.57	SIDERIDES THEOFANIDIS ELIZABETH TRUSTEE	4,235.00
SENESE JOHN G & ANNE M	6,806.80	SIEGEL RICHARD	1,093.40
SENNING CALVIN F TRUSTEE	3,576.65	SIEGLER HANSJORG & IRMGARD ELSE TRUSTEES	9,124.50
SERIGNESE NICHOLAS F & PAULA J TRUSTEES	5,606.37	SIMMONS CHARLES L & KAY HR	5,958.26
SERPA DEAN & IRENE	3,127.74	SIMMONS RICHARD J & MARGARET	2,642.64
SERREZE VICTOR C & GERALDINE C	2,380.84	SIMONS LEONARD M & SHEILA T	1,298.22
SESSLER STEPHEN M & ROBYN C	3,941.63	SINASKY ANDREW M & NANCY W	2,833.60
SEVERANCE MICHAEL & SANDRA	466.62	SINCLAIR SARA E & THOMAS J TRUSTEES	2,857.47
SEVERANCE MICHAEL O & SANDRA K	3,451.14	SINCLAIR THOMAS J & SARA E TRUSTEES	1,260.49
SHAFFER CHRISTOPHER & MOULTON BETTY	932.47	SINGER KATHLEEN M	5,664.12
SHAHIAN DOUGLAS & LISA	7,768.53	SINOTTE DANIEL A & THERESA K TRUSTEES	3,666.74
SHAKRA LAURI A	2,029.72	SIREEN GERALDINE F	1,597.75
SHANAHAN JANE TRUSTEE	4,425.96	SISTERS ON THE ROCKS LLC	4,522.21
SHANANAN JANE TROSTEE			
	98.56		5,895.89
SHANNON STEPHEN C & WINTERSON BARBARA J	1,364.44	SKYLINE DRIVE REALTY TRUST	4,312.77
SHAPPEE ARLENE B	2,425.50	SLAGER RANDY J & BAIRD SYBIL K	19,471.76
SHARKEY MARGUERITE A	2,465.54	SLOPER JILL & MARQUIS KRISTIE	12,681.90
SHARP THAD J & DANIELLE	1,986.60	SMALL HARRISON D	2,454.76
SHARPE TRACEY L	1,062.60	SMALL-WILLIAMSON PROPERTIES LLC	3,341.03
SHARRON SANDRA & JOSEPH A	3,422.65	SMALL-WILLIAMSON PROPERTIES LLC	3,145.45
SHAW ELIZABETH & DAVID W	5,854.31	SMATH LLC	1,044.89
SHAW FRANCES W	5,952.10	SMITH ANN T & PETER M TRUSTEES	4,284.28
SHAW KEITH S & SHARON L	4,211.13	SMITH COBY & JULIE ANNE	3,213.98
SHAWMUT WOODS HOMEOWNERS ASSOCIATION	112.42	SMITH DAVID L & VALERIE M	2,891.35
SHEA K P & MAGINNIS C R	2,467.08	SMITH DEXTER P & EDWIN B	148.61
SHEA MICHAEL ALLEN TRUSTEE	19,383.98	SMITH ERIC G & LYN A	1,662.43
SHEA ROBIN ANN TRUSTEE	1,843.38	SMITH ERIC G & LYN A	1,427.58
SHEEHAN RAYMOND T & JUDITH M	4,868.71	SMITH FREELAND D & JOANNE	3,255.56
SHELDON HARRY B JR & CLAIRE J	7,220.29	SMITH FREELAND DAVID & JOANNE	982.52
SHELLENE MICHAEL J & KATHLEEN G	1,983.52	SMITH FREELAND K & DRAKE AMY	1,936.55
SHEPARD LINDA E	4,596.90	SMITH HOWARD HEIRS	588.28
SHEPARD REBECCA B TRUSTEE	5,432.35	SMITH JEANETTE ELLARD & MARK	4,324.32
SHEPHERD HENRY H JR & JOYCE P	3,678.29	SMITH JENNIFER A & WALTER T	3,314.85
SHERMAN KINNEY PROPERTIES I LLC	3,947.02	SMITH JOHN GILPATRICK & BENJAMIN ETHAN	939.40
SHERMAN KINNEY PROPERTIES II LLC	11,744.81	SMITH MARY C	1,054.13
SHERMAN KINNEY PROPERTIES III LLC	13,338.71	SMITH PETER M	1,800.26
SHIBLE CHARLOTTE TRUSTEE	4,891.04	SMITH PETER M & NANCY A	5,424.65
SHIELDS LINDA C	5,743.43	SMITH PHILIP G & SHELAGH K TRUSTEES	5,893.58
SHIVEL GLEN L & JULIE A	3,872.33	SMITH RALPH G & MARY A	875.49
SHIVE GEENE & SOLE A	3,767.61	SMITH RICHARD L & PATRICIA T TRUSTEES	7,605.29
SHMALO A NATHAN REALTY LLC	4,331.25	SMITH ROBERT N & MARY LOU	3,962.42
SHMALO A NATHAN REALTY LLC		SMITH ROBERT N& MART LOU SMITH ROYAL S & ROSANNE L	
	4,159.54		1,476.09
SHMALO FAMILY LLC	7,296.52	SMITH SARAH E	3,796.10
SHMALO FAMILY LLC	4,388.23	SMITH SARAH E	1,121.12
SHMALO RAYMOND TRUSTEE	11,076.45	SMITH SCOTT STUART & ROYAL S	2,246.09
SHOOK BARBARA A	1,427.58	SMITH SHAWN S & DUNBAR ANN M	2,990.68
SHORE MARGARET K	5,563.25	SMITH STEVE & SHANNON	2,835.14
SHORE WILLIAM H & ROSEMARY JORDANO	12,181.40	SMITH VIRGINIA D	97.79
SHOREY WILLIAM A SR & JEAN L	1,488.41	SMITH WILLIAM HENRY & FREELAND K	984.83
SHORTHILL DAVID W & PATRICIA M	3,027.64	SMYTH WILLIAM ESQ TRUSTEE	65.45
SHOTWELL JENNIFER M	2,537.92	SNOW JILL K	84.70
SHUFFLEBURG DOROTHY	578.27	SNOW JOHN ROBERTS & JENNIFER J	3,826.13
SHULTZ DAVID S & ANN A TRUSTEES	5,232.92	SNOW MARETTA M	1,776.39
SHULTZ NICOLE S & CRAIG E	1,997.38	SODERLIND JAMIE L	1,721.72

SOLA DOROTHY E TRUSTEE	3,732.19	SPOTTISWOODE JOHN P	1,266.65
SOLARI JOHN TRUSTEE	7,097.86	SPOTTISWOODE JOHN P	2,513.28
SOLIMINI DAVID A JR & MARIA C	2,148.30	SPOTTISWOODE JOHN P	2,300.76
SOTIR THOMAS & BEVERLY IRREVOCABLE TRUST	6,596.59	SPRAGUE STEPHEN O & MARGARET M	3,414.95
SOUCY SUZANNE WILKINSON ET AL	4,909.52	SPRINGER LEIGHANNE R	1,647.80
SOULE BEVERLEY BAUM TRUSTEE	3,723.72	SPRUCE CALLI LLC	1,793.33
SOULE LAWRENCE C III	20,308.75	SQUIRES DALE	6,604.29
SOULE LAWRENCE C III & ANNA C	2,431.66	ST ANNS EPISCOPAL CHURCH	28,323.68
SOULE LAWRENCE C JR	2,431.00 47.74		
		ST GERMAIN CAROL A TRUSTEE	6,723.64
SOULE SHARON T & CHARLES	2,659.58	ST LAURENT RAY B & RHONDA J TRUSTEES	6,501.88
SOULE WALTER F	328.79	ST LAURENT RHONDA J & RAY B	1,375.22
SOULE WALTER F	3,592.05	STAFFORD FREDERICK T & CHARLENE J	4,698.54
SOUSA EDWARD M TRUSTEE	3,177.02	STANDISH JOHN L & CAROL C	871.64
SOUSA LORRAINE H	1,350.58	STANDISH JOHN L & CAROL C	339.57
SOUSA RONALD J & PATRICIA A	5,193.65	STAPLES PATRICIA T TRUSTEE	1,837.99
SOUSA WILLIAM R & ALETA L	2,251.48	STAPLES SCOTT A	1,311.31
SOUTH CHURCH HOUSING CORP	2,666.51	STAPLES SCOTT A & WENDY J	3,114.65
SOUTH COAST RADIOLOGY	88.17	STAPLETON DOROTHY W	18,943.54
SOUTH CONGREGATIONAL CHURCH	3,546.62	STAR PAUL H & LORRAINE B	2,534.84
SOUTH MAINE LLC	2,316.93	STARITA SHAWN P	2,029.72
SOUTHERN YORK PROPERTIES LLC	4,909.52	STARR BILL & CLARE I	6,461.07
SPANG DANIEL	2,219.91	STAVROS DINO G & MARILYN	2,752.75
SPANG DANIEL L	1,727.88	STEAD JOHN & ELAINE	2,448.60
SPANG DEIDRE J		STEDMAN RICHARD S & SUSAN J	2,440.00 5,733.42
	2,884.42		
SPANG DEIDRE J & PHILIP J III	1,892.66	STEDMAN SEAVEY	72.15
SPANG KATHLEEN	1,206.59	STEELE CAROL J	1,056.44
SPANG LOUISE DWIGHT	733.04	STEELE JAMES & SHERMAN HELEN TRSTEES	2,214.52
SPANG LOUISE DWIGHT	2,498.65	STEELE JAMES E II & LYNNE M	2,686.53
SPANG MARY	2,876.72	STEELE JAMES E II & SHERMAN HELEN TRSTEE	1,317.47
SPANG MICHAEL W & MARY	2,146.76	STEELE JAMES II & LYNNE	249.48
SPANG PHILIP J III	100.87	STEELE WILLIAM G JR	5,957.49
SPANG PHILIP J JR	69.30	STEIGER RICHARD T FAMILY IRR TRUST	4,600.75
SPANG PRISCILLA	18.63	STEITZ W SCOTT	4,567.64
SPANG PRISCILLA	2,976.05	STELTZER EDWARD L	3,069.99
SPANG PRISCILLA A	3,999.38	STELTZER GORDON L & JOHANNE C	1,655.50
SPANG TIMOTHY & LOUISE D	5,291.44	STELTZER GORDON L & JOHANNE C	3,606.68
SPANG TIMOTHY C	2,142.14	STELTZER GORDON L & JOHANNE C	1,988.91
SPAULDING EDWARD L JR & DINORAH	1,885.73	STELTZER JOHANNE C & GORDON L	3,163.93
SPAULDING EDWARD L JR & DINORAH	2,983.75	STEM TO STERN	19.48
SPEERS ELLIOTT C & ANNE W	5,896.66	STEPHENS BENJAMIN F III & ANITA G	2,936.78
SPENARD MICHAEL R & GLASER BRIAN S	3,191.65	STERLING KEVIN F & NANCY J TRUSTEES	1,298.22
SPENCER JULIA F	3,801.49	STERN ERNEST TRUSTEE	3,759.14
SPENCER MARY A	3,866.94	STEVE KINGSTON	18.63
	9,861.39	STEVENS MARGUERITE C	2,865.17
SPENCER NANCY C & RICHARD H JR	210.21	STEVENS TERRI G	2,671.13
SPENCER NANCY C & RICHARD H JR	4,375.91	STEVENS TERRI G	90.09
SPENCER RICHARD H & NANCY C	3,047.66	STEWART CATHLEEN W	5,892.81
SPENLINHAUER JOHN E III & PAULA	7,807.80	STEWART CRAIG P	1,447.60
SPENLINHAUER STEPHEN P & ALICIA F	28,025.69	STEWART HELEN F & EDWARD J III	16,272.41
SPILLANE RICHARD J & CHRISTINE E	20,143.20	STEWART JENIFER J & CHARLES EVAN	3,333.33
SPITA JOHN E	3,052.28	STIEVATER DAVID N & KATHERINE V	2,478.63
SPOTTISWOODE JOHN	2,178.33	STIMPSON ANNA MARI & ROBERT L	2,033.57
SPOTTISWOODE JOHN P	3,085.39	STIMPSON DANIEL L & VIRGINIA W	4,298.91
SPOTTISWOODE JOHN P	3,834.60	STINSON DOROTHY B LIFE ESTATE	1,618.54
SPOTTISWOODE JOHN P	2,575.65	STOCKMAN JAMES & CORNELIA	2,390.08
SPOTTISWOODE JOHN P	999.46	STOCKWELL RICHARD S & ELIZABETH	1,593.90
SPOTTISWOODE JOHN P	1,124.20	STOCKWELL RICHARD S & ELIZABETH L	18,923.52
	, <b></b>		-,-= <b>3.0</b>

STOCKWELL RICHARD S & ELIZABETH L	6,523.44	SZUCH RICHARD C & COLLEEN D	5,452.37
STOHLMAN MARTHA L & SUZANNE K	6,382.53	TACY BETTY ANN	3,110.03
STONE HOME ESTATE JEWELERS	41.66	TAGGART GREGORY A & MICHELLE M	4,636.17
STONE JOHN H & MARTHA N TRUSTEES	2,342.34	TAHAN BONNIE A	1,085.70
STONE ROBERTA S & WILLIE	1,383.69	TAHAN MICHAEL A & BONNIE A	5,154.38
STONEHOUSE LLC	33,084.59	TAHAN MICHAEL A & BONNIE A	5,301.45
STOREY R LOUISE & RUSSELL G	3,380.30	TALMAGE ARCHIBALD A III	3,527.37
STOREY TOY	1,885.73	TALMAGE PETER G	1,841.84
STORNELLI MARK F & SUSAN J	4,818.66	TALMAGE PETER G	1,212.75
STRACHAN FAMILY LIMITED PARTNERSHIP	3,468.08	TANG GREGORY	4,729.34
STRACHAN FAMILY LIMITED PARTNERSHIP	4,916.45	TANNER PETER H & JOANNE D TRUSTEES	14,968.03
STRACHAN FAMILY LIMITED PARTNERSHIP	253.33	TAPPLY ETHEL M	1,659.35
STRACK BRIAN	2,708.09	TARDIFF JAMES	9,442.51
STRATER HARRIET HARDING	2,450.14	TATMAN DENNIS L & JANICE M TRUSTEES	726.11
STRAUB CHARLES W JR & CAROL J		TAYLOR BRIAN W & REYNOLDS PATRICIA	12,371.59
	1,968.89		-
STRAUSS JILL A & GLYNN F VALERIE	3,075.38	TAYLOR COLLETTE J	4,605.37
STRICKLAND HELOISE L & PETER N	1,792.56	TAYLOR COLLETTE J	220.99
STROHM MARY BANKS & FRANK A TRUSTEES	7,134.05	TAYLOR DEAN M & SUZAN M	1,640.10
STRONCK REBECCA E TRUSTEE	2,733.50	TAYLOR JOHN C & GINA S	1,928.08
STRONG FEDERIC B	1,823.36	TAYLOR JONATHAN & ARMSTRONG CAROLINE	1,717.87
STRYKOWSKI FRANCES E TRUSTEE	4,074.84	TAYLOR JONATHAN J & SAN JUANITA	3,396.47
STUART ROBERT L JR & CHRISTINE G	1,347.50	TCF EQUIPMENT FINANCE INC	622.08
STUDLEY MICHAEL J	3,545.08	TEDESCO ANTHONY & SINCLAIR AMY TRUSTEES	3,116.96
SUBILIA LINDA H	6,046.04	TEDESCO JOHN A	1,326.71
SUDALTER FAMILY COMPANY LLC	1,223.53	TEELE WOODMAN F & BARBARA	2,872.10
SUDALTER FAMILY COMPANY LLC	5,012.70	TELLO JOHN L & JANE R	1,819.51
SUDORA TODD & MATERA DAWN	2,783.55	TEMKIN MARINA G	2,328.48
SULLIVAN ANN F	2,180.64	TENNEY DAVID	2,946.02
SULLIVAN ANNE & JACKSON ELIZABETH	1,757.14	TENNEY DAVID B & CATHERINE S	2,593.36
SULLIVAN BRIAN J & ANNE K	2,232.23	TERRAPIN LANDSCAPING	168.71
SULLIVAN CHARLES W & JUDITH	5,687.22	TERRY MARK H & FRANCES K	1,873.41
SULLIVAN CHARLES W & JUDITH	2,089.78	TEUFEL SEVERIN & MIRIAM ANN	3,444.21
SULLIVAN JAMES & LINDA	4,177.25	THAYER DENNIS R & DIANE H	2,849.00
SULLIVAN JANE E	1,847.23	THAYER JENNIFER E	8,855.77
SULLIVAN JEANNE C & HANLON SUSAN E	2,345.42	THELIN VINCENT J & SUSAN E	3,466.54
SULLIVAN JOANNE M	3,234.77	THEMENS PIERRE-ANDRE & PERUSSE JOHANNE	9,455.6
	,		-
SULLIVAN KEVIN J	2,676.52	THEODOSIOU NICOLETA TRUSTEE	9,607.29
SULLIVAN MARGUERITE C	897.82		2,785.09
SULLIVAN MARK J & LINDA L	4,357.43	THIBODEAU MAXINE & OMER	5,368.44
SULLIVAN MICHAEL P & CHRISTINE E	4,882.57	THIBODEAU ROBERT	79.31
SULLIVAN ROBERT & LESLIE	4,008.62	THOMAS GORDON A & DEBORAH A	2,927.54
SULLIVAN ROBERT F & MARGUERITE C	2,448.60	THOMAS RANDOLPH & SHANNON	1,732.50
SURHOFF KAREN E & KENNEDY CHARLES R	1,866.48	THOMPSON ANDREW & VERBENA	3.85
SURRETT HOWARD L JR TRUSTEE	3,023.79	THOMPSON BENJAMIN S & MACDOUGALL REBECCA	8,669.43
SURRETT JANET M TRUSTEE	7,052.43	THOMPSON DAVID M & LISA C	2,317.70
SUSQUEHANNA COMMERCIAL FINANCE	542.31	THOMPSON DONNA B TRUSTEE	12,780.46
SUTTER DAVID LORD & COPE JOAN	6,383.30	THOMPSON HARRY A III & PREVITI JILL M	4,939.55
SUTTON MARK S	2,983.75	THOMPSON JOHN W & TERI L	6,165.39
SVANOE WILLARD H & JOAN DARLING	9,383.99	THOMPSON KATHRYN H	2,804.34
SWANSON FRED C & NOREEN T	1,588.51	THOMPSON PAGE H & HEATHER M	13,621.30
SWANTON CHRISTINE E & BRUCE D	6,498.80	THOMPSON PAMELA	2,020.48
SWAROVSKI NORTH AMERICA LTD	35.65	THOMPSON PAUL D & ANNE MARIE	1,387.54
SWEETLAND DAVID R & JOYANNE S REV TRUST	2,585.66	THOMPSON RANDY L TRUSTEE	944.02
SWENNES PATRICIA A	4,628.47	THOMPSON RICHARD & SARAH	4,844.84
SWIFT WALTERS TERRALYNN TRUSTEE	14,948.78	THOMPSON SHERMAN & GLYNNIS	4,003.23
SWORDS CANDACE E	8,296.75	THORNTON CAMERON M	22,687.28
SZOSTOWSKI DAVID J & SHELIA L	4,948.02	THORNTON LYNDA J	1,557.71
	.,0 10.02		.,

THREE DORIES LLC	8.47	TSFP A MAINE GENERAL PARTNERSHIP	2,003.54
THREE DYKE ROAD LIMITED PARTNERSHIP	3,344.88	TSFP A MAINE GENERAL PARTNERSHIP	1,202.74
THRONE STOE CORPORATION	3,004.54	TULLER DEBORAH J	3,455.76
TIDEMARK CORPORATION	130.44	TULLER DEBORAH J	705.32
TIDEMARK CORPORATION	3,780.70	TULLER MARK & KEYBANK NATIONAL TRUSTEES	17,783.15
TIDEMARK CORPORATION	15,810.41	TURBATS CREEK LLC	5,499.34
TIDES BEACH CLUB LLC	1,052.59	TURBATS CREEK PRESERVATION LLC	1,327.48
TIDES BEACH CLUB LLC	18,499.25	TURNER HERMAN E JR & GIRROIR DAWN	1,906.52
TIDES BEACH CLUB LLC	4,788.40	TURNER MARK R & JULIE M	3,796.10
TIDEWATER COTTAGE LLC	2,322.32	TURNER STEVEN & HANLON MARYJANE	5,485.48
TIERNEY KIMBERLY & KEVIN	3,921.61	TUTHILL GREGORY W & TRACEY W	2,496.34
TIGERELEVEN LLC	14,131.04	TWENTY OAK STREET LLC	6,682.06
TILLOTSON DEBRA J	4,656.96	TWITCHELL WENDY E	1,539.23
TILNEY KATHERINE R	3,870.02	TYLER JOAN A	19,199.18
TILNEY PETER VR	7,948.71	TYLER TROY	3,577.42
TILNET PETER VR & KATHERINE R		TYNIK JOSEPH J & SANDRA L	
	2,208.36		2,076.69
	12,959.10	TYZIK NINA E	5,240.62
	3,043.04	UMANZIO ROY D	5,443.90
TIME WARNER CABLE INTERNET LLC	349.81	UPTON SHIRLEY	1,446.06
TIME WARNER CABLE NORTHEAST LL	7,820.66	URIARTE MARCIA C	4,981.90
TIMEPAYMENT CORP	21.33	VALADE DAVID S	5,945.94
TIMPERIO NICHOLAS & ROBIN M	6,757.52	VALESKA FAMILY TRUST	12,224.52
TINA LLC	4,772.46	VALLS NICHOLAS	3,735.27
TITO GARY & RUBERO DEBORAH T TRUSTEES	14,116.41	VAN BENTHUYSEN WILLIAM & MAUREEN	2,796.64
TITO LISA	3,140.06	VAN MEER THOMAS J	8,028.79
TJP LLC	4,707.78	VAN VEEN FREDERICK T & JULIA	6,839.91
TODHUNTER STEPHEN J & JULIA L	4,467.54	VAN VEEN FREDERICK T & JULIA F	415.03
TOM EDWARD & JANE	1,970.43	VANDERPOOL JOHN J & MEGHAN S	1,064.91
TOMPKINS BARBARA B TRUSTEE	2,696.54	VANDERVOORN CORNELIUS J ET AL TRUSTEES	12,196.80
TONELLO EDWARD	159.39	VANSONS INCORPORATED	4,283.51
TONNESON H RICHARD & EVELYN	5,094.32	VANSONS INCORPORATED	5,473.16
TOPPING JOHN D	606.76	VARZAKIS JAMES G & ROY RENELLE M	1,908.06
TOTH CHRISTOPHER A	2,755.06	VASENKA JAMES P & GWENDOLYN D	2,390.85
TOWNE GERDA	25.72	VASTARDIS PAULINE L	3,045.35
TOWNE HELEN M ESTATE	435.05	VEILLET MARC & CORELLO JUDY TRUSTEES	4,821.74
TOWNE HELEN M ESTATE	550.55	VELJI MICHAEL & CAROLYN	5,925.15
TRACY ANN M	2,567.95	VELJI REALTY LLC	4,383.61
TRACY LAURENCE W JR & JOANNE E	2,000.46	VENNELL LAWRENCE M & BARBARA	1,656.27
TRAVERSO ANTHONY P & MARY	167.09	VERIZON WIRELESS	99.25
TRAYNHAM BROOKE	2,867.48	VERROUST DORINDA TRUSTEE	4,028.64
TREETOPS LLC	2,807.40 5,845.84	VESTA TRUST	1,852.62
TRENCHARD WEBSTER T & MICHELE A		VETRANO JOHN & PATRICIA	
	2,923.69		3,795.33
	3,268.65		1,136.52
TRIMPER DANIEL IV & JANET H TRUSTEES	3,288.67		6,042.19
	2,267.65		2,356.97
TROIANO JEFFREY S & ABBY J	4,901.05	VIEHMANN ANTHONY G & NANCY H	7,654.57
TROOST DAAN & MORVEN N	4,210.36	VIEHMANN DANIEL C & MELISSA J	1,386.77
TROPEANO CRYSTAL D	2,521.75	VIEHMANN DANIEL C & MELISSA J	1,814.12
TRUDO DONNA M & FREDERICK G TRUSTEES	2,681.14	VINAGRO JOHN V & EDNA M	4,908.75
TRUDO FREDERICK G & DONNA M TRUSTEES	7,252.63	VIOLA JAMES & JENNIFER	4,599.21
TRUDO FREDERICK G & DONNA M TRUSTEES	3,313.31	VIOLETTE THERESA C	723.03
TRUDO JONATHAN T & KAREN L	3,089.24	VISSER JORDI C & ANDREA C	9,972.27
TRUESDALE CLAUDIA D & KEITH L TRUSTEES	1,528.45	VITALI LOUIS	12,771.22
TRUHAN ANDREW P	4,500.65	VITALI LOUIS	3,285.59
TRUMAN THOMAS D & JEANNE L	1,685.53	VORCE MARIANA FAMILTY REALTY TRUST	5,833.52
TRYON NORA H & RICHARD D	2,339.26	W 131 KINGS HIGHWAY LLC	6,216.21
TSFP A MAINE GENERAL PARTNERSHIP	7,994.91	WABASHA LEASING LLC	121.51

WADE WILLIAM A & ROSALIND E	2,498.65	WEBSTER PATRICIA J TRUSTEE	7,283.43
WAGNER KAREN L ET AL	1,001.77	WEED CANDEE I	1,909.60
WAGOR DAVID & MARGARET	1,935.78	WEED CANDEE I & KEADY GRAY MICHAEL	7,722.33
WAHTERA FREDERICK G & CAROLYN L	3,420.34	WEED GARY & KATHERINE B	2,634.17
WAHWA FAMILY LIMITED PARTNERSHIP	1,029.49	WEIDNER CYNTHIA L	5,233.69
WAHWA FAMILY LIMITED PARTNERSHIP	9,146.06	WEINTRAUB JEROME CHARLES & FLORENCE	10,517.43
WAHWA FAMILY LIMITED PARTNERSHIP	9,199.96	WEIS JEREMY A & PERKINS CRAIG L	3,507.35
WAINMAN PAUL R & HELEN J	7,817.81	WELLES EDWARD O & KAREN E	2,121.35
WAITT ALBERT R III & KIMBERLY CANTARA	2,415.49	WELLESLEY GROUP LLC	2,769.69
WAKELAND PAUL RICHARD	1,767.92	WELLESLEY GROUP LLC	719.95
WALCZYK SANDRA L	4,536.84	WELLESLEY GROUP LLC	10,536.68
WALKER 1802 HOUSE PROPERTY LLC	10,296.44	WENDLE JANET L	2,838.99
WALKER CLAUDIA B & SCOTT D TRUSTEES	2,335.41	WENTWORTH MARSHALL & SARAH H	2,959.11
WALKER JOHN C & KATHLEEN	4,178.79	WENTWORTH-BENNETT TERRI L & MICHAEL A	3,954.72
WALKER JOHN W JR & KAREN L	1,798.72	WE'RE HERE LLC	2,827.44
WALKER MICHAEL J & LESLIE A	3,090.01	WEST ANGELA M & PERFECT DAVID W	1,028.72
WALKER TERI	132.75	WEST CHRISTOPHER SJ & JENNIFER M	4,561.48
WALKERS POINT FAMILY LIMITED PARTNERSHIP	65,192.82	WEST SHEILA A	1,075.69
WALKERS POINT FAMILY LIMITED PARTNERSHIP	23,986.27	WEST SUSAN E & RICHARD	3,412.64
WALKERS POINT FAMILY LMTD PARTNERSHIP	12,564.86	WESTER ROBERT H & DENISE TRUSTEES	3,126.20
WALL ROBERT C & LINDA L	2,319.24	WESTERLY TRUST	12,346.95
WALLACE BRIAN J	1,412.95	WESTON D MICHAEL & JANET R TRUSTEES	9,648.87
WALSH EDWARD M	516.67	WEYL THOMAS J III & PAMELA C	12,333.86
WALSH JOHN T & MADELEINE R	1,796.41	WHALEN JOHN F & CHRISTIN H	3,419.57
WALSH KATHLEEN H & THOMAS A TRUSTEES	13,450.36	WHALEN JOHN F & CHRISTIN H	4,100.25
WALSH NANCY G	1,864.17	WHALEN JOHN F JR & CHRISTIN H	2,631.86
WALSH ROBERT L & VIRLINDA G TRUSTEES	3,664.43	WHALON ROSALIND W & PETER G	7,248.78
WALSH WILLIAM R & CAROL E	2,444.75	WHETSELL M HEYWARD JR & SHERRILL A	3,607.45
WALTERS-SWIFT TERRALYNN & KATRINA	3,175.48	WHITE BLAINE C	1,509.97
WALTON MARK A & HAGEMAN MARY S	4,594.59	WHITE CAP PROPERTIES LLC	13,262.48
WALTON MARK A & TIAGEMAN MART S WALTON RODNEY JR & SHELLY B	4,594.59	WHITE EDGAR D & HELEN J	1,600.06
	1,686.30	WHITE JAMES E TRUSTEE	1,610.84
WARD JOSEPH L & LEIGH ANNE	2,798.95	WHITE JEANETTE L PERSONAL RESIDENCE TRST	6,368.67
WARD LINDA E & PRICE STEVEN R	2,579.50	WHITE LEE & MARY	32.49
WARGA JAMES L TRUSTEE	2,102.10	WHITE LLC	20,550.53
WARLICK MARY CAHILL TRUSTEE	6,253.17	WHITE PETER P	7,626.85
WARNER JENNIE & DOW LEWIS A	825.44	WHITE PRISCILLA K	10,669.89
WARREN PETER & GRETCHEN	8,253.63	WHITEHEAD AUDREY G RESIDENCE TRUST	4,644.64
WASHINGTON SQUARE LLC	13,184.71	WHITEHOUSE ELEANOR S	3,160.85
WASKIEWICZ ROBERT J	2,788.17	WHITNEY SUSAN EMMONS	3,088.47
WASKIEWICZ ROBERT J TRUSTEE	4,723.18	WHITTAKER LEIGH & DILLON BRIAN	2,330.79
WASSELL ELIZABETH S TRUSTEE	2,339.26	WHITTAKER MARC & SARAH	2,297.68
WASSERMAN PETER & JENNIFER TRUSTEES	13,552.77	WHITTEMORE CHARLES R & KRISTINE S	7,420.49
WATERHOUSE MICHAEL S & COLLEEN P	1,543.08	WHITTEMORE-BARCLAY SUZANNE	19,092.15
WATERMAN JANET	2,686.53	WHITWORTH PAUL R JR & LUDDY JOYCE W	8,809.57
WATERS MARGUERITE J TRUSTEE	2,493.26	WIELINSKI THOMAS J & SUSAN	1,235.85
WATERSIDE REALTY LLC	8,106.56	WIELINSKI THOMAS J TRUSTEE	796.18
WATERSIDE REALTY LLC	237.55	WIEWEL MICHAEL & SUSAN	3,345.65
WATNICK DAVID M & ADELINE	2,058.21	WILCOX IRVING S & JUDITH A TRUSTEES	3,188.57
WATSON CHARLES W & MARION	1,966.58	WILCOX TED & DAVIS IVORY	102.41
WATSON ROBERT C III & ANNE S	2,891.35	WILCOX VICKIE E	2,145.22
WATSON THOMAS C & MCCARTHY JOAN A	2,835.91	WILD HORSE TAVERN LLC	6,004.46
WAUGH HARVEY J & MARGARET C	4,897.97	WILDES BROS JAMES ET AL	214.83
WARGHTHARVETT & MARGARET C WEBB JAMES S & PAULA	4,897.97 9,707.39	WILDES CHARLES L	993.30
WEBSTER ELIZA M TRUSTEE	9,707.39 9,976.12	WILDES CHARLES L WILDES CHARLES L SR ET AL	993.30 662.97
WEBSTER ERNA I & LOGOVSKY ESTHER R	1,536.92	WILDES CHARLES L SR ET AL	553.63
WEBSTER PATRICIA J TRUSTEE	216.37	WILDES CHARLES L SR ET AL	84.70

	0 404 00		0 107 01
WILDES CLENDA	2,101.33	WORTHLEY HAROLD FIELD & BARBARA LOUISE	3,197.81
WILDES GREGORY GORDON	2,247.63	WORTHLEY KELVIN	68.53
WILDES HELEN W	1,499.19	WORTHLEY KELVIN	4,210.36
WILDES HOWARD G & S PATRICIA	2,386.23	WORTHLEY KELVIN A	1,776.39
WILDES PETER H	1,131.13	WORTHLEY KELVIN A & DIANA M	4,623.08
WILDES PETER H TRUSTEE	741.51	WORTHLEY KELVIN A & DIANA M ET AL	80.85
WILDES ROSLYN R TRUSTEE	1,725.57	WORTHLEY ROBERT A & EILEEN	4,935.70
WILDES SUSAN I	1,880.34	WORTHLEY ROBERT A & EILEEN M	4,220.37
WILDES SUZANNE I & PETER H	1,673.98	WOSTBROCK STEVEN F & HEIDI S	2,993.76
WILDES THOMAS E TRUSTEE	3,180.87	WOTHERSPOON GILLIAN G	100.10
WILDES WILLIAM F & JANET	1,582.35	WOTHERSPOON GILLIAN G	2,111.34
WILDES WILLIAM T & NANCY M	6,779.08	WOZNY MARK	1,635.48
WILDWOOD ROAD 15 K-PORT ME INC	4,489.10	WRIGHT DAVID H JR & ANNALEE P	5,637.17
WILEY BRUCE E & CAROLYN B TRUSTEES	1,903.44	WRIGHT EDWARD & BARBARA	4,075.61
WILLINSON MARY ANN	1,676.29	WRIGHT EDWARD & DARDARA WRIGHT EMILY	3,054.59
WILLARD ELLEN DEMPSEY		WRIGHT FAMILY PROPERTY LP	
	3,917.76		8,120.42
	2,959.88		1,472.24
WILLEY THOMAS A & VIOLET	881.65	WRIGHT ROBERT W & JACALYN M	2,119.04
WILLIAMS HOLLY H	1,352.12	WRIGLEY D ALAN JR	2,043.58
WILLIAMS LELA I	3,486.56	WULF MARCUS C & WULF JOAN TRUSTEES	1,423.73
WILLIAMS LELA I	38.50	WYMAN ARTHUR H & ROSE MARY	3,259.41
WILLIAMS SHELLY L	1,496.88	WYMAN ERIC W & DIANE L	582.12
WILLIAMSON ROBERT S	10,682.21	WYMAN JASON E & ELISE A	2,630.32
WILLS RICHARD T JR & ROSE A	1,619.31	WYMAN PRISCILLA C & ROSS	402.71
WILSON ANGUS L & STEPHEN C TRUSTEES	70.84	WYMAN PRISCILLA C & ROSS	6,409.48
WILSON ANGUS L & STEPHEN C TRUSTEES	4,056.36	WYMAN REGINA R	564.41
WILSON ARLINE E	3,387.23	WYMAN ROSS G & PRISCILLA	2,866.71
WILSON KINDER H L	2,435.51	WYSOCKI BENJAMIN S & KIM S	3,775.31
WILSON NEVILLE & RETA	4,024.02	YANKOWSKI GEORGE E JR & JANICE G	3,802.26
WILSON RETA & CAMERON	2,066.68	YANKOWY WENDY S	2,049.74
WILSON SUZANNE M TRUSTEE	6,540.38	YATES SARAH CS	1,572.34
WILTSHIRE DANIEL MORGAN	2,216.06	YEAGER RICHARD A TRUSTEE	9,104.48
WINSTANLEY ADAM D	11,751.74	YORK RUTH F	2,524.83
WINSTANLEY BARBARA A	12,480.16	YORKE MAX LLC	1,402.17
WINSTANLEY MELISSA F	13,643.63	YOUNG DAVID K & GILBERT MARY BETH	5,012.70
	2,403.94		
WIRTES REBECCA & DANIEL E JR	,	YOUNG HERBERT L & POWERS JAMES M TRUSTEE	4,205.74
WISHBONE ENTERPRISES LLC	431.05	YOUNG HOWARD G & RACHEL L	805.42
WISHBONE ENTERPRISES LLC	6,628.93	YOUNG PHILLIP O & MARGARET	2,757.37
WITEK JAMES & PETEGROW MARK DALE	988.68	YOUNG RALPH E	2,127.51
WITHINGTON CHARLES & LAURIE	4,402.09	YOUNG SARA	1,896.51
WITTNER DEREK A & KATHRYN J	4,107.95	ZACKS GORDON B TRUSTEE	18,643.24
WOLF JANET L & J R	2,609.53	ZAGAJA RONALD E & SALLY S TRUSTEES	1,784.86
WOLFF BERND D & AMY K	2,169.09	ZAGOREN BETH G	12,555.62
WOLFF HANSDIETER & RUTH	2,052.82	ZAMOR LEE J	293.37
WOLFF SUSANNE & JENNI JOHN J	2,262.26	ZARRELLA JOHN A & WENDY B	4,030.18
WOLOSKO MARK A	1,918.07	ZECCO ROBERT P & PAULA M	1,489.18
WONDERFUL CORP	3,056.13	ZEDDIS ANNE D TRUSTEES	1,689.38
WONG SAMUEL S & CONSTANCE B	2,596.44	ZEINER CHARLES	1,516.90
WOOD DEBRA JEAN	6,826.82	ZEINER CHARLES F	1,864.94
WOOD DOUGLAS L & JANET F	6,547.31	ZEITNER JOHN N & THERESA M ET AL	2,607.22
WOOD DOUGLAS L & JANET F	1.54	ZENO DEBORAH Y & THOMAS J	5,748.05
WOODARD HUBERT C H & EDITH C TRUSTEES	2,604.14	ZILARO SUSAN M	8,823.43
WOODMAN KRISTEN PREBLE & RICHARD W	3,371.83	ZIMMERMAN ANDREW & MAURA	12,893.65
WOODMAN MARY F & ROBERT B	4,082.54	ZIMMERMAN STANLEY E JR ET AL	4,897.20
WOODMAN RICHARD & KRISTEN	1,723.26	ZIMMERMAN STANLEY E JR TRUSTEE	17,281.88
WOODMAN WILLIAM K	2,616.46	ZIMMERMANN JOHN D	2,323.09
WOOLFOLK CLAIRE	1,425.27	ZIMMERMANN JOHN D TRUSTEE	1,540.00
	1,720.21		1,040.00

ZORY STANLEY & HELLER MARGARET A ZUICHES JAMES D & DIGNAN DANIELLE TRUSTE	1,493.03 12,131.35	OWR LLC OWR LLC OWR LLC	13,484.24 966.35 984.83
2016 UNPAID REAL ESTATE TAXES		PERSSON RUTH C PLAISTED SCOTT L	2,767.38 2,080.54
	1 206 00	PRENDERGAST MICHAEL D PRENDERGAST MICHAEL D JR & KATHRYN L	1,044.89
BERGERON PAUL & FAYE BEVERIDGE ARNOLD H & KATHRYN G	1,306.92 2,169.86	RADHAM PARK PROPERTIES LIMITED	2,648.03 9.47
BICKFORD WADE E & TAMMY L	716.16	RAHIM JOYCE L	572.88
BODWELL VERNE E JR	1,428.35	RAYMOND BRYAN	1,802.57
BREMSER PAULINE A	672.21	RHUMB LINE MOTOR LODGE INN	10,184.63
BROOKS DONALD W & GLENNIS	1,400.63	ROBERTSON JOHN F & TREUBIG ELLEN JANE	406.02
BROWN RAY T & MCGRATH-BROWN MARIE	1,533.68	SEAPORT DEVELOPMENT GROUP LLC	3,022.09
CDMK LLC	201.97	SEAVEY ANN	1,909.6
CDMK LLC	949.25	SNOW MARETTA M	861.85
CDMK LLC	64.14	SOULE SHARON T & CHARLES	2,659.58
CHAMBERLAIN LEWIS	553.63	SPANG KATHLEEN	1,206.59
	3,776.08	SPENCER MARY A	3,866.94
COWLES HAROLD & BROWN KIM TRUSTEES COWLES HAROLD & BROWN KIM TRUSTEES	1,049.35	SPOTTISWOODE JOHN P	1,266.65
COVLES HAROLD & BROWN KIM TRUSTEES COYLE LAWRENCE T & ROSE M	973.51	STAPLES SCOTT A STIMPSON DANIEL L & VIRGINIA W	1,311.31
CURTIS KYMARA M	2,176.02 5,973.66	STRATER HARRIET HARDING	4,298.91 2,450.14
DAVIS STEPHEN	736.12	TITO LISA	2,450.14
DAY MICHAEL M	1,446.83	TOPPING JOHN D	606.76
DAY MICHAEL M & PHILLIPS-DAY CHERYL A	932.47	TOWNE HELEN M ESTATE	435.05
DEMARRE JAMES P & CHERYL B	4,224.22	TOWNE HELEN M ESTATE	550.55
DOHERTY LEITH C & SCOTT C	518.21	VESTA TRUST	15.44
DREW LAWRENCE D & KATHLEEN	994.84	WALLACE BRIAN J	717.02
FEDERAL HOME LOAN MORTAGE CORP	1,167.29	WEED GARY & KATHERINE B	2,634.17
FRANCOEUR ROBERT E & DOLORES A	2,162.93	WILLIAMS HOLLY H	1,352.12
FRAWLEY ANDREW & JULIANNE	7,861.20	WILTSHIRE DANIEL MORGAN	2,216.06
GILMAN DAVID D & GAIL E TRUSTEES	13,008.12	WYSOCKI BENJAMIN S & KIM S	3,775.31
GOODWIN KAREN A	2,099.79		
GOOSE ROCKS AT KENNEBUNKPORT LLC	1,489.18		
GUNTHER LISA C	1,931.93		
HARGREAVES KIP	1,154.46		
	1.13		
HAYES SHARON K & PAUL J TRUSTEES	9.47	2016 UNPAID PERSONAL PROPERTY TAXES	
HOWELL ERIK M JOHNSON KATHERINE R	2,879.80		146 76
JONES KATHERINE E TRUSTEE	9.47 3,548.10	AT&T MOBILITY LLC BANDALOOP	146.76 674.21
KING BRUCE E	2,222.22	BRIAN & LEE GENTILE	0/4.21
KING FREDRICK P JR	4,239.62	CAPE ARUNDEL GOLF CLUB	1,619.60
KRATOVIL ROSE	1,426.04	CAPE ARUNDEL GOLF CLUB	93.98
LAKE BROOK CO	1,572.95	COSTELLO NICHOLAS C	170.48
LAKE BROOK CO	288.59	KPT MARINE LLC	0.20
LAMONTAGNE JAMIE LYNN & CORY	10.71	KVAKA MARY BETH	8.39
MARKOWITZ DAVID	5,438.51	LEWIS SCOTT	78.08
MATTHEWS STEPHEN J	1,754.29	MARTIN LISA P	116.79
MCCONNELL HELEN GLEN TRUSTEE	256.00	MATTHEWS STEPHEN J	30.51
MEADOW GLEN LLC	3,939.32	MEADOW GLEN LLC	29.72
MOLINARI DEBORAH E	2,306.15	OLD SALT PANTRY & GIFTS	24.26
NEATHERY ELIZABETH M	2,188.46	OWRLLC	414.65
NOBLE SANDRA E	2,874.41	ROMA PIZZA	7.70
OBERT RICHARD J & SANDRA A TRUSTEES	1,421.42		0.88
O'NEILL GARY MICHAEL & FRAZEE CYNTHIA HO O'REILLY ROBERT J	256.89 619.85	SWAROVSKI NORTH AMERICA LTD WATERSIDE REALTY LLC	0.17 0.23
	019.00		0.23

#### 2015 UNPAID REAL ESTATE TAXES

BEVERIDGE ARNOLD H & KATHRYN G BICKFORD WADE E & TAMMY L BODWELL VERNE E JR BREMSER PAULINE A BROOKS DONALD W & GLENNIS CHAMBERLAIN LEWIS COYLE LAWRENCE T & ROSE M CURTIS KYMARA M DAVIS STEPHEN DEMARRE JAMES P & CHERYL B DOHERTY LEITH C & SCOTT C DREW LAWRENCE D & KATHLEEN GOODWIN KAREN A KING FREDRICK P JR LAFORTUNE ANN T MOLINARI DEBORAH E NOBLE SANDRA E OBERT RICHARD J & SANDRA A TRUSTEES OWR LLC OWR LLC PERSSON RUTH C PLAISTED SCOTT L PRENDERGAST MICHAEL D JR & KATHRYN L SEAVEY ANN SPANG KATHLEEN SPENCER MARY A SPOTTISWOODE JOHN P TITO LISA TOWNE HELEN M ESTATE TOWNE HELEN M ESTATE	2,150.13 773.68 15.44 666.10 1,387.90 548.60 1,690.12 5,919.35 729.43 4,185.82 513.50 985.80 2,080.70 4,201.08 1,952.12 2,285.19 1,043.53 1,405.83 957.57 975.88 29.73 1,285.67 1,035.39 1,642.16 1,892.24 1,195.62 3,810.13 19.97 3,111.51 26.19 33.07
TOWNE HELEN M ESTATE	26.19
TOWNE HELEN M ESTATE	33.07
WEED GARY & KATHERINE B	2,610.22
WILLIAMS HOLLY H	1,339.83
WILTSHIRE DANIEL MORGAN	2,195.91

#### 2015 UNPAID PERSONAL PROPERTY TAXES

AT&T MOBILITY LLC	21.46
BRANDYS WAYFARER RESTAURANT	77.37
COSTELLO NICHOLAS C	84.46
CURTIS KYMARA M	28.92
KVAKA MARY BETH	9.46
LAFORTUNE ANN T	29.45
LANIGAN JENNIFER	10.79
OLD SALT PANTRY & GIFTS	24.03
SPANG KATHLEEN	420.41

# The lists contain unpaid balances as of June 30, 2016.

# Unpaid tax amounts listed above do not include interest.

ABATEMENTS AND SUPPLEMENTS GRANTED IN 2016			
Property Owner	MBL	Reason Abated	Amount
Marie, DeeAnne	22-9-17	Bldg value & ROW	\$280.28
Johnston, Heidi and Wendy	9-4-82	Bldg value /sq. ft. adjusted	\$357.70
Freed, Traci and Corbett, Mark	9-4-22	Bldg value	\$96.88
Total Abatement Amou	nt	-	\$734.86
Total Supplemented An	nount		\$0.00

## TOWN OF KENNEBUNKPORT 2017-2018 RECYCLING CALENDAR Recycling Days (circled)

99

JUNE           Su Mo Tu We Th Fr Sa           1         2           4         5         6           7         8         9           11         12         13           14         15         16           18         19         20         21	JULY Su Mo Tu We Th Fr Sa 2 3 4 5 6 7 8 9 10 11 12 13 14 15 16 17 18 19 20 21 22	AUGUST Su Mo Tu We Th Fr Sa (1) 2 (3) (4) (5) 6 7 8 9 10 11 (12) 13 14 (15) 16 (17) (18) (19) 20 21 22 23 24 25 (26)
25 26 27 28 29 30 <u>SEPTEMBER</u>	16       17       13       19       29       21       22         23       24       25       26       27       28       29         30       31	20 21 22 23 24 23 20 27 28 29 30 31 <u>NOVEMBER</u>
Su Mo Tu We Th Fr Sa       1       2         3       4       5       6       7       8       9         10       11       12       13       14       15       16         17       18       19       20       21       22       23         24       25       26       27       28       29       30	Su Mo Tu We Th Fr Sa         1       2       3       4       5       6       7         8       9       10       11       12       13       14         15       16       17       18       19       20       21         22       23       24       25       26       27       28         29       30       31	Su Mo Tu We Th Fr Sa1234567891012131415161718192021222324252627282930
DECEMBER	<u>JANUARY</u>	<u>FEBRUARY</u>
DECEMBER           Su Mo Tu We Th Fr Sa           1         2           3         4         5         6         7         8         9           10         11         12         13         14         15         16           17         18         19         20         21         22         23           24         25         26         27         28         29         30           31	JANUARY           Su Mo Tu We Th Fr Sa           1         2         3         4         5         6           7         8         9         10         11         12         13           14         15         16         17         18         19         20           21         22         23         24         25         26         27           28         29         30         31	FEBRUARY           Su Mo Tu We Th Fr Sa           1         2         3           4         5         6         7         8         9         10           11         12         13         14         15         16         17           18         19         20         21         22         23         24           25         26         27         28
Su Mo Tu We Th Fr Sa         1       2         3       4 $5$ $6$ $7$ $8$ $9$ 10       11       12       13       14       15 $16$ 17       18 $19$ $20$ $21$ $22$ $23$ 24       25       26 $27$ $28$ $29$ $30$	Su Mo Tu We Th Fr Sa         1       2       3       4       5       6         7       8       9       10       11       12       13         14       15       16       17       18       19       20         21       22       23       24       25       26       27	Su Mo Tu We Th Fr Sa (1) (2) 3 4 5 6 7 8 9 10 11 12 (13) 14 (15) (16) 17 18 19 20 21 22 23 24

## Note: Recycling is collected every Saturday in GSRB during the summer.

For questions regarding recycling collection service, please call Oceanside Rubbish, Inc. at 646-3230; or April, at the Public Works Department at 967-5728.

## TRASH AND RECYCLING COLLECTION SCHEDULE

In Kennebunkport, trash is picked up weekly. Recycling is picked up <u>every other week</u> as indicated on the calendar on the opposite page (except at Goose Rocks Beach during the summer as indicated below.)

Trash and recycling containers may be put out <u>no earlier</u> than 4 PM the day prior to scheduled collection and should be removed within 24 hours of pick up.

**Hours of trash and recycling collection:** No earlier than 6:30 AM and completed no later than 6:00 PM.

**Noncollection holidays**: Thanksgiving, Christmas, and New Year's. Alternate collection days will be advertised on the Town government Cable Channel 2 and the Town Website at <u>http://www.kennebunkportme.gov</u>.

## GOOSE ROCKS BEACH TRASH AND RECYCLING COLLECTION SCHEDULE

Trash and recycling collection occurs on Fridays in the Goose Rocks Beach area in the spring, fall and winter.

In the summer, the collection schedule changes to Saturdays as follows:

## GOOSE ROCKS BEACH SUMMER OF 2017 COLLECTION DAYS

Both recycling and trash collection occurs <u>every</u> week on Saturdays beginning June 17, 2017, through September 9, 2017

The schedule returns to Friday pick up of trash on September 15, 2017, Also, on this day, recycling pick up starts back to <u>every other week</u>. Hours of collection start at 6:30 A.M.

## SINGLE-STREAM RECYCLING

The Town of Kennebunkport uses the "single-stream" recycling process. This process means that all recycling (paper and commingled containers) can be put into one recycling bin. Oceanside then brings the combined recyclables to a facility where they are sorted on a system of conveyor belts.

Sorting the recyclables is <u>**not**</u> needed. Please continue to put all trash in trash bins, and all recycling in recycling bins.

If you have any questions, please contact April, at the Public Works at 967-5728.

## HOW TO IDENTIFY YOUR PLASTICS FOR RECYCLING

With the large variety of plastics available, the average consumer often has difficulty distinguishing between the types of plastic discards. To facilitate recycling, these items are coded by the manufacturers. A coding numeral can be found on the bottom of a plastic container. For easy identification of your plastic items, please refer to the following numbering system:

<b>Plastic Recycling Reference Chart</b> The following items will be picked up curbside:		
Coding Numbe		Description
1	Polyethylene Terephthalate (PET)	Soda bottles, generally referred to as custom PET (peanut butter type jars, dishwashing liquids, liquor bottles).
2	HighDensity Polyethylne (HOPE)	Clear (white) containers or colored containers. The clear bottles (milk and water jugs) are also known as natural HDPE. Colored bottles will primarily consist of liquid detergent bottles, motor oil bottles, cosmetic bottles.
3	Vinyl or Polyvinyl Chloride (PVC)	Crystal clear cooking oil bottles, shampoo bottles, etc.
4	Low Density Polyethylene (LDPE	Most LDPE will be in the form of plastic bags. Additionally, plastic lids and some squeeze bottles are made from LDPE.
5	Polypropylene (PP)	These bottles include syrup containers, ketchup bottles, yogurt containers, margarine tubs, and most bottle caps.
6	Polystyrene (PS)	Numerous molded products are made from PS.They include coffee cups, meat trays, plastic utensils, videocassette cases
7	A catch all numbering for materials not included above.	Most often packaging in number 7 containers will consist of glues or metal-based materials.

There are also other methods which you can use to differentiate between bottles. Most mistakes are made in segregating PET from PVC bottles; however, these types of bottles can be readily distinguished by the molding scar on their bottom. PVC has a horizontal scar (often referred to as a "smile"). When a PVC bottle is bent or creased, a white mark will show at the point of the bend. PET has a circular scar (called a "bullet hole" or "nipple").

For questions regarding recycling or trash collection service, please call Oceanside Rubbish, Inc. at 646-3230, or April at the Public Works Department, at 967-5728.

Items picked up curbside			
Items	<u>Recycle</u> these	How to <u>prepare</u>	$\underline{\text{Exclude}}_{\cdot,\cdot}$ these
	items	items	items
Glass	Brown & clear glass. Bottles and jars.	Rinse clean. Remove lids. Co-mingle in bin.	No broken jars or bottles. No drinking glasses. No light bulbs. No window glass. No ceramics or china. No green glass.
Plastics #1-7	Plastics numbered 1 through 7.	Clean containers. Flatten to save space. Co-mingle in bin.	No plastic bags, even if they are identified as #2 plastic. No motor oil or hazardous waste containers.
Metal and Tin Cans	Tin cans Aluminum cans Empty paint cans Aerosol cans Aluminum foil and plates	Empty and clean containers. Do not put in sharp lids (unless crushed in can). Co-mingle in bin.	No food waste left in cans.
Paper	Mixed paper Junk mail Pressed board (cereal boxes, etc.) Office paper	No need to bundle.	Do not use plastic bags to bundle paper together.
Newspaper and Magazines	Newspapers Catalogues Magazines Telephone books	No need to bundle.	Do not use plastic bags to bundle paper.
Corrugated Cardboard	Corrugated boxes	Flatten and cut up to size no larger than 4 ft by 4 ft.	If wet outside, wait until next recycling day.
Returnable Bottles and Cans	Any deposit	Rinse clean. Remove lids. Co-mingle in bin.	Bottles can have any deposit label. Check <b>wine</b> bottles.

## RECYCLING REFERENCE CHART Items picked up curbside

For questions regarding recycling collection service, please call Oceanside Rubbish, Inc. at 646-3230.

#### **TOWN OFFICERS FOR 2016**

#### SELECTMEN, ASSESSORS & OVERSEERS OF THE POOR

Stuart E. Barwise, Chair Patrick A. Briggs, Vice-Chair Allen A. Daggett Edward W. Hutchins II Sheila Matthews-Bull

TOWN MANAGER Laurie Smith

**POLICE CHIEF** Craig Sanford

FIRE CHIEF Allan K. Moir

ASSISTANT FIRE CHIEF Paul David Chisholm

#### DISTRICT FIRE CHIEFS

Scott Lantagne, District 1 James E. Burrows, District 2 Noel Graydon, District 3

FOREST FIRE WARDEN (APPOINTED BY STATE) Ricky Brown

**EMERGENCY MANAGEMENT** Craig Sanford, Director Dick Stedman, Deputy Director

**PUBLIC SAFETY COMMITTEE** Craig Sanford, Police Chief Allan K. Moir, Fire Chief/ Wastewater Dept. Superintendent Craig Sanford, EMA Director Joseph Carroll, KEMS Chief of Operations Michael Claus, Public Works Director Patrick A. Briggs, Selectmen's Rep.

PUBLIC ACCESS OFFICER Tracey O'Roak

TOWN CLERK Tracey O'Roak

**REGISTRAR OF VOTERS** Tracey O'Roak

**TREASURER** Jennifer L. Lord

#### TAX ASSESSORS

Donna Moore Hays, CMA, Assessors' Agent Becky Nolette, CMA, Assessor's Assistant

TAX & EXCISE TAX COLLECTOR Laurie Smith

PLANNING & DEVELOPMENT DIRECTOR Werner D.Gilliam

**CODE ENFORCEMENT OFFICER** 

Werner D. Gilliam Wayne Mathews, Assistant CEO Greg Reid, Assistant CEO

**ROAD COMMISSIONER** Michael Claus

**PUBLIC WORKS DIRECTOR** Michael Claus

**TOWN MECHANIC** Bob Pappas

WASTEWATER DEPT. SUPERINTENDENT Allan K. Moir

**RECREATION DIRECTOR** Carol G. Cook

**HEALTH OFFICER** Judith Barrett, R.N., B.S. Alison Kenneway R.N., B.S.N.

**GENERAL ASSISTANT DIRECTOR** Judith Barrett, R.N., B.S. Alison Kenneway R.N., B.S.N.

NURSING STAFF Judith Barrett, R.N., B.S. Alison Kenneway R.N., B.S.N.

HARBORMASTER, KENNEBUNK RIVER Ray Billings

HARBORMASTER, CAPE PORPOISE HARBOR Lee F. McCurdy

**PIER MANAGER, CAPE PORPOISE** Lee F. McCurdy

SHELLFISH CONSERVATION WARDEN Everett Leach

## STREET NAMING & NUMBERING DELEGATE

James E. Burrows

#### DOMESTIC ANIMAL CONTROL OFFICER David Conway

#### BOARD OF ASSESSMENT REVIEW

Wayne Fessenden, Chair Gordon C. Ayer Jean Conaty Karen Schlegel Dudley Tyson Mark Messer April Dufoe

#### **BUDGET BOARD**

Leo Martin, Chair Grace Adams Theodore S. Baker Barbara Barwise Dan Beard David Betses Adam Burnett Douglas Dicey David James Kathryn Leffler Dawn J. Morse Michelle Powell

#### PLANNING BOARD

David R. Kling, Chair Thomas Boak Peter Fellenz E. Russell Grady, Jr. D. Scott Mahoney Raymond Hilwig Nina L. Pearlmutter

#### ZONING BOARD OF APPEALS

Paul W. Cadigan, Chair Gordon C. Ayer Jean Conaty April Dufoe Wayne Fessenden James Fitzgerald, Jr. Karen Schlegel

#### ADMINISTRATIVE CODE COMMITTEE

Wayne T. Adams, Chair H. Stedman Seavey Richard Smith D. Michael Weston April Dufoe

#### BEACH ADVISORY COMMITTEE

Richard Driver, Chair William Nixon, Vice-Chair Kate Bauer Burk, Secretary Sheila Matthews-Bull, Selectman Joanne K. Gustin John Gorny Robert Sherman D. Michael Weston

#### CAPE PORPOISE PIER ADVISORY COMMITTEE

Peter Eaton, Chair Peter Garsoe Arnold Nickerson IV Benjamin Nunam Robert O'Reilly, Secretary Zandy Talmadge Eric Wildes

#### **CEMETERY COMMITTEE**

Ruth Fernandez, Chair Lynda C. Bryan Greg Pargellis Ann Sanders, Treasurer Rita Schlegel, Secretary

#### **CONSERVATION COMMISSION**

Sarah Lachance, Chair Deborah Bauman Alice Finnegan Carol Laboissonniere

#### GOVERNMENT WHARF COMMITTEE

Chris Welch, Chair Jeff Davis Ronald Francoeur Thomas Mansfield

#### **GROWTH PLANNING COMMITTEE**

Daniel Saunders, Chair Barbara Barwise, Secretary Adam Burnett James W. Fitzgerald, Jr. Paul Hogan James Aaron McMann

#### KENNEBUNK RIVER COMMITTEE Kennebunkport Members

Susan Inoue Mark S. Sutton Richard Woodman Rick Roberts, Chair (Kennebunk)

#### LIGHTING COMMITTEE

George Acker Robert Fairbanks Jule Gerrish James Stockman

#### PARSONS WAY COMMITTEE

Louise Spang, Chair Gordon C. Ayer Barbara Barwise

#### **ROAD BOOK COMMITTEE**

James E. Burrows Richard Stedman

#### SEWER ADVISORY COMMITTEE

Bob Convery Stephen Couture Richard Johnson Joseph Martin Mead

#### SHADE TREE COMMITTEE

Suzanne Stohlman, Chair Sarah C. Adams Stephen Doe Kimberly Gurski Nina Pearlmutter Patrick Briggs, Tree Warden

## SHELLFISH CONSERVATION COMMITTEE

Everett Leacn, Shellfish Warden David Conway J. Steven Kingston Eric Wildes Charles F. Zeiner

#### SIDEWALK COMMITTEE

Tony Viehmann, Chair Kristen Garvin Craig Sanford, Chief of Police Michael Claus, Public Works Director

TRUSTEE, KENNEBUNK, KENNEBUNKPORT & WELLS WATER DISTRICT James E. Burrows

#### **DIRECTORS OF RSU #21**

Maureen King Maeghan Lovejoy Peter Fellenz

**REPRESENTATIVE TO S.M.R.P.C.** Stuart E. Barwise

## TOWN ONLINE SERVICES

Pay online with a credit card or electronic check:

Parking tickets Personal property tax Real estate tax Sewer bills.

There is a convenience fee for all online services.

#### **Convenience Fees**

Electronic Checks	\$2.95
Real Estate and Property Tax	2.95%, minimum \$2.00
Parking Tickets and Sewer Bills:	

Payment Amount	Fee
\$0.00 to \$50.00	\$2.00
\$50.01 to \$100.00	\$3.00
\$100.01 to \$200.00	\$6.00
\$200.01 to \$300.00	\$9.00
\$300.01 to \$400.00 \$	12.00
\$400.01 and aboveAdd \$3.00 to list	ted total for each \$100 payment
range or portion thereof.	

Vehicle **re-registrations** can be processed with *e-checks only* through Rapid Renewal program. Convenience fees dependent upon vehicle type.

For online services, visit the Town Website at **www.kennebunkportme.gov** and select the top, online "E-**Payments**" tab.

## TOWN BOARDS/COMMITTEE MEETING BROADCASTS AVAILABLE ONLINE

The Town offers as a public service, online availability to all town board and committee meetings that are broadcast on local cable channel 2. These meetings may be accessed via the internet at <u>http://www.townhallstreams.com/locations/kennebunkport-maine</u>, or visit the Town's Website at <u>http://www.kennebunkportme.gov</u> and click on the "Meeting Videos" button for on-line meetings.

All meetings broadcast on cable channel 2 such as the Board of Selectmen, Planning Board, Growth Planning Committee, and RSU #21 are streamed "live" on the internet at the above address and available for viewing at any time for one year after the initial broadcast.

The web access is hosted by Town Hall Streaming, a Maine company based in York.

This service allows residents to view meetings at individual's convenience. It benefits households that do not have cable service and also property owners who do not live year-round in Kennebunkport.

In addition to board and committee meetings, the Kennebunkport Town Hall Stream's site will make available other local broadcasts of interest.

## THE TOWN OF KENNEBUNKPORT IS ON FACEBOOK!



The Town is hoping to communicate more directly with citizens and visitors on Facebook.



Please like us at https://www.facebook.com/townofkennebunkport.

## TOWN HOLIDAYS OBSERVED (Town Offices Closed)

New Year's Day Martin Luther King, Jr. Day Presidents' Day Patriots' Day Memorial Day Independence Day Labor Day Columbus Day Veterans Day Thanksgiving Day Thanksgiving Friday Christmas

## NOTES

## SCHEDULE OF TOWN BUSINESS HOURS

<b>Town Office</b> 6 Elm Street	Monday - Friday	8:00 a.m 4:30 p.m.
<b>General Assistance</b> 101 Main Street	by appointment only	
<b>Highway Department</b> 105 Beachwood Ave.	Monday - Friday	7:00 a.m 3:30 p.m.
<b>Public Health Department</b> 101 Main Street Nurses' Office	Monday - Friday	8:30 a.m 9:30 a.m 1:00 p.m 2:00 p.m.
Sewer Department 25R School Street	Monday - Friday	7:00 a.m 3:30 p.m.

## **REGULARLY SCHEDULED MEETINGS**

<u>Meetings</u>	Day	<u>Time</u>
Beach Advisory Committee	Varies	6:30 p.m.
Cape Porpoise Pier Advisory Comm.	Last Wednesday	7:00 p.m.
Conservation Commission	2nd Monday	7:00 p.m.
Growth Planning Committee	$1^{ m st}$ and $3^{ m rd}$ Tuesday as needed	7:00 p.m.
Kennebunk River Committee	3 <sup>rd</sup> Tuesday	7:00 p.m.
Planning Board	$1^{ m st}~~{ m and}~3^{ m rd}$ Wednesday as needed	7:00 p.m.
Board of Selectmen	$2^{ m nd}$ and $4^{ m th}$ Thursday	7:00 p.m.
Sewer Advisory Committee	Varies	
Zoning Board of Appeals	$2^{ m nd}$ and $4^{ m th}$ Monday	7:00 p.m.
	as needed	

## MEETINGS TELEVISED

Meetings of the Board of Selectmen are televised "live" on Cable Channel 2, at 7 p.m. on the second and fourth Thursdays of the month. Also, broadcast are the Beach Advisory Committee, Growth Planning Committee, Planning Board, and Zoning Board of Appeals meetings. Please check Channel 2 for an up-to-date list of broadcast and rebroadcast scheduled times.

Meeting agendas, minutes, and Board members' addresses are available on the Town's website: <u>http://www.kennebunkportme.gov</u>

### **TELEPHONE DIRECTORY OF MUNICIPAL SERVICES**

Emergency (Ambulance, Fire, Police)	9-1-1
Fire Department	967 - 2114
General Assistance	967-4401
Highway Department	967-5728
Pier (Cape Porpoise)	967-5040
Poison Control Center (Maine Medical Center, Portland)	1 - 800 - 222 - 1222
Police/Communications (Non-emergency)	967 - 2700
Police/Communications (Non-emergency)	967-2454
Public Health Office	967-4401
Recreation Department	967 - 4304
Sewer Department	967-2245
Trash Collection (Oceanside Rubbish, Inc.)	646-3230

## TOWN OFFICE TELEPHONE DIRECTORY

Phone: 967-4243 Fax: 967-8470

Departments	Direct Line	967-4243 +
		Extension
Assessing	967-1603	103
Code Enforcement	967-1602	102
Code Enforcement	967-1605	105
Planning Administrative Assistant		
Finance	967-1608	108
	967-1609	109
Planning/Code Director	967-1604	104
Tax Collector	967-1601	101
Tax Collector (Marriage Licenses)	967-1611	111
Town Clerk	967-1610	110
Town Manager	967-1606	106
Town Manager's Assistant	967-1607	107

## TOWN WEBSITE AND MAILING ADDRESS

http://www.kennebunkportme.gov

Town of Kennebunkport P.O. Box 566 Kennebunkport, ME 04046